COMMONWEALTH OF KENTUCKY FRANKLIN CIRCUIT COURT DIVISION II CASE NO. 22-CI-00047 Electronically filed

DERRICK GRAHAM, JILL ROBINSON, MARY LYNN COLLINS, KATIMA SMITH-WILLIS, JOSEPH SMITH, and THE KENTUCKY DEMOCRATIC PARTY

05/16/2022

Plaintiffs

v.

Filed

MICHAEL ADAMS, in his official capacity as Secretary of State of the Commonwealth of Kentucky, and KENTUCKY STATE BOARD OF ELECTIONS

Defendants

and

COMMONWEALTH OF KENTUCKY

Intervening Defendant.

THE COMMONWEALTH OF KENTUCKY'S POST-TRIAL BRIEF

State and Congressional reapportionment challenges are nothing new in Kentucky, and our Commonwealth has clear and simple rules to address these perennial challenges. Instead of adhering to those rules, Plaintiffs would have this Court change them. This case does not warrant a departure from the straightforward, manageable rules our Supreme Court has announced and adhered to time and again.

BACKGROUND

Plaintiffs' claims in this case are premised on two faulty legal theories: (1) a purported constitutional prohibition against "extreme partisan gerrymandering," and (2) never-before-announced Section 33 constraints on the General Assembly's discretion to enact new state district maps apart from what the Kentucky Supreme Court has already enumerated in its dual mandate test. Compl. ¶¶ 1, 5. Because these claims are not based on established Kentucky law, on February 4, 2022, the Commonwealth and the Secretary of State filed a Joint Motion to Dismiss. To create a record for eventual Kentucky high court review, VR 4-6-2022 at 10:38:25-45 ("[T]he simple fact is I want to make a record for the Supreme Court."), the Court denied the motion and the parties proceeded to trial. After a three-day bench trial, the record is clear. Far from plans based on "extreme partisan gerrymandering", HB 2 (the state House map) and SB 3 (the Congressional map) are fully consistent with the controlling authority and the Kentucky Constitution.

ARGUMENT

Bedrock justiciability principles provide an easy resolution to this case. First, Plaintiffs lack the requisite constitutional standing to maintain their claims. Second, all of Plaintiffs' claims present nonjusticiable political questions which this Court has no constitutional authority to adjudicate. But even if the Court addresses the merits of this action, Plaintiffs have not proven their case. The Commonwealth is entitled to judgment in its favor on all of Plaintiffs' claims and the Commonwealth's cross-claim and counter-claim.

T. Plaintiffs have failed to prove that they have constitutional standing to assert their claims.

05/16/2022

The Kentucky Supreme Court has "formally adopt[ed] the federal Lujan test" to determine if a plaintiff possesses constitutional standing to bring suit in Kentucky.¹ Overstreet v. Mayberry, 603 S.W.3d 244, 260 (Ky. 2020) (citing Commonwealth Cabinet for Health and Family Servs., Dep't for Medicaid Servs. v. Sexton by and through Appalachian Reg'l Healthcare, Inc., 566 S.W.3d 185, 196–99 (Ky. 2018)). "[C]onstitutional standing . . . is defined by three requirements: (1) injury, (2) causation, and (3) redressability." Overstreet, 603 S.W.3d at 252. On review of the complete trial record, Plaintiffs undeniably lack the requisite constitutional standing to bring this action. Gill v. Whitford, 138 S. Ct. 1916, 1931 (2018) ("The facts necessary to establish standing . . . must not only be alleged at the pleading stage, but also proved at trial.").

No Plaintiff in this case has proven the requisite constitutional Α. standing to challenge HB 2.

At trial, only two of the individual Plaintiffs and a representative from the Kentucky Democratic Party, individually and as an association, offered testimony. Their collective testimony makes clear that all of the Plaintiffs have failed to prove the requisite constitutional standing to challenge HB 2.

¹ Kentucky's formal adoption of the *Lujan* test makes U.S. Supreme Court cases about constitutional standing, at the very least, extremely persuasive. See, e.g., Ward v. Westerfield, 2022 WL 1284024, 2020-SC-0520-I, at *3 (Ky. Apr. 28, 2022) (not final) (looking to "persuasive" federal authority for guidance in dismissing a lawsuit, after partial judgment, for lack of constitutional standing).

requisite 1. individual Plaintiff has proven \mathbf{the} constitutional standing to challenge HB 2.

Plaintiffs Mary Lynn Collins, Katima Smith-Willis, and Joseph Smith provided no testimony and therefore have not proven that they have the requisite constitutional standing to challenge HB 2. Gill, 138 S. Ct. at 1931; see also DaimlerChrysler Corp. v. Cuno, 547 U.S. 332, 352 (2006) ("[A] plaintiff must demonstrate standing for each claim he seeks to press . . . [and] separately for each form of relief sought." (cleaned up)). The same goes for Plaintiff Jill Robinson who explicitly disclaimed any challenge to HB 2. VR 4-6-22 at 4:51:25-38 ("I'm not concerned about those house systems. . . . I'm here to address the congressional.").

The only individual Plaintiff that provided testimony relevant to HB 2 was Representative Derrick Graham. But he never testified to any injuries that he personally would suffer because of HB 2. See VR 4-6-22 at 4:24:10-28:18 (alleging that HB 2 generally affects "democracy[,] . . . running for office, . . . recruitment, . . . funds that you need in order for a candidate to run[,] . . . [and] policy"). This matters because "an injury" for purposes of constitutional standing "must be 'concrete[and] particularized[.]" Overstreet, 603 S.W.3d at 252 (citation omitted). "For an injury to be 'particularized,' it must affect the plaintiff in a personal and individual way, meaning the plaintiff 'personally has suffered some actual or threatened injury.' For an injury to be concrete, it must 'actually exist." *Id.* (citations and quotation marks omitted). But Graham did not testify to any such injuries. Graham never identified how HB 2 affects him in any personal way. See Ward, 2022 WL 1284024, at *2 ("[W]hen the asserted harm is a 'generalized grievance' shared in substantially equal

05/16/2022

05/16/2022

measure by all or a large class of citizens, that harm alone normally does not warrant exercise of jurisdiction." (cleaned up)); see also Lujan v. Defenders of Wildlife, 504 U.S. 555, 573-74 (1992) ("We have consistently held that a plaintiff raising only a generally available grievance about government . . . does not" possess constitutional standing.).

Moreover, none of the individual Plaintiffs reside in a state house district that they have identified as presenting a specific constitutional violation. Plaintiffs' Complaint identified all individual Plaintiffs as residing within what is now District 57. Compl. ¶¶ 20–24. But Plaintiffs have never identified District 57 as a district affected by the General Assembly's purported Section 33 violations or purported consideration of partisan interests in apportionment. See VR 4-5-2022 at 3:39:20-40:46; Compl. ¶¶ 14 n.1, 49. "A plaintiff who complains of gerrymandering, but who does not live in a gerrymandered district, 'assert[s] only a generalized grievance against government conduct of which he or she does not approve." Gill, 138 S. Ct. at 1930 (citation omitted). Without living within a complained-of district, the individual plaintiffs are left to argue "that their legal injury is not limited to the injury that they have suffered as individual voters, but extends also to the statewide harm to their interest 'in their collective representation in the legislature,' and in influencing the legislature's overall 'composition and policymaking." Id. at 1931. Such generalized grievances are insufficient to establish constitutional standing. Id.; see also Ward, 2022 WL 1284024, at *2.

05/16/2022

Filed

Each individual plaintiff resides in District 57, but the proof at trial provides no evidence of any constitutional violation arising from that district. No individual Plaintiff in this case has provided evidence of how HB 2 injures him or her in a particularized and concrete way, so no individual Plaintiff possesses constitutional standing to challenge HB 2.

2. The KDP does not possess individual or associational standing to challenge HB 2.

The KDP has not proven that it possesses the requisite individual or associational standing to maintain its challenge against HB 2.

a. The KDP does not possess the requisite individual constitutional standing to challenge HB 2.

The KDP's assertion of having suffered direct injury as a party fails because it has not proven that HB 2 is the source of its alleged injury. See Sexton, 566 S.W.3d at 196 ("The injury must be 'fairly' traceable to the challenged action[.]" (cleaned up)); see also Lujan, 504 U.S. at 562 ("[W]hen the plaintiff is not himself the object of the government action or inaction he challenges, standing is not precluded, but it is ordinarily 'substantially more difficult' to establish." (citations omitted)). Nor has the KDP shown that any of the relief it seeks in this case will actually redress its alleged injury. See Sexton, 566 S.W.3d at 196 ("[R]elief from the injury must be 'likely' to follow from a favorable decision." (cleaned up)).

KDP alleges that HB 2 injures it because it will lack a cohesive network of elected representatives outside of certain, specific regions: Without a "candidate[] or ... elected leader[] in a particular region[,] ... [y]ou have no one to carry your message

05/16/2022

and carry your banner." VR 4-5-2022 at 4:07:04-07:23. KDP speculates that the source of this claimed injury is HB 2's purported effects on Democratic candidate recruitment, incumbents, fundraising, volunteerism, and competitiveness that only potentially make it more difficult for the KDP to spread its message. See VR 4-5-2022 at 4:00:05-13:58. But KDP fails to connect the dots between these allegations and HB 2.

When KDP asserts that HB 2 allegedly affects Democratic candidate recruitment, incumbents, fundraising, volunteerism, and competitiveness in future elections, it fails to appreciate that all of these acts depend on the decisions and actions of third parties. The fact that in each case the decision (for instance, of a candidate or incumbent to run for office or to retire from office, or of an individual to donate to the KDP or not, or to volunteer for the KDP or not) rests entirely with a third party breaks the causal chain for constitutional standing purposes. See, e.g., Golden v. Zwickler, 394 U.S. 103, 109 (1969) (finding a lack of constitutional standing where harm to plaintiff depended on a former Congressman (then serving a 14-year term as a judge) running again for Congress). The free will of third parties in this case also prevents the KDP from satisfying the redressability prong. See Warth v. Seldin, 422 U.S. 490, 505–07 (1975) (finding that plaintiffs lacked constitutional standing to challenge local zoning ordinances that allegedly prevented them from obtaining housing because the record was devoid of the plaintiffs' ability to redress their claimed injury, i.e., to obtain housing even if the ordinances did not apply).

05/16/2022

Not only that, but the proof in this case demonstrates that the KDP failed to be competitive in races long before HB 2. The KDP's downturn is due to its own failed electoral efforts and strategy—factors that have *nothing* to do with map-drawing. VR 4-5-2022 at 4:47:55-58:16 (discussing candidate quality, the impact on the party holding the White House in off-year elections, and the downward trajectory of the KDP since 2016). If the KDP fields fewer candidates, raises less money, or has fewer volunteers in future election cycles, it is impossible to say that this would be due to HB 2 rather than the KDP's downbound trajectory.

The record in this case is devoid of proof that KDP's alleged injury—its dramatic, self-inflicted decline in Kentucky politics—is caused by HB 2. Nor is there any evidence that it is an injury that is redressable by striking down an otherwise constitutional law.

b. The KDP does not possess the requisite associational standing to challenge HB 2.

"[A]n association has standing to bring suit on behalf of its members when: (a) its members would otherwise have standing to sue in their own right; (b) the interests it seeks to protect are germane to the organization's purpose; and (c) neither the claim asserted nor the relief requested requires the participation of individual members in the lawsuit." Bluegrass Pipeline Co., LLC v. Kentuckians United to Restrain Eminent Domain, Inc., 478 S.W.3d 386, 391 (Ky. App. 2015). KDP identified its membership once, in its Complaint, where it characterized its members as "an association of Democratic voters and politicians seeking to help Democrats win elections in Kentucky[.]" Compl. ¶ 25. But the problem with seeking to represent Democratic

05/16/2022

voters and politicians in this lawsuit is that the KDP has not proven the standing of such individuals to maintain this lawsuit. See Com. ex rel. Brown v. Interactive Media Entm't & Gaming Ass'n, Inc., 306 S.W.3d 32, 40 (Ky. 2010) ("By the summary judgment stage . . . more particulars regarding the association's membership must be introduced or referenced. . . . [B]efore a favorable judgment can be attained, the association's general allegations of injury must clarify into 'concrete' proof that 'one or more of its members' has been injured. 'By refus[ing] to come forward with any such showing,' any claim to association standing, and the potential for success on the merits is forfeited." (citations omitted)).

KDP has failed to establish that any of its individual members would have standing in their own right. The standing of a voter to challenge the configuration of a district within which he or she lives is not automatic. See Ward, 2022 WL 1284024, at *3 ("Even accepting that Appellants are voters and citizens, Appellants do not allege a concrete and particularized injury. . . . Appellants [have not] argued that they are personally impacted by the substantive provisions in [the challenged law]."); see also Gill, 138 S. Ct. at 1930 ("[T]he holdings in Baker and Reynolds were expressly premised on the understanding that the injuries giving rise to those claims were 'individual and personal in nature' because the claims were brought by voters who alleged 'facts showing disadvantage to themselves as individuals[.]" (citations omitted)). The KDP cannot purport to represent the interests of Democratic voters in Kentucky without specifically identifying at least one voter with a concrete and particularized injury resulting from HB 2. Interactive Media, 306 S.W.3d at 40. The

05/16/2022

KDP has only specifically identified its co-Plaintiffs, but as detailed above, they all lack standing in their own right. Although Robinson lives in District 57, she expressly disclaimed any challenge to HB 2. VR 4-6-22 at 4:51:25-38. And Graham, as explained, never identified a concrete and particularized injury resulting from District 57, the district where he lives, nor have Plaintiffs ever specifically identified District 57 as an allegedly problematic district.

Nor can the KDP purport to represent the interests of Democratic politicians. The record in this case is clear that Democratic politicians and the KDP at least sometimes have divergent interests. VR 4-5-2022 at 4:34:55-39:55, 5:31:10-34:07 (testimony about the disconnect between the KDP and Democratic members of the General Assembly on apportioning representation under Ky. Const. § 33); VR 4-5-2022 at 4:44:40-45:50 (testimony about the disconnect between the KDP and Democratic members of the General Assembly on recruitment tactics); see Harris v. McRae, 448 U.S. 297, 321 (1980) (recognizing that an association with members having distinct or divergent views may be unable to establish associational standing).

The KDP also complains that HB 2 has had a negative impact on candidate recruitment. But HB 2 did not stop at least three of KDP's recruits from re-filing to run for office in a different district. Candidate Filings with the Office of Secretary of https://web.sos.ky.gov/CandidateFilings/default.aspx?id=12 State, availableat(showing John Pennington now running in the 24th District, Martina Jackson now running in the 91st District, and Derek Penwell now running in the 31st District); VR 4-5-2022 at 4:01:01–02:21 (never identifying why Suzanne Kugler decided not to

05/16/2022

run in a different district, like the three other candidates identified above); VR 4-5-2022 at 4:04:55–05:25 (attributing the decision of Mary Lou Marzian to not run for office as stemming from her decision to step down after many years of service to the Commonwealth, and attributing the decision of Representative Cantrell to not run for reelection as stemming from her desire not to run against a fellow incumbent and from her potential Kentucky Court of Appeals ambitions).

For the KDP to have carried its burden to prove associational standing based on its purported "association of Democratic voters and politicians seeking to help Democrats win elections in Kentucky[,]" Compl. ¶ 25, it needed to identify a particular member with a concrete and particularized injury caused by HB 2 that could be redressed by this Court. It failed to do so. KDP suggested that its purported members, at best, share in nonjusticiable generalized grievances. If the KDP is struggling to recruit, raise money, or win elections, it need look no further than its own decline, occurring well before the passage of HB 2, and the free-willed decisions of third parties. For these reasons, the KDP lacks associational standing to challenge $HB \ 2.2$

² Representative Graham made clear that, to the extent his testimony related to any associational interests, those interests would be that of the "Democratic Caucus in the state legislature," not the KDP. VR 4-6-2022 at 4:22:50-23:35. Graham was also unable to identify any specific member of the KDP harmed by HB 2. VR 4-6-2022 at 4:27:25-28:19, 4:34:28-35:20 (claiming that HB 2 affected candidate recruitment but failing to specify a single candidate affected).

05/16/2022

В. No plaintiff in this case has proven the requisite constitutional standing to challenge SB 3.

The standing inquiry for Plaintiffs' claims against SB 3 is even easier. Plaintiffs Collins, Smith-Willis, and Smith, and KDP's representative, provided no testimony whatsoever as to the impact of SB 3 on them or, in the case of KDP, the people that KDP purports to represent. See Gill, 138 S. Ct. at 1931; Daimler Chrysler Corp., 547 U.S. at 352. Only Plaintiffs Graham and Robinson testified about SB 3. But Graham and Robinson provided no testimony about how SB 3 affects them personally. See Overstreet, 603 S.W.3d at 252; Ward, 2022 WL 1284024, at *2-3.

As it relates to SB 3, Graham testified only to the "social, political, and economic differences" between Franklin County and other counties in the First Congressional District and how it may be "difficult" for a congressman or woman to represent the interests of Franklin County in that district. VR 4-6-2022 at 4:28:20-32:44. This is insufficient. See Overstreet, 603 S.W.3d at 252 ("[T]he alleged injury [must] not [be] too speculative [T]hreatened injury must be certainly impending[,] . . . and allegations of possible future injury are not sufficient." (cleaned up)). Graham does not purport to represent the interests of Franklin County as a whole in this lawsuit, and he never identified how he, personally, is or would be affected by SB 3 in any concrete or particularized way. Neither did Robinson. See VR 4-6-2022 at 4:40:20-4:52:25. Just like Graham, Robinson speculated about the potential difficulty a member of Congress may have representing Franklin County in the First Congressional District, but, just like Graham, she never articulated how that difficulty would affect her personally. See Gill, 138 S. Ct. at 1931 ("[A] citizen's

05/16/2022

Filed

abstract interest in policies adopted by the legislature on the facts here is a nonjusticiable 'general interest common to all members of the public." (citation omitted)). As explained, simply living within a particular district is not enough; the plaintiff must assert some kind of concrete injury arising from the configuration of that particular district. See Ward, 2022 WL 1284024, at *2-3; see also Gill, 138 S. Ct. at 1930.

No plaintiff in this case has identified a concrete and particularized harm arising from SB 3. Dismissal of the Plaintiffs' SB 3 claims is necessary.³

II. Plaintiffs' claims are nonjusticiable political questions over which this Court has no jurisdiction.

The political question doctrine "holds that the judicial branch should not interfere in the exercise by another department of a discretion that is committed by a textually demonstrable provision of the Constitution to the other department' or seek to resolve an issue for which it lacks judicially discoverable and manageable standards" because such a question is a "non-justiciable" one over which a Kentucky court has no constitutional authority to assert jurisdiction. Bevin v. Commonwealth ex rel. Beshear, 563 S.W.3d 74, 81–82 (Ky. 2018) (citations omitted)). All of Plaintiffs' claims are barred by the political question doctrine because (1) the Kentucky Constitution, and the Kentucky Supreme Court's interpretation of it, textually commit state and Congressional apportionment to the sound discretion of the General

³ Again, Graham made clear that, to the extent his testimony related to any associational interests, those interests would be that of the "Democratic Caucus in the state legislature," not the KDP. VR 4-6-2022 at 4:22:50-23:35. Graham was unable to identify any specific member of the KDP harmed by SB 3.

05/16/2022

Assembly (apart from adherence to Section 33's dual mandate concerning state apportionment) and (2) there are no judicially discoverable and manageable standards within the provisions of the Kentucky Constitution that Plaintiffs rely on by which to adjudicate Plaintiffs' claims.

Α. Apportionment is textually committed to the discretion of the General Assembly.

Section 33 of the Kentucky Constitution, as authoritatively interpreted by the Kentucky Supreme Court, explicitly outlines the constraints on state apportionment. Basic principles of constitutional interpretation and adherence to precedent confirm that no other provision constrains state apportionment. These same principles confirm that the Kentucky Constitution contains no constraints on Congressional apportionment.

> 1. Regarding both HB 2 and SB 3, Kentucky courts reject novel readings of the Kentucky Constitution that upend longstanding practices.

It is telling that Plaintiffs seek to apply a novel interpretation of the Kentucky Bill of Rights by alleging that some of its provisions prohibit the consideration of partisan interests in apportionment. Kentucky's highest court usually rejects novel interpretations of a provision in the Kentucky Constitution, especially when the interpretation seeks to undo a longstanding practice. See Grantz v. Grauman, 302 S.W.2d 364, 367 (Ky. 1957) ("This construction is in accord with the actual, practical construction that has been given [to a certain section of the Kentucky Constitution] by the people for the last 65 years . . . [and] is entitled to controlling weight."); Gayle

48A67362-5797-4699-AB11-E136BF2C53FF: 000015 of 000530

v. Owen Cnty. Court, 83 Ky. 61, 69 (Ky. 1885) ("[T]his right or power in the Legislature has been too long conceded to be now regarded as an open question.").

2. Regarding HB 2, Section 33 is the only source of constraints on state apportionment.

Section 33 of the Kentucky Constitution is the only provision that places constraints on the General Assembly's discretion to apportion state house districts. Sound constitutional interpretation counsels that the Framers of the Kentucky Constitution did not hide constraints on state apportionment in other provisions. See Holbrook v. Knopf, 847 S.W.2d 52, 55–56 (Ky. 1992) (ignoring the challengers' reliance on Section 1 of the Kentucky Constitution after finding that Section 10 more specifically spoke to the relevant issue before rejecting that challenge); Francis C. Amendola, et. al., 16 C.J.S. Constitutional Law § 101 (Nov. 2021 update) ("[T]o the extent that two constitutional provisions overlap or conflict, specific provisions control over general provisions." (emphasis added)). It would be poor constitutional analysis to interpret general provisions in the Kentucky Bill of Rights as imposing constraints beyond those enumerated by Section 33.

3. Regarding HB 2, the Framers' structural decision to place state apportionment in the hands of the General Assembly matters.

Section 33 explicitly and textually assigns state apportionment to the General Assembly. Ky. Const. 33 ("[T]he General Assembly shall . . . redistrict the State[.]"). Prohibiting a political body from considering partisan interests in apportionment would fail to respect this structural decision of the Framers. *Jensen v. Ky. State Bd. of Elections*, 959 S.W.2d 771, 776 (Ky. 1997) (rejecting partisan gerrymandering claim

05/16/2022

after noting that "[a]pportionment is primarily a political and legislative process"); see also Rucho v. Common Cause, 139 S. Ct. 2484, 2497 (2019) ("To hold that legislators cannot take partisan interests into account when drawing district lines would essentially countermand the Framers' decision to entrust districting to political entities."); Johnson v. Wis. Elections Comm'n, 967 N.W.2d 469, 485 (Wis. 2021) (The Wisconsin Constitution "unequivocally assigns the task of redistricting to the legislature, leaving no basis for claiming that partisanship in redistricting raises constitutional concerns."); Pearson v. Koster, 359 S.W.3d 35, 39 (Mo. 2012) ("[R]edistricting is predominately a political question. Decisions must be made regarding a number of sensitive considerations to configure the various House districts. . . . These decisions are political in nature and best left to political leaders, not judges."); cf. Mann v. Cornett, 445 S.W.2d 853, 858 (Ky. 1969) ("The Kentucky Constitution makes no reference to any political party."); Stiglitz v. Schardien, 40 S.W.2d 315, 321 (Ky. 1931) ("The Constitution is not concerned with election returns, but contemplates equal representation based upon population and territory."), superseded by statute on other grounds as recognized by Fischer v. State Bd. of Elections, 847 S.W.2d 718, 721 (Ky. 1993) (Fischer I).

> 4. Regarding HB 2, the Kentucky Supreme Court's consistent interpretation of Section 33's textual assignment of state apportionment to the General Assembly forecloses Plaintiffs' Section 33 claim.

Plaintiffs' proposed interpretation of Section 33 is wholly inconsistent with the Kentucky Supreme Court's well-established interpretation of that provision. More 05/16/2022

Filed

importantly, the Kentucky Supreme Court has already rejected the exact same interpretation proposed by Plaintiffs.

The controlling authority construing Section 33.

Seventy years after the drafting of Section 33, the U.S. Supreme Court announced the one-person, one-vote rule. See Evenwel v. Abbott, 578 U.S. 54, 59-60 (2016) (summarizing the history of the rule). The one-person, one-vote rule is grounded in the Equal Protection Clause of the Fourteenth Amendment of the U.S. Constitution and prohibits the creation of congressional and state electoral districts that too greatly deviate in population from each other. *Id*.

Because of the supremacy of the U.S. Constitution over all other sources of law, the one-person, one-vote rule trumps Section 33. The Kentucky Supreme Court has recognized that strict compliance with the text of Section 33 "is now untenable" without violating the one-person, one-vote rule. See Fischer v. State Bd. of Elections, 879 S.W.2d 475, 479 (Ky. 1994) (Fischer II). To "avoid eventual conflict with, and preemption by, the federal Equal Protection Clause," Legislative Research Comm'n v. Fischer, 366 S.W.3d 905, 911 (Ky. 2012) (Fischer IV), the Kentucky Supreme Court, almost 30 years ago, crafted a simple and workable test to judicially administer Section 33. See Fischer II, 879 S.W.2d at 479.

b. The dual mandate that applies today.

"The mandate of Section 33 is to make full use of the maximum constitutional population variation as set forth herein and divide the fewest possible number of counties." Fischer II, 879 S.W.2d at 479. The Kentucky Supreme Court has twice

05/16/2022

05/16/2022

reaffirmed this simple and workable dual mandate and, particularly, this specific definition of county integrity. Fischer IV, 366 S.W.3d at 911 ("Section 33 imposes a dual mandate that Kentucky's state legislative districts be substantially equal in population and preserve county integrity. A reapportionment plan satisfies these two requirements by (1) maintaining a population variation that does not exceed the ideal legislative districts by -5 percent to +5 percent and (2) dividing the fewest number of counties possible."); Jensen, 959 S.W.2d at 776 (reaffirming the dual mandate and specific definition of county integrity).

Plaintiffs' requests are not new.

Just like apportionment challengers in the past, Plaintiffs have come to this Court suggesting a purportedly better way to define county integrity and to add to the dual mandate test a prohibition against partisan gerrymandering. The problem for these Plaintiffs is that the Kentucky Supreme Court has consistently rejected changes—including the specific changes Plaintiffs propose—to its dual mandate test.

Just three years after the Kentucky Supreme Court in Fischer II established the dual mandate, the state apportionment challengers in Jensen argued that the Court should change its county integrity test within the dual mandate. Jensen, 959 S.W.2d at 773. More specifically, the challengers there argued for the exact same county integrity test that Plaintiffs ask this Court to impose. Compare Jensen Appellant Br., Exhibit to Joint Mot. Dismiss filed on Feb. 4, 2022, with Compl. ¶¶ 98– 111; see also Defs.' Joint Mot. Dismiss at 20–21, filed Feb. 4, 2022 (detailing how the Appellant Brief in *Jensen* put the issues of excessively splitting a county multiple

05/16/2022

Filed

times, attaching parts of counties to others, and joining three or more counties in a district squarely before the Kentucky Supreme Court). But the majority in Jensen refused to change its test announced just three years earlier.

In Jensen, Representative Tom Jensen, a Republican from Laurel County, sought "a mandatory injunction requiring the General Assembly to adopt House Bill 164 for purposes of reapportionment." Id. at 773. Under HB 164, Pulaski and Laurel Counties were divided among multiple districts fewer times than under the enacted map.⁵ Pulaski and Laurel Counties also comprised a district with three or more counties fewer times under HB 164 than under the enacted map.⁶ HB 164 achieved all of this while still dividing only the minimum number of counties required and creating no district with a population variation greater than plus or minus 5%. Id.

To advocate for HB 164 was to argue that Pulaski and Laurel counties had been unnecessarily divided multiple times, with their parts unnecessarily added to

https://legislature.ky.gov/Public%20Services/GIS%20contents/96HouC.pdf (placing Pulaski County in a district with three or more counties four times (Districts 24, 52, 80, 83) and placing Laurel County in such a district two times (Districts 89, 90)).

⁴ Obviously to no avail, the Appellant in Jensen even utilized State ex rel. Lockert v. Crowell, 656 S.W.2d 836 (Tenn. 1983), in the same way that Plaintiffs utilize that decision here. Compare Jensen Appellant Br. at 13–15, Exhibit to Joint Mot. Dismiss filed on Feb. 4, 2022, with Compl. ¶¶ 105–06.

⁵ Compare Jensen Br. App'x Tab 5 at 235–46, 335–52 (dividing Pulaski County over Districts 52, 53, and 83 and Laurel County over Districts 84, 85, and 86), with 1996 House Map. available https://legislature.ky.gov/Public%20Services/GIS%20contents/96HouC.pdf (dividing Pulaski and Laurel Counties among five different districts each).

⁶ Compare Jensen Br. App'x Tab 5 at 235–46, 340–42, 351–52 (placing Pulaski County in a district with three or more counties two times (Districts 52, 53) and Laurel County in such a district two times (Districts 84, 86)), with 1996 State House Map, available

05/16/2022

other counties, and that the enacted map unnecessarily created districts with three or more counties. Indeed, Justice Lambert made plain that Rep. Jensen had made that very argument. Id. at 777 (Lambert, J. dissenting) ("[B]oth Pulaski and Laurel counties . . . are otherwise carved apart and added to other counties in utter contempt for the principle of preservation of county political integrity[.]"). But the majority found no constitutional significance to the argument, even as it reaffirmed its understanding of the preservation of county integrity as the division of "the fewest possible number of counties." Id. at 776 (cleaned up) (emphasis added). Thus, what Fischer II established regarding county integrity, Jensen emphatically confirmed.

Eight years after Jensen reaffirmed Fischer II, the Kentucky Court of Appeals applied it in complete agreement with the Commonwealth's reading. Wantland v. Ky. State Bd. of Elections, 2004–CA–000508–MR, 2005 WL 1125070 (Ky. App. May 13, 2005). Wantland was yet another request by apportionment challengers unhappy with the General Assembly's judgment to have the judicial branch change the definition of county integrity in the Supreme Court's dual mandate test. At issue in Wantland was "[t]he General Assembly's 2002 reapportionment of the House of Representatives [which] assigned segments of Bullitt County to four different legislative districts." Id. at *1. Three of those four districts contained three or more counties. Id.

Making an argument indistinguishable from that offered by the Plaintiffs here, the challengers in Wantland "sought a declaration that the multiple divisions of Bullitt County violated the county-integrity provision of § 33 of the Kentucky

05/16/2022

Constitution." *Id.* The challengers "argue[d] . . . , as did the appellants in *Jensen*, that by attaching relatively small segments of their county to districts . . . dominated by other counties, the 2002 reapportionment dilutes the votes of Bullitt countians by separating them from their community of interest and by making it unlikely that they will be able to elect representatives of their choice." Id. The challengers specifically noted that "District 18... is particularly egregious. Beginning in the west, that district comprises eastern Daviess County, all of Hancock and Breckinridge Counties, and then continues to the east through a narrow strip of Hardin and southern Bullitt Counties." *Id.* This "ungainly conglomeration of counties and pieces of counties, the [challengers] insist[ed], makes a mockery of the constitution's goal of county integrity." Id.

The Court of Appeals made short work of this argument. In analyzing the challengers' claims, the Wantland Court noted that the Kentucky Supreme Court "[a]ddress[ed] the same concerns in *Jensen*." *Id.* at *2. Speaking on the county integrity requirement, the Wantland Court stated that "[t]he constitution requires only that the General Assembly divide as few counties as possible. Within that constraint, which counties to divide and how to arrange the resulting pieces are matters of legislative discretion." Id. (emphasis added). Despite its view that one of the districts in the apportionment plan at issue was "a snaking, poorly shaped, and regrettable House District that may have been better fashioned,"⁷ the Wantland

05/16/2022

Filed

The Wantland available at issue is map in at https://apps.legislature.ky.gov/record/02rs/HB1/RM.pdf.

05/16/2022

Court recognized that there was no constitutional significance to it. Rejecting the challengers' argument, the Court applied the plain rule of *Jensen* that "the Court's 'only role in this process is to ascertain whether a particular redistricting plan passes constitutional muster, not whether a better plan could be crafted." Id. (citation omitted). The Wantland Court rejected outright the challengers' definition of county integrity, concluding, "[i]n sum, in Jensen our Supreme Court upheld a reapportionment scheme that subjected several counties to multiple divisions such as Bullitt County has been subjected to by the 2002 House reapportionment," defining county integrity only as the "divi[sion of] more counties than necessary." Id. at *3.8

Seven years after Wantland, yet another change to the dual mandate was sought. Ironically, after urging the Jensen Court to reaffirm the dual mandate test for county integrity, the LRC in Fischer IV did an about-face and sought to have it scrapped. The LRC argued that the Kentucky Supreme Court's definition of county integrity "should be replaced with a good faith requirement to divide only the fewest number of counties as is politically possible." Fischer IV, 366 S.W.3d at 911. The LRC also attempted to make a similar argument to the one it argued against in Jensen. Id. at 911 n.17. But the Kentucky Supreme Court again recognized that those seeking to undo the dual mandate test of *Fischer II* and *Jensen* are simply offering a solution in search of a problem. Rejecting that offer, the Court reaffirmed the settled definition of county integrity that has been the law in Kentucky now for nearly 30 years. Id. at

⁸ The Kentucky Supreme Court declined the opportunity to change this definition of county integrity by denying discretionary review. Wantland v. Ky. State Bd. of *Elections*, 2005-SC-0386 (Ky. May 10, 2006) (order denying discretionary review).

05/16/2022

911–12, 916, 919 (repeatedly noting that a state reapportionment plan satisfies the county integrity requirement of Section 33 by dividing the "fewest number of counties").

The Kentucky Court of Justice has been faced multiple times with requests to change its definition of county integrity within its dual mandate test, including in the same way that Plaintiffs advocate for here. Each time it has refused to change that definition. Not only that, the Kentucky Supreme Court has also explicitly rejected any purported attempt by Plaintiffs to read into Section 33 any constraint on the General Assembly's consideration of partisan interests in apportionment. Jensen, 959 S.W.2d at 776 (explicitly rejecting the existence of a Section 33 prohibition against the consideration of partisan interests in apportionment); cf. Mann, 445 S.W.2d at 858; Stiglitz, 40 S.W.2d at 321.

d. The only possible resolution of Plaintiffs' Section 33 claim.

The good news is that all of this makes this Court's job easy. Plaintiffs' Section 33 claim fails because it is completely at odds with the Kentucky Supreme Court's longstanding definition of "county integrity". Under settled rules, this Court has no authority to change that definition. As well, Plaintiffs' claims are completely without merit because there is no basis in Section 33 to prohibit the General Assembly's consideration of partisan interests. See Fischer IV, 366 S.W.3d at 911 & n.17 (explicitly rejecting the invitation to change the *Jensen* county integrity test); *Jensen*, 959 S.W.2d at 773–76 (rejecting a Section 33 partisanship claim and the same change to the county integrity requirement Plaintiffs advocate for here).

05/16/2022

This Court is bound by precedent. Bell v. Cabinet for Health & Family Servs., Dep't for Cmty. Based Servs., 423 S.W.3d 742, 747 (Ky. 2014) ("[I]f the state high court has established a rule of law in its case holdings . . . , a lower court cannot depart from it."). That precedent establishes a simple, two-part mandate, neither part of which is challenged by the Plaintiffs here. Beyond the dual mandate lies the political thicket, where Kentucky courts have heretofore declined to venture. And for good reason:

[Apportionment] is essentially a legislative function. It has been so regarded and so treated, I believe, during our entire history, and very properly. It should be left with the people in General Assembly. . . . As respects the Judiciary, it is even more clear, if possible, that it should have no sort of connection with a matter of this kind, which always, whether we would have it so or not, involves considerations of a more or less political nature. The bench should have no stain of politics upon it.

1890–91 Debates at 4415. These words ring even truer in the context of apportionment, an issue that has been heavily debated since the formation of the Commonwealth. 1792 Debates at 5; 1799 Debates at 9–10, 40; 1849 Debates at 444– 620; 1890–91 Debates at 3807–39, 3962–89, 4384–4430, 4445–52, 4609–30, 5900–04. Thankfully, this Court does not have to wade into that political thicket because the Kentucky Supreme Court has provided it with a clear and simple dual mandate that is indisputably satisfied in this case.

> **5.** Regarding SB 3, the Kentucky Constitution affords the General Assembly full discretion apportioning in Congressional districts.

Soon after the enactment of the 1891 Kentucky Constitution, Kentucky's highest court in Richardson v. McChesney, 108 S.W. 322 (Ky. 1908), explicitly held

that the Kentucky Constitution's silence regarding Congressional apportionment prohibits the judiciary from having any say in the matter:

05/16/2022

Ilt is not within the power of the courts to control the legislative department in the creation of congressional districts. There is no mention of congressional districts in the Constitution of the state; nor is there in that instrument any direction to the General Assembly as to how the districts shall be laid off. In the matter of dividing the state into congressional districts the Legislature, at least so far as the power and authority of this court extends, is supreme. This court has no control over its action. It would be exceeding the power granted us to undertake to revise or annul a legislative act relating to a subject over which the Legislature has absolute control.... We have no authority to pass judgment upon its acts. . . . If, in the matter of dividing the state into congressional districts, this court should undertake to declare invalid the division made by the legislative department, it would simply result in setting up our judgment against the judgment of the members elected for the purpose of performing this duty. We would be putting up our opinion against those in whom the exclusive right to regulate this matter has been lodged, and be arrogating to ourselves wisdom, honesty, and fairness superior to those charged by law with the control of these matters. . . . But in the matter of congressional districts we find nothing in our state Constitution to guide us. There is nowhere any limitation upon the power of the Legislature, and it would be assuming authority this court does not possess if we undertook to control a coordinate department of the government in the performance of a power vested exclusively in it.

Id. at 323–24 (emphasis added). The Richardson Court understood that the Kentucky Constitution's silence regarding constraints on Congressional apportionment should be interpreted as just that—silence. Because the Kentucky Constitution contains no language constraining Congressional apportionment, the judiciary may not rewrite that document to provide for any constraints.

There is a specific reason that the Kentucky Constitution contains no constraints on Congressional apportionment. The United States Constitution specifically "assigned [Congressional apportionment] to the state legislatures,

05/16/2022

expressly checked and balanced by the Federal Congress." Rucho, 139 S. Ct. at 2496. This allocation of Congressional apportionment responsibility to the General Assembly and Congress only is referred to as the independent state legislature doctrine. See generally Michael T. Morley, The Independent State Legislature Doctrine, Federal Elections, and State Constitutions, 55 Ga. L. Rev. 1 (Fall 2020).

Article I, Section 4 of the United States Constitution, referred to as the Elections Clause, states that "[t]he Times, Places and Manner of holding Elections for Senators and Representatives, shall be prescribed in each State by the Legislature thereof; but the Congress may at any time by Law make or alter such Regulations... ... U.S. Const. Art. I, § 4, cl. 1 (emphasis added). "This text... 'leaves with the States primary responsibility for apportionment of their federal congressional . . . districts." League of United Latin Am. Citizens v. Perry, 548 U.S. 399, 414 (2006) (citations omitted). But more specifically, the independent state legislature doctrine recognizes that the above-emphasized portions of the Elections Clause place authority over Congressional apportionment in the hands of the General Assembly only, unconstrained by state courts' interpretations of state constitutions. See Moore v. Harper, 142 S. Ct. 1089, 1089–92 (2022) (Alito, J., dissenting from the denial of application for stay) (outlining the independent state legislature doctrine). Moreover, the doctrine recognizes that oversight of Congressional apportionment belongs to Congress and not state courts.

Early on in our Nation's history, and during the entire time period in which all four of Kentucky's Constitutions were enacted, the view was that state legislatures

22-CI-00047

05/16/2022

had supreme power over any matter contemplated by the Elections Clause unchecked by state courts' interpretations of state constitutions. See generally, supra, Morley. This independent state legislature doctrine was explicitly recognized by the U.S. Supreme Court in McPherson v. Blacker, 146 U.S. 1 (1892). The McPherson Court dealt with a provision in the U.S. Constitution that also specifically designates state legislatures as having supreme authority over a particular matter, i.e., the Presidential Electors Clause. The relevant portion of that provision states, "[elach State shall appoint, in such Manner as the Legislature thereof may direct, a Number of Electors[.]" U.S. Const. Art. II, § 1, cl. 2 (emphasis added). And in interpreting that language, the McPherson Court specifically found that language to "operat[e] as a limitation upon the state in respect of any attempt to circumscribe the legislative power[.]" McPherson, 146 U.S. at 25.

The independent state legislature doctrine has been recognized in Kentucky. In Com. ex rel. Dummit v. O'Connell, 181 S.W.2d 691 (Ky. 1944), Kentucky's highest court dealt with the validity of a statute passed by the General Assembly that gave soldiers fighting in World War II the opportunity to cast absente ballots. *Id.* at 692. The problem was Section 147 of the Kentucky Constitution, which had been interpreted to require in-person voting. Id. The challenger of the absentee ballot law argued that Section 147 prohibited such a law and "that the framers of the Federal Constitution intended by the language [of the Elections Clause] to vest the states, and not the legislatures thereof, with the powers enumerated, from which it would follow that in speaking for the State on the designated subjects, the Legislature may

05/16/2022

not prescribe a method of choosing Presidential Electors or members of Congress forbidden by the State Constitution." Id. After an extensive examination of U.S. Supreme Court precedent on the point (including McPherson), Kentucky's highest court rejected that position and refused to strike down the absentee law as invalid. Id. at 693–97.

In rejecting the challenger's interpretation of the aforementioned provisions, Kentucky's highest court refused to accept the challenger's proposition that the Elections Clause should be read to allow provisions in state constitutions to control the General Assembly's discretion in setting forth the substance of laws falling within the sphere of the Elections Clause. Id. at 694 ("[W]e think that the holdings of the Supreme Court . . . may properly be said to mean no more than that the legislative process must be completed in the manner prescribed by the State Constitution in order to result in a valid enactment, even though that enactment be one which the Legislature is authorized by the Federal Constitution to make."). In other words, although the General Assembly must follow the proper state constitutional procedure for enacting laws, the *substance* of laws falling within the sphere of the Elections Clause is entirely within the unlimited discretion of the General Assembly.

While the U.S. Supreme Court recently expanded the definition of "Legislature" as used in the Elections and Presidential Elections Clauses to include a state constitutional amendment, adopted by referendum, providing for an independent restricting commission, Ariz. State Legislature v. Ariz. Indep. Redistricting Comm'n, 576 U.S. 787, 793 (2015), that is irrelevant to the

Commonwealth's argument. The point is that the independent state legislature doctrine provides an explanation as to why there is no provision in the Kentucky Constitution that sets constraints on the General Assembly's Congressional apportionment. If, during the time of the enactment of the Kentucky Constitution, the prevailing view was that only a state's "Legislature," i.e., the General Assembly, has unchecked-by-state-constitution power over Congressional apportionment, then the Framers of the most recent Kentucky Constitution almost certainly would not have placed any constraints on Congressional apportionment in that Constitution for the Kentucky Court of Justice to apply.

And as is plain from the text, they did not. Simply put, as the *Richardson* court held, nothing in the constitution constrains the General Assembly in its reapportionment of the Commonwealth's seats in Congress. To interpret *any* provision in the Kentucky Constitution as providing constraints on Congressional apportionment would be to read into the Kentucky Constitution concepts and requirements that are not there and that the Framers never intended to be there.

B. There are no judicially discoverable and manageable standards by which to judge Plaintiffs' claims grounded in a theory of partisan gerrymandering.

Not only is apportionment textually committed to the General Assembly—there are just simply no judicially manageable standards in the Kentucky Constitution by which to judge partisan gerrymandering claims. High courts in other jurisdictions agree.

05/16/2022

Filed

Although the Rucho Court stated that "[p]rovisions in . . . state constitutions can provide standards and guidance for state courts to apply," the Kentucky Constitution is not comparable to the state constitutions to which the Rucho Court was referring. 139 S. Ct. at 2508 (emphasis added). When the Supreme Court referenced the use of state constitutions to address claims of partisan gerrymandering, it was referring to explicit prohibitions found in state constitutions like Florida's Fair Districts Amendment. Id. at 2507–08. Kentucky simply does not possess the kind of state constitutional provision that the *Rucho* Court referenced.

1. Kentuckians elect their legislators within electoral districts, not statewide.

"Partisan gerrymandering claims rest on an instinct that groups with a certain level of political support should enjoy a commensurate level of political power and influence. Explicitly or implicitly, a districting map is alleged to be unconstitutional because it makes it too difficult for one party to translate statewide support into seats in the legislature." Rucho, 139 S. Ct. at 2499. At bottom, "[p]artisan gerrymandering claims invariably sound in a desire for proportional representation." Id. But one of the problems inherent in asking for proportional representation is that it "is based on a 'norm that does not exist' in our electoral system—'statewide elections for representatives along party lines." Id.; see also Johnson, 967 N.W.2d at 482–85. It is the antithesis of Kentucky's state and Congressional districting system to call for apportionment plans to be drawn to reflect a party's share of the statewide vote. Stiglitz, 40 S.W.2d at 321 ("The Constitution is not concerned with election returns, but contemplates equal representation based upon population and territory.")

05/16/2022

2. A partisan gerrymandering claim requires the judiciary to be clairvoyant and become policymakers.

"To begin with, measuring a state's partisan divide is difficult." Johnson, 967 N.W.2d at 483. A partisan gerrymandering claim requires "[j]udges [to] forecast with unspecified certainty whether a prospective winner will have a margin of victory sufficient to permit him to ignore the supporters of his defeated opponent Judges not only have to pick the winner—they have to beat the point spread." Rucho, 139 S. Ct. at 2503. And "[e]xperience proves that accurately predicting electoral outcomes is not so simple, either because the plans are based on flawed assumptions about voter preferences and behavior or because demographics and priorities change over time." Id. Indeed:

Even the most sophisticated districting maps cannot reliably account for some of the reasons voters prefer one candidate over another, or why their preferences may change. Voters elect individual candidates in individual districts, and their selections depend on the issues that matter to them, the quality of the candidates, the tone of the candidates' campaigns, the performance of an incumbent, national events or local issues that drive voter turnout, and other considerations. Many voters split their tickets. Others never register with a political party, and vote for candidates from both major parties at different points during their lifetimes.

Id.; see also Harper v. Hall, 868 S.E.2d 499, 571–72 (N.C. 2022) (Newby, C.J., dissenting) (outlining more flawed assumptions).9 "For all of those reasons, asking

⁹ See also Amicus Br. of the Republican National Committee in Rucho, available at https://www.supremecourt.gov/DocketPDF/18/18-

^{422/88089/20190212154326236} No.%2018.422%20Brief%20of%20Amicus%20Repub lican%20National%20Committee%20et%20al..pdf (outlining the failure of election prediction methodologies to accurately predict election results); Amicus Br. of the National Republican Congressional Committee in *Gill* (same, attached).

05/16/2022

judges to predict how a particular districting map will perform in future elections risks basing constitutional holdings on unstable ground outside judicial expertise." Id. at 2503–04. As shown simply by Kentucky's 2019 election cycle, this instability is no different here. 10 And Kentucky's politicians are not simply partisan robots. See VR 4-6-2022 at 4:24:54-26:10 (testimony from Graham indicating times when Republicans and Democrats voted together on legislation). But Plaintiffs' claims improperly treats them as such.

Engaging in this clairvoyance impermissibly forces the judiciary to make policy decisions. See Harper, 868 S.E.2d at 570–72 (Newby, C.J., dissenting); Johnson, 967 N.W.2d at 473 ("Just as the laws enacted by the legislature reflect policy choices, so will the maps drawn by that political body. Nothing in the constitution empowers this court to second-guess those policy choices, and nothing in the constitution vests this court with the power of the legislature to enact new maps."); see also Jensen, 959 S.W.2d at 776 (The Court's "only role in" the apportionment "process is to ascertain whether a particular redistricting plan passes constitutional muster, not whether a better plan could be crafted."). For example, the Court would be "mak[ing] the initial policy determination that the constitution mandates a statewide proportionality standard[,]" which, as discussed above, does not comport with a system of electoral districts like that in Kentucky. *Harper*, 868 S.E.2d at 570 (Newby, C.J., dissenting). Additionally, the Court would be "determin[ing] that the constitution requires the

¹⁰ See 2019 Certified Election Results, available at: https://elect.ky.gov/results/2010-2019/Documents/2019%20General%20Certified%20Results.pdf (evidencing disparity in votes placed by Kentuckians as between political parties).

05/16/2022

Filed

use of political science tests to adhere to this standard and designates which political science tests should be used." Id. At bottom, "the [Court]'s decision[s would] effectively result [] in the creation of a redistricting commission comprised of selected political scientists and judges," id., which is nowhere in the text of the Kentucky Constitution. See also Johnson, 967 N.W.2d at 670 ("Attempting to redress the criticisms of the current maps . . . would amount to judicial replacement of the law enacted by the people's elected representatives with the policy preferences of unelected interest groups, an act totally inconsistent with our republican form of democracy.").

3. Plaintiffs advocate for a nonjusticiable fairness standard within Section 6 and Section 2 that is futile.

Plaintiffs argue that "HB 2 violates Sections 2 and 6 of the Kentucky Constitution by creating districts that reflect extreme partisan gerrymandering that will result in the election of a House of Representatives that does not fairly and truthfully reflect the will of the citizens of the Commonwealth " Compl. ¶ 94 (emphasis added). But "fairness" is not a judicially manageable standard.

The problems with "fairness." a.

No court is equipped to determine when an apportionment plan provides for proportional or fair partisan representation. "The initial difficulty in settling on a 'clear, manageable and politically neutral' test for fairness is that it is not even clear what fairness looks like in this context." Rucho, 139 S. Ct. at 2500; see also VR 4-7-2022 at 11:10:15-28 ("[T]hat just makes a large efficiency gap unremarkable, whatever large means."). Fairness could "mean a greater number of competitive

05/16/2022

districts. . . . But making as many districts as possible more competitive could be a recipe for disaster for the disadvantaged party." Rucho, 139 S. Ct. at 2500. This is so because "if all or most of the districts are competitive . . . even a narrow statewide preference for either party would produce an overwhelming majority for the winning party in the state legislature." Id. (citation omitted). Fairness could also mean "yielding to the gravitational pull of proportionality and engaging in cracking and packing, to ensure each party its 'appropriate' share of 'safe' seats." Id. (citation omitted). "Such an approach, however, comes at the expense of competitive districts and of individuals in districts allocated to the opposing party." *Id.*

Maybe "fairness should be measured by adherence to 'traditional' districting criteria, such as maintaining political subdivisions, keeping communities of interest together, and protecting incumbents." *Id.* "But protecting incumbents . . . enshrines a particular partisan distribution. And the 'natural political geography of a State such as the fact that urban electoral districts are often dominated by one political party—can itself lead to inherently packed districts." Id.; see also VR 4-7-2022 at 10:59:50-11:01:46. Moreover, "traditional criteria such as compactness and contiguity 'cannot promise political neutrality when used as the basis for relief. Instead, it seems, a decision under these standards would unavoidably have significant political effect, whether intended or not." Rucho, 139 S. Ct. at 2500 (citation omitted). The factual record created in this case demonstrates that these

05/16/2022

concerns are not simply abstract or hypothetical.¹¹ They are real-world concerns, unable to be resolved by any judicially imposed test.

Simply put, "[d]eciding among just these different visions of fairness (you can imagine many others) poses basic questions that are political, not legal. . . . Any judicial decision on what is 'fair' in this context would be an 'unmoored determination' of the sort characteristic of a political question beyond the competence of the federal courts." Id. (citation omitted); see also id. at 2501 (outlining more "fairness" questions). Wisconsin's highest court echoed this difficulty. Johnson, 967 N.W.2d at 482-85 (outlining in greater detail why "fairness" is a judicially unmanageable standard).

Plaintiffs have not proffered any arguments to rebut these courts' cogent reasons for the impossibility of finding a judicially manageable standard arising from the concept of "fairness" that forms the basis of Plaintiffs' Sections 2 and 6 partisan gerrymandering claims. And this Court is compelled by precedent to reject the invitation to invent one.

¹¹ For example, take the efficiency gap. The efficiency gap entirely fails to consider the political geography of a state. Instead, the metric looks exclusively to wasted votes—all votes cast by a losing party and those votes cast by the winning party that were unnecessary to win. The metric would be unable to detect the difference between a state with highly partisan districts from a state comprised entirely of competitive districts. Both would yield high efficiency gaps with no meaningful indication of malevolent partisan intent. See also Commonwealth's Exhibit 32 at 21.

05/16/2022

b. Section 6 has nothing to say about apportionment.

Over 150 years of precedent and the 1890–91 Debates of the Kentucky Constitution confirm that Section 6 of the Kentucky Constitution, also referred to as the Free and Equal Elections Clause, has nothing to do with apportionment.

i. The true meaning of Section 6 is evident from its earliest interpretations.

In Leeman v. Hinton, 62 Ky. 37 (Ky. 1863), Kentucky's highest court rejected an election contest brought, in part, under Section 6 because the challenger did "not allege[] that the election was controlled by military force" in a way that prevented the placement and counting of votes on election day. Id. at 40, 44. In Commonwealth v. McClelland, 83 Ky. 686 (Ky. 1886), Kentucky's highest court, in dealing with the constitutionality of a voter-registration law, summarized the only import of Section 6: "Elections are free and equal only when all who possess the requisite qualifications are afforded a reasonable opportunity to vote without being molested or intimidated, and when the polls are in each county and in each precinct alike freed from the interference or contamination of fraudulent voters." Id. at 693. These early cases show that Kentucky's highest court has historically understood Section 6 as prohibiting only election-day interferences with the vote-placement and votecounting processes.

The Framers of the 1891 Kentucky Constitution confirmed this interpretation. As outlined by Delegate McDermott: "The declaration that 'all elections shall be free,' was borrowed from the Declaration of Rights, which . . . the English people promulgated when they deposed James II and elevated William and Mary to the

05/16/2022

throne. Their purpose was clear. . . . They meant simply that no troops should intimidate the voters." 1890–91 Debates at 670. Delegate Knott confirmed the application of Section 6 to only election-day interferences with the vote-placement and vote-counting processes:

Within the memory of every Delegate on this floor, our own State—the Commonwealth of Kentucky, our glory and our pride—has been the scene of outrages against this sacred privilege that would have made the most unscrupulous despot that ever disgraced the throne of England, from King John to James II, hang his head in shame. You have seen here, in our own State, nearly every polling place within its limits surrounded by an armed soldiery....

But that is not all. You and I have not only seen the freedom of election interfered with by military power You have seen it violated in the most atrocious manner by swarms of deputy marshals . . . selected and appointed to crowd about the polls and intimidate the honest voter under the pretext of enforcing the law in order to insure a fair election.

I hope the Convention will address this plain, emphatic, unmistakable language: No power, civil or military, shall ever interfere to prevent the free exercise of the right of suffrage by those entitled to vote at any election authorized by law.

Id. at 730–31 (emphasis in original).

Of course, there were those that were worried about the ambiguity of the simple phrase, "[a]ll elections shall be free and equal." Id. at 945. Other delegates were not worried about the purportedly ambiguous language of Section 6, however, because they believed that everyone, most importantly the judiciary, knew exactly what "[a]ll elections shall be free and equal" meant: "We have had this particular clause in all three Constitutions. We have never had any difficulty about its explanation hitherto. . . . It means that nobody shall have any paramount superiority

05/16/2022

Filed

of claim at the poll against any other man." Id. at 946. To be clear about the meaning of "equal," the delegates spoke about the uniformity of election-day regulations, such as voter registration requirements and the length of time in which one would be allowed to cast a vote. *Id.* at 946–48.

The delegates who chose to trust that the judiciary would ascertain the correct meaning of Section 6 have been proven right. Kentucky's highest court early on consistently recognized that the significance of Section 6 is its protection of voting rights on election day. See, e.g., Orr v. Kevil, 100 S.W. 314, 317 (Ky. 1907) ("[A] free and equal election . . . secures to every deserving citizen the right to cast his ballot in accordance with his will and choice, and have it counted as cast."); Early v. Rains, 89 S.W. 289, 291 (Ky. 1905) ("Elections are free and equal only when all who possess the requisite qualifications are afforded a reasonable opportunity to vote without being molested or intimidated, and when the polls are in each county and in each precinct alike freed from the interference or contamination of fraudulent voters." (citation omitted)).

ii. The meaning of Section 6 has not changed.

From then on, Kentucky's highest court has continued to construe Section 6 "to mean that the voter shall not be physically restrained in his right to vote." *Hatcher* v. Meredith, 173 S.W.2d 665, 669 (Ky. 1943) (citing Robertson v. Hopkins Cnty., 56 S.W.2d 700, 701 (Ky. 1933)); see also, e.g., Mann, 445 S.W.2d at 858; Asher v. Arnett, 132 S.W.2d 772, 775 (Ky. 1939) ("[Section 6] means that the voter shall not be physically restrained in the exercise of his right of franchise, by either civil or military

authority, and that every voter shall have the same right as any other voter." (citation and quotation marks omitted)); Burns v. Lackey, 186 S.W. 909, 916 (Ky. 1916) ("We need hardly say that an election cannot be free and equal where approximately 30[%] of the electors are not at liberty to cast their votes according to their own volition, judgment, and conscience, and because of the coercion growing out of their membership in an unlawful organization wherein they have taken an oath to submit to the political domination of another, and to cast their votes as he may order, rather

05/16/2022

Watts v. Carter, 355 S.W.2d 657, 658 (Ky. 1962), plaintiffs brought challenges to malapportioned Congressional maps. But Kentucky's highest court rejected both challenges, refusing to apply Section 6 to strike down the malapportioned maps. Id. The Kentucky Supreme Court's refusal to read Section 6 as barring malapportioned maps counsels against a reading of Section 6 that provides for striking down maps allegedly drawn with partisan interests in mind. See also Pearson, 359 S.W.3d at 42-43 (refusing to read into the Missouri Constitution's Free and Equal Elections Clause any prohibition against the consideration of partisan interests in apportionment).

More importantly, Chief Justice Palmore, speaking for the Carter Court, explicitly dealt with a Section 6 partisan gerrymandering challenge. The challenger in Carter argued that one of the congressional districts created by the General Assembly violated Section 6 because it was a "geographic monstrosity resembling a goose with its head in the urban counties of Grant [Boone?], Campbell and Kenton and its long neck stretched along the [Ohio] river counties with its body comprised of the rural areas of South-Central Kentucky." 355 S.W.2d at 658. But the Carter Court refused to "hold that the legislative discretion in this regard is limited by considerations purely esthetic." Id. at 659. As previously explained, Kentucky's highest court in Purnell v. Mann, 48 S.W. 407, 409–10 (Ky. 1898), refused to read into Section 6 any sort of political party rights. Joint Mot. Dismiss at 24–25 (discussing *Purnell*). Plaintiffs' theory must be rejected.

05/16/2022

Filed

Section 2 does not prevent the General Assembly c. exercising its constitutionally authorized discretion.

The Kentucky Supreme Court has refused to give much credence to Section 2 challenges involving policy decisions that the General Assembly is charged with making: "It is important to bear in mind that 's lection two of our Constitution does not rule out policy choices which must be made by government. Many times these choices are in reality political actions and if they are not otherwise in conflict with constitutional principles they do not violate section two as being arbitrary." City of Lebanon v. Goodin, 436 S.W.3d 505, 519 (Ky. 2014) (citation omitted); see also id. at 516–17 ("It is not consonant with our scheme of government for a court to inquire into the motives of legislators." (cleaned up)). As previously explained, except for adherence to the dual mandate as it pertains to state apportionment, the General Assembly possesses full discretion over Congressional and state apportionment. So Section 2 does not prevent the General Assembly from exercising its duly authorized discretion in considering partisan interests in apportionment.

4. Kentucky's Equal Protection doctrine provides no judicially manageable standards.

The Kentucky Supreme Court has combined the references to equality in Sections 1, 2, and 3 of the Kentucky Constitution to recognize state "rights of equal protection." Com. Natural Res. & Envtl. Prot. Cabinet v. Kentec Coal Co., Inc., 177 S.W.3d 718, 724 (Ky. 2005) (citation and quotation marks omitted). Although Plaintiffs believe that equal protection concepts afford judicially manageable standards by which to judge a partisan gerrymandering claim, Compl. ¶¶ 112–19,

05/16/2022

none have ever been found within the Kentucky Constitution. Other courts have refused to find such standards, as well. Rucho, 139 S. Ct. at 2501–04; Pearson, 359 S.W.3d at 40–42; *Harper*, 868 S.E.2d at 585–87 (Newby, C.J., dissenting).

The Rucho Court refused to extend the concept of vote dilution beyond the oneperson, one-vote rule and the prohibition against racial gerrymandering. Although "the one-person, one-vote rule is relatively easy to administer as a matter of math[, tlhe same cannot be said of partisan gerrymandering claims." Rucho, 139 S. Ct. at 2501. There is simply "no objective measure for assessing whether a districting map treats a political party fairly. It hardly follows from the principle that each person must have an equal say in the election of representatives that a person is entitled to have his political party achieve representation in some way commensurate to its share of statewide support." *Id.* Moreover, "vote dilution' in the one-person, one-vote cases refers to the idea that each vote must carry equal weight. In other words, each representative must be accountable to (approximately) the same number of constituents." Id. But "[t]hat requirement does not extend to political parties. It does not mean that each party must be influential in proportion to its number of supporters." *Id*.

Attempting to utilize the standard applied in racial gerrymandering cases does not work either. Nothing in Kentucky's "case law compels the conclusion that racial and political gerrymanders are subject to precisely the same constitutional scrutiny." Id. at 2502. Moreover, "[u]nlike partisan gerrymandering claims, a racial gerrymandering claim does not ask for a fair share of political power and influence,

22-CI-00047

05/16/2022

with all the justiciability conundrums that entails. It asks instead for the elimination of a racial classification." *Id.* But "[a] partisan gerrymandering claim cannot ask for the elimination of partisanship." *Id*.

Chief Justice Newby echoed the understanding that "[t]he fundamental right to vote on equal terms simply means that each vote should have the same weight. This is a simple mathematical calculation. . . . [Under t]he historic understanding of equal voting power[,]...[p]arty affiliation is not mentioned." Harper, 868 S.E.2d at 586 (Newby, C.J., dissenting). Vote dilution has always been understood not to occur "so long as voters are permitted to (1) vote for the same number of representatives as voters in other districts and (2) vote as part of a constituency that is similar in size to that of the other districts." *Id.* at 587. To side with the Plaintiffs would be to "radically chang[e] the meaning of the fundamental right to vote." *Id.* at 586. "It [would] take[] this individual right and transform it into a right to 'substantially equal voting power on the basis of party affiliation' and then declare a right to statewide proportional representation." Id. This would be an "unparalleled distortion of the right to vote [that] singles out equal representation based on political affiliation, i.e., the two major political parties" while ignoring "the unaffiliated voters or voters in 'non-partisan,' issue-focused groups organized for political influence[.]" *Id.*

Kentucky has never recognized a prohibition against the consideration of partisan interests in apportionment grounded in its equal protection doctrine, and there is no reason to believe that Kentucky's equal protection doctrine provides judicially manageable standards by which to judge such a prohibition.

Section 1 principles provide no judicially manageable **5.** standards.

Because of the decision of the Framers to place the responsibility of apportionment in the hands of the General Assembly, "it would be idle to contend that any political consideration taken into account in fashioning a reapportionment plan is sufficient to invalidate it." Rucho, 139 S. Ct. at 2504 (cleaned up). Based on that same structural decision of the Framers of the U.S. Constitution, the Rucho Court explicitly rejected the argument that the First Amendment blanketly prohibits any consideration of partisan interests in apportionment. Id. The Rucho Court recognized that such a blanket prohibition would be "contrary to [its] established precedent." Id. at 2505. Because the consideration of partisan interests in apportionment is not prohibited, the First Amendment question is not whether the legislature commits "the act of districting for partisan advantage" but rather "when [does] partisan activity go[] too far": "How much of a decline in voter engagement is enough to constitute a First Amendment burden? How many door knocks must go unanswered? How many petitions unsigned? How many calls for volunteers unheeded?" Id. at 2504. For these reasons, the Rucho Court found that a "First Amendment analysis . . . offers no 'clear' and 'manageable' way of distinguishing permissible from impermissible partisan motivation." *Id.* at 2505.

Like the Framers of the U.S. Constitution, the Framers of the Kentucky Constitution made the same structural decision to place the responsibility of apportionment in the hands of the General Assembly. Ky. Const. § 33 (state apportionment); cf. U.S. Const. Art. I, § 4, cl. 1 (Congressional apportionment). And

05/16/2022

Kentucky's interpretation of Section 1 tracks federal interpretation of the First Amendment. See Associated Indus. of Ky. v. Commonwealth, 912 S.W.2d 947, 953 (Ky. 1995) ("We are not convinced in this case that the freedoms of petition and association under the Kentucky Constitution should be afforded a broader scope or a different analysis than the corresponding rights under the United States Constitution."); Commonwealth v. Foley, 798 S.W.2d 947, 952 (Ky. 1990) ("While the Court's decision in *Hartlage* was based on the First Amendment to the Constitution of the United States, we are of the opinion that in context the views expressed therein reflect a proper interpretation of Section 1(4) of the Constitution of Kentucky and so hold."), overruled on other grounds by Martin v. Commonwealth, 96 S.W.3d 38, 55–56 (Ky. 2003). Attempting to ground a partisan gerrymandering claim in Section 1 principles fairs no better than attempting to ground such a claim in any other provision of the Kentucky Constitution. Rucho, 139 S. Ct. at 2504–05; Johnson, 967 N.W.2d at 485–88; *Harper*, 868 S.E.2d at 587–88.

C. The bottom line.

The idea that a partisan gerrymandering claim is a nonjusticiable political question over which Kentucky courts have no constitutional authority to decide is not a novel one. Kentucky courts have recognized this concept for decades, if not centuries. See, e.g., Richardson, 108 S.W. at 323–24; Carter, 355 S.W.2d at 658–59; Jensen, 959 S.W.2d at 776. As before, this makes this Court's job easy. All this Court has to do is recognize that the precedent of the Kentucky Supreme Court instructs this Court to reject Plaintiffs' claims as nonjusticiable political questions.

III. Plaintiffs' partisanship claims fail on the merits.

05/16/2022

Even if the Court decided to entangle itself in the political mess that is the merits of Plaintiffs' partisanship claims, all of Plaintiffs' claims fail on the merits.

Problems with Plaintiffs' Proof

Plaintiffs proffered just three witnesses, each making one point, in their attempt to show that HB 2 and SB 3 evince "extreme partisan gerrymandering." Compl. ¶¶ 1, 5. But none of the proof in this case comes even close to such a showing.

1. Trey Hieneman, KDP's representative

The only testimony about alleged "extreme partisan gerrymandering" in HB 2 that Hieneman relayed was his "analysis" of how HB 2 purportedly split some of Kentucky's cities and the way those splits compared to the 2013 State House map and HB 191's splitting of those cities. VR 4-5-2022 at 3:43:25-55:30.

To start, anyone could have done what Hieneman did in his attempt to analyze partisanship in this case. All he did was take publicly available data on the LRC's website, upload that data to the Dave's Redistricting website, and read off the results the website produced. VR 4-5-2022 at 3:34:35-35:35, 3:42:20-43:20, 5:11:10-42, 5:21:54-24:35. This is important to note because, as fleshed out during Hieneman's cross examination, his "analysis" is subjective and can yield different results depending on the lens through which the analyzer views apportionment at the city level.

Start with Bowling Green. Hieneman testified that under the 2013 map, "by and large, District 20 encompasses downtown Bowling Green." VR 4-5-2022 at

05/16/2022

3:43:52–44:10. By what metric? The city limits of Bowling Green were entirely disregarded by the 2013 State House map; parts of Bowling Green are located within six of the seven districts Democrats drew within Warren County. 13 Consider also the 2013 map's jellyfish-like configuration of the districts in Warren County. Sometimes, it is not even clear how districts connected with one another; one has to scroll deeply into the 2013 map to reveal, for example, the connection of District 19 above Delafield and Hardcastle. Finally, the amount of downtown Bowling Green that the 2013 map's District 20 actually encompasses is a completely subjective measure. Who is to say that most of downtown Bowling Green is encompassed by District 20? It could just as easily be said that the 2013 map's configuration of Districts 19 and 20 crack the city of Bowling Green.

So when Hieneman alleges that HB 2 "cracks the City of Bowling Green," what he really must mean is that HB 2 divides Bowling Green differently from how the 2013 State House map cracked Bowling Green. And from how HB 191 (the Democratic alternative map) cracks Bowling Green, for that matter. ¹⁴ Under HB 191,

The 2013 State House Map is available on Dave's Redistricting. https://davesredistricting.org/maps#viewmap::d67e61e7-6983-46ff-8dea-

db089d78af65. While on the map page, in the "Overlays" section on the bottom lefthand side of the screen, there is a "City Lines" box that can be checked which shows a city's limits. Scrolling in to the city of Bowling Green shows that it is part of six different districts (Districts 1, 16, 17, 19, 20, 22).

¹⁴ HB 191 and the way in which it cracks Bowling Green can be seen at https://davesredistricting.org/maps#viewmap::4db76010-8b41-4dd1-87b0ee2ed6718fd2. Again, the city limits of Bowling Green can be viewed by checking the

[&]quot;City Limits" box in the "Overlays" section at the bottom left-hand side of the map page, then scrolling into the city of Bowling Green.

05/16/2022

Bowling Green is split into four different districts (18, 19, 20, 22), with Districts 18 and 20 most evidently cracking the city right down the middle.

But, Hieneman alleges, HB 2's purported cracking of Bowling Green is worse than the 2013 State House map or HB 191's because of Democrats' disadvantage in Bowling Green under HB 2. But is there really such a disadvantage? Hieneman defined a competitive district (a district where either party could win) as one with a ten percent or less difference in potential vote share. VR 4-5-2022 at 4:11:06-11:20. To the extent there is even a legitimate way to predict future election results, of the six districts encompassing Bowling Green under the 2013 State House plan, only District 20 is a competitive district, as the rest heavily favor Republicans. 15 District 20 remains a competitive district in HB 2.16 With this context, it is actually HB 191 and not HB 2—that is arguably a gerrymander because it creates two safe seats, one for Republicans and one for Democrats, against two maps containing heavily Republican districts and one competitive district.¹⁷

These sorts of problems exist with all of Hieneman's grievances regarding city splits. Take Covington next. Under the 2013 State House map, Covington is split in

¹⁵ The statistics to support this statement come directly from viewing the 2013 map on Heineman's chosen source, Dave's Redistricting. A breakdown of composite vote share between 2012 and 2019 can be viewed by hovering over each districts and scrolling down to the "Composite 2012-2019" Section on the bottom-right of the map https://davesredistricting.org/maps#viewmap::d67e61e7-6983-46ff-8deapage. db089d78af65.

https://davesredistricting.org/maps#viewmap::8eed4db7-46cd-4e09-a179c0a7e821a963 (according to the "Composite 2012-2019" vote share section).

https://davesredistricting.org/maps#viewmap::4db76010-8b41-4dd1-87b0ee2ed6718fd2 (scrolling over the HB 191 Bowling Green districts and viewing the "Composite 2012-2019" vote share section for each).

05/16/2022

two districts, a safe Republican district and a safe Democratic district. 18 HB 2 splits Covington into three districts, one competitive and two safe for Republicans, which, interestingly, is exactly what the Democratic-drawn HB 191 does. 19

Hieneman's complaint about HB 2's treatment of Erlanger and Florence is odd. Under the 2013 State House map and HB 191, there are absolutely no competitive districts that Erlanger or Florence are a part of, nor are any of the districts surrounding these two cities competitive—they are all heavily Republican.²⁰ It makes no sense for Hieneman to complain about any purported "cracking" of Erlanger and Florence when there is absolutely no configuration of a district or districts containing or surrounding Erlanger or Florence that could make Democrats competitive there.

Now look at Georgetown. Under the 2013 State House map, Georgetown contains three safe Republican seats.²¹ Both HB 2 and HB 191 contain a safe

¹⁸ https://davesredistricting.org/maps#viewmap::d67e61e7-6983-46ff-8deadb089d78af65 (scrolling over the 2013 State House map Covington districts and viewing the "Composite 2012-2019" vote share section for each).

¹⁹ Compare https://davesredistricting.org/maps#viewmap::8eed4db7-46cd-4e09-a179c0a7e821a963 (HB 2 Covington split and "Composite 2012-2019" vote share stats), https://davesredistricting.org/maps#viewmap::4db76010-8b41-4dd1-87b0ee2ed6718fd2 (HB 191 Covington split and "Composite 2012-2019" vote share stats). https://davesredistricting.org/maps#viewmap::d67e61e7-6983-46ff-8deadb089d78af65 (2013 State House map showing Districts 60, 61, 63, 64, 66, and 69 as safe Republican seats); https://davesredistricting.org/maps#viewmap::4db76010-8b41-4dd1-87b0-ee2ed6718fd2 (HB 191 showing Districts 60, 63, 64, 66, 69, 70, and 85 as safe Republican seats).

https://davesredistricting.org/maps#viewmap::d67e61e7-6983-46ff-8deadb089d78af65 (scroll in to Georgetown and view the "Composite 2012-2019" vote share for each district encompassing Georgetown).

05/16/2022

Republican seat and a competitive one, with the competitive seat in HB 2 actually being *more* competitive than the one in HB 191.²²

Consider Hopkinsville next. Under the 2013 State House map, Hopkinsville is split into three safe Republican districts.²³ Hieneman admitted that HB 2's splitting of Hopkinsville into only two districts is an improvement upon the 2013 State House map. VR 4-5-2022 at 5:37:31-51. And although HB 191 creates a competitive district out of the two districts over which Hopkinsville is split, that district still leans Republican.²⁴

Finally, consider Richmond. Although the 2013 State House map affords a competitive district encompassing most of Richmond, that district still leans Republican.²⁵ The same goes for HB 191, which actually makes that district less competitive.²⁶

²² Compare https://davesredistricting.org/maps#viewmap::8eed4db7-46cd-4e09-a179c0a7e821a963 (HB 2 map of Georgetown showing District 88 as within a 4.7% competitiveness margin), withhttps://davesredistricting.org/maps#viewmap::4db76010-8b41-4dd1-87b0ee2ed6718fd2 (HB 191 map of Georgetown showing District 57 as within a 7.2% competitiveness margin).

https://davesredistricting.org/maps#viewmap::d67e61e7-6983-46ff-8deadb089d78af65 (scroll in to Hopkinsville and view the "Composite 2012-2019" vote share for each district encompassing Hopkinsville).

https://davesredistricting.org/maps#viewmap::4db76010-8b41-4dd1-87b0ee2ed6718fd2 (scroll in to Hopkinsville and view the "Composite 2012-2019" vote share for each district encompassing Hopkinsville).

https://davesredistricting.org/maps#viewmap::d67e61e7-6983-46ff-8dea-<u>db089d78af65</u> (scroll in to Richmond and view the "Composite 2012-2019" vote share for each district encompassing Richmond).

https://davesredistricting.org/maps#viewmap::4db76010-8b41-4dd1-87b0-<u>ee2ed6718fd2</u> (showing District 81 as an almost 2% less competitive district).

05/16/2022

All Hieneman really does with his "analysis" is compare the district lines of a few cities as between HB 2, the 2013 State House map, VR 4-5-2022 at 4:31:50-44:40, 5:09:10-10:50, 5:25:50-37:51, 5:45:10-48:23 (evidence of gerrymandering by Democratic Party in 2013 State House map); see also 5:42:00-44:50 (evidence of gerrymandering by Democratic Party in 2012 Congressional map), and a failed alternative map in HB 191. As explained above, a critical look at that comparison hardly reveals partisan gerrymandering at all, let alone "extreme partisan gerrymandering." At best, it is quibbling about where to draw the necessary lines to split a city.

This conclusion is most evidenced by the fact that under HB 191—the map introduced by members of the Democratic Party—Republicans are still expected to obtain 76 seats in the House (as opposed to 80 under HB 2, VR 4-6-2022 at 3:40:35-3:41:32), a slight uptick from the 75 seats they have now. VR 4-5-2022 at 5:16:35-17:50. Not to mention the fact that HB 2 pits the same number of Democratic incumbents against each other as it does Republicans. VR 4-5-2022 at 4:03:36-4:05:30. And if it is true that the number of would-be competitive districts in HB 2 only drops to nine as opposed to seventeen in HB 191, VR 4-5-2022 at 4:10:50–11:20, then something other than HB 2 must explain why the Democratic Party fielded candidates in only 57 House races out of a potential 100 for the 2022 election cycle. VR 4-5-2022 at 4:02:35-54. Hieneman's testimony and facts like the aforementioned suggest that HB 2 is a natural product of Kentucky-specific traits and not "extreme partisan gerrymandering."

2. Caughey

The only testimony about alleged "extreme partisan gerrymandering" in HB 2 that Caughey relayed was what a public website called PlanScore told him.

The first problem with Caughey's purported "expert" testimony is that Caughey did not actually employ any expertise in analyzing HB 2. Instead, Caughey did exactly what Hieneman did in this case—input information into a website and relayed its results. VR 4-6-2022 at 10:33:14-28, 1:29:40-32:50, 1:35:15-37:25, 1:40:04–15. And that website, PlanScore, does not require expertise to use. In fact, PlanScore prides itself on being publicly available and extremely user-friendly to the average person. VR 4-6-2022 at 10:42:08-43:17, 2:56:20-3:00:19, 3:01:00-08:28; Plaintiffs' Exhibit 6. So at best, Caughey is a messenger who relayed information that any lay witness could have relayed just as well. For these reasons, the Commonwealth moved to exclude Caughey as an expert witness under the Daubert standard. See KRE 702 (Only "[i]f scientific, technical, or other specialized knowledge will assist the trier of fact to understand the evidence or to determine a fact in issue" will "a witness [be] qualified as an expert[.]").

Caughey's impartiality in this case is questionable at best. He has only ever testified on behalf of Democrats. VR 4-6-2022 at 11:00:50-01:05. So it makes sense that he would use a website like PlanScore, which has deep-rooted connections to the Democratic Party and its cadre of hired experts in partisan gerrymandering cases. VR 4-6-2022 at 10:48:46-49:15, 1:06:57-27:30. A peer-review of PlanScore could possibly quash such indications of bias, but there is no evidence of such a review ever

05/16/2022

having been done with respect to the objectivity and reliability of PlanScore. VR 4-6-2022 at 3:47:50–52:55.

05/16/2022

Even without its political bias, PlanScore is plainly unreliable, especially in its application to this case. See KRE 702 (Expert witness testimony must be "the product of reliable principles and methods" and must be "applied . . . reliably to the facts of the case."). Part of the way that PlanScore evaluates the amount of partisanship in an apportionment plan is to predict the vote breakdown of each district. VR 4-6-2022 at 10:44:12-30. But PlanScore does not rely on state election returns to predict state legislative race—despite Caughey noting the importance of the election results relied upon for measuring partisanship in an apportionment plan. VR 4-6-2022 at 10:32:50– 35:42, 1:15:10-30. Instead, PlanScore compares apples to oranges by relying on presidential election returns from across the country to predict state legislative races. VR 4-6-2022 at 10:33:30-34:00, 1:15:10-16:28, 1:37:50-38:25; Commonwealth's Exhibit 15. And in Kentucky, this means reliance on exclusively the 2016 presidential election return because Kentucky is one of two states for which there is no 2020 precinct level data for presidential elections. VR 4-6-2022 at 1:43:20-44:40. It should come as no surprise then that Caughey was unaware if PlanScore ever correctly predicted an election result in Kentucky, VR 4-6-2022 at 1:22:35-24:07, 1:58:00-18, and that PlanScore is 32% unsure of its ability to forecast the partisanship in a Kentucky map, VR 4-6-2022 at 11:07:20–08:50, 1:46:56–50:25. PlanScore's inability to accurately predict Kentucky election results is just one example of why its purported import here is, at best, questionable.

PlanScore also does not account for state-specific redistricting laws in analyzing an apportionment plan. VR 4-6-2022 at 3:38:15-42. Nor does PlanScore, or Caughey for that matter, consider specific nuances about Kentucky elections and politics. VR 4-6-2022 at 10:30:40-31:05, 10:34:00-35:42; see KRE 702 (Expert testimony must be "based upon sufficient facts or data."). For example, neither Caughey nor PlanScore have an answer for how some districts that Caughey identifies as "most partisan" have to be drawn that way based on Kentucky's natural geography. VR 4-6-2022 at 3:13:00-15:45 (discussing Districts 42 and 43, located in Louisville's West End and functionally incapable of being drawn any less Democratic), 3:34:45–38:08. In sum, instead of considering state-specific election nuances, PlanScore attempts to predict the amount of partisanship in a map by focusing on national elections and comparisons between states with different data. VR 4-6-2022 at 1:43:52-44:40; see also VR 4-7-2022 at 11:03:00-04:32 (expert testimony about partisan fairness metrics paying no attention to the underlying geography of a state); Commonwealth's Exhibit 32 at 22 (expert testimony about the efficiency gap failing to consider political geography).

The end game of PlanScore is to generate some sort of quantitative metric for analyzing an apportionment plan's partisanship. Here, those two metrics are the efficiency gap and the declination, which are the only two available metrics "in states that aren't extremely competitive" like Kentucky. VR 4-6-2022 at 10:49:44-50:08. But PlanScore's own creators, Caughey himself, and many other scholars refute the veracity of the efficiency gap and declination as reliable diagnostic tools for detecting

05/16/2022

partisan gerrymandering in uncompetitive states like Kentucky and in predicting sustainable party advantage under an apportionment plan. VR 4-6-2022 at 2:14:50-20:35, 2:28:20-53:46, 3:55:05-57:30; Commonwealth's Exhibit 18; Commonwealth's Exhibit 24. This includes Plaintiffs' other expert witness, Kosuke Imai. VR 4-5-2022 at 10:38:28-40:44. The efficiency gap, for example, is "too easily fooled" in part because it cannot detect when a partisan divide is caused intentionally or, like in Kentucky, by natural geography. VR 4-6-2022 at 2:36:08-42:46; VR 4-7-2022 at 10:59:45-11:10:27. And declination, for example, cannot screen for basic and traditional redistricting criteria, like compactness or political geography, and purely looks to the partisan effects of a map. VR 4-6-2022 at 2:52:10-53:46.

In attempting to generate the efficiency gap and declination of a specific apportionment plan, PlanScore users can choose one of two models through which to run PlanScore's analysis. VR 4-6-2022 at 1:59:00-2:00:32. Predictably, using a different model yields different results because each is focused on a different set of presidential election results. VR 4-6-2022 at 2:00:32-01:20. For this case, Caughey also elected to use the model that assumes no incumbents running in a district, so his end results inappropriately do not consider another Kentucky-specific factor that can turn an election—incumbent advantage. VR 4-6-2022 at 1:41:42-43:30. And, unsurprisingly, the PlanScore result Caughey chose to report is the highest, and thus the most favorable for Plaintiffs of all models and all plans.

In the end, it is difficult to make anything of the results Caughey reported from PlanScore here. PlanScore expects about 80 districts to go Republican under HB 2.

05/16/2022

VR 4-6-2022 at 3:40:35–41:30. As previously mentioned, PlanScore reports that under HB 191, the Democratic-drawn alternative to HB 2, 76 districts will go Republican. VR 4-5-2022 at 5:16:35–17:48. PlanScore scores HB 2 as having a 13.4 pro-Republican efficiency gap (but an 11.5 pro-Republican efficiency gap under the old PlanScore model) and HB 191 as having a 10.7 pro-Republican efficiency gap (and a 9.6 pro-Republican efficiency gap under the old PlanScore model). VR 4-6-2022 at 11:32:28-33:06; Commonwealth's Exhibits 22, 33, 34, and 35.²⁷

Although he characterizes the 13.4 HB 2 efficiency gap obtained from PlanScore's new model as an outlier, Caughey offered no opinion as to what the baseline efficiency gap in Kentucky is. This is a critical omission, considering that it seems to be impossible to have an apportionment plan in Kentucky with an efficiency gap less than 10. VR 4-6-2022 at 11:36:55-38:14, 11:39:28-41, 2:03:00-55, 3:57:55-4:01:35; Commonwealth's Exhibits 25, 26, 27, 28. It suggests that the Court should give Caughey's testimony little, if any, weight.²⁸ In fact, a high efficiency gap in Kentucky is exactly what one should expect. VR 4-7-2022 at 11:01:47-03:00.

²⁷ The variation in efficiency gaps that PlanScore produces, depending on the model used, was confirmed by one of the Commonwealth's expert witnesses, Dr. Stephen Voss, as shown here:

	2013 House map	HB 191	HB 2
Old model score	0	9.6	11.5
New model score	9.8	10.7	13.4

See Commonwealth's Exhibits 22, 25, 26, 27, 33, 34, 35; VR 4-7-2022 at 3:19:45–42:00. ²⁸ Recall that Caughey found a Democratic-drawn map in Oregon with an efficiency gap of 8.5 as evidencing a "moderate pro-Democrat bias", while at the same time finding a Republican-drawn map in Pennsylvania with an efficiency gap of 6.6 as 05/16/2022

Filed

For all of these reasons, the Court should give Caughey's testimony very little weight for its failure to meet the requisites of KRE 702. City of Owensboro v. Adams, 136 S.W.3d 446, 449–52 (Ky. 2004) (outlining the applicability of KRE 702 to bench trials and noting that expert testimony can still be disregarded in a bench trial for failing to meet the KRE 702 requisites). Even accepting everything about PlanScore, its results, and Caughey's reporting of them as fair and valid, Plaintiffs still failed to show "extreme partisan gerrymandering" in HB 2 for a very simple reason: If the State House elections were to occur today under HB 2 and 191, PlanScore predicts that HB 2 would yield 80 Republican seats in the House (71 Republican seats in the House under the old PlanScore model) and that HB 191 would yield 76 Republican seats in the House (69 Republican seats in the House under the old PlanScore model). VR 4-6-2022 at 3:40:35-41:32; VR 4-5-2022 at 5:16:35-17:48; Commonwealth's Exhibits 25, 26, 27, 28. It is inconceivable that an apportionment plan that yields only four more seats in the supermajority when compared to a plan drawn by an opposing party constitutes an "extreme partisan gerrymander[]."

3. **Imai**

Unlike Caughey, who did no original analysis and only reported numbers from a public website freely available to anyone, Dr. Kosuke Imai brought actual expertise to the Court. For his work in this case, Imai used two separate algorithms to generate a series of simulated redistricting plans and compare the results, called an ensemble,

being "strongly biased in favor of the Republican party." VR 4-6-2022 at 10:57:45:13-58:58, 2:07:35–14:02.

05/16/2022

to HB 2 and SB 3. Bear in mind, however, that Imai explicitly admitted that the hypothetical apportionment plans he generates are not intended to be "take[n] . . . and then enact[ed] . . . as a map. That's a role for the policy makers." VR 4-5-2022 at 10:36:16-49.

The chief problem with Imai's work for this case is that it is riddled with his own subjective value judgments and choices—as opposed to deferring to the policy makers who enact apportionment plans. First, there are an "impossible" or "astronomical" number of apportionment plans that can be devised in Kentucky, including a far greater amount than the 10,000 maps Imai narrowed down here. VR 4-5-2022 at 10:34:20–35:46, 1:42:40–43:20. In other words, Imai, who has only ever testified on behalf of Democrats, VR 4-5-2022 at 10:52:25-49, has to subjectively choose from essentially an infinite number of maps the small set of maps to which he will compare HB 2 and SB 3 to determine the extent of the partisanship in those apportionment plans. Imai also subjectively chooses from a pool of several different applicable algorithms by which to create his comparison maps, in addition to the constraints that he forces the comparison maps to abide by, like contiguity and compactness. VR 4-5-2022 at 10:32:52–34:21, 10:40:43–42:54, 10:45:14–31. And there is no consensus about which type of algorithm is better for a particular type of analysis; instead, the analyzer has to make a subjective call about which algorithm is best depending upon the analyzer's interpretation of the uniqueness of a state and its apportionment rules. VR 4-5-2022 at 11:00:46-02:11; see KRE 702 (Expert witness testimony must be "based upon sufficient facts or data[,]" "the product of reliable

05/16/2022

principles and methods[,]" and must be "applied . . . reliably to the facts of the case."). Without Imai's own subjective choices, his simulation method is not able to be employed.

Indeed, for this case, Imai chose to analyze HB 2 using what he calls the Markov Chain Monte Carlo algorithm. VR 4-5-2022 at 10:40:44-42:54, 10:45:29-47. His proffered reason for this choice was Kentucky's "complicated restrictions on how the county splits . . . should be done." VR 4-5-2022 at 10:45:47-47:03, 11:00:46-02:11. Interestingly, however, Imai himself has criticized the Markov Chain Monte Carlo algorithm's proficiency in appropriately taking into account such constraints in generating comparator apportionment plans. VR 4-5-2022 2:48:22-3:04:33. As for the constraints he chose to input for this case, Imai relied on Plaintiffs' flawed Section 33 interpretation, VR 4-5-2022 at 2:00:10-40; see also VR 4-5-2022 at 5:17:25-19:18 (Hieneman determining for himself what Section 33 requires), and failed to consider a plethora of other traditional redistricting criteria and Kentucky-specific nuances, VR 4-5-2022 at 2:01:32-03:40, 2:18:57-23:15, 3:05:36-06:22; cf., e.g., In re Legislative Districting of State, 805 A.2d 292, 321–22 (Md. 2002) ("[B]ecause, in their hands, the process is in part a political one, the Governor and General Assembly may consider countless other factors, including broad political and narrow partisan ones, and they may pursue a wide range of objectives[, including but not limited to,] an attempt to preserve communities of interest, to promote regionalism, to help or injure incumbents or political parties, or to achieve other social or political objectives[.]"). Moreover, the subjectivity of the constraints Imai chose was most evident with his

05/16/2022

explanation of why he set different constraints at different "levels." VR 4-5-2022 at 1:57:03-2:00:30.

As for SB 3, it is hard to give any credence to Imai's analysis of Congressional maps when it is impossible for him to instruct his algorithms to match the mathematical precision of the one-person, one-vote rule and the General Assembly's adherence to it here. VR 4-5-2022 at 11:50:26-52:50, 3:17:48-18:52; VR 4-7-2022 at 2:57:08-59:49. And just like with his analysis of HB 2, Imai had to make subjective determinations about compactness and the preservation of historical configurations in conducting his analysis to obtain his ensemble results about SB 3. VR 4-5-2022 at 11:52:50-53:23, 11:57:20-28, 11:59:03-12, 3:07:56-09:05.

Importantly, as one of the Commonwealth's experts, Sean Trende, explained, Imai did not account for mapmakers in Kentucky "retain[ing] the same . . . district cores . . . that correspond to Kentucky's political geographies since the '90s." VR 4-7-22 at 10:25:06–27:06; see also VR 4-7-2022 at 10:39:40–42:36, 10:54:38–58:04 (Trende explaining how SB 3 tracks the historical progression of Kentucky's Congressional districts); Commonwealth's Exhibit 30 at 7-14, 38-41 (Trende's expert report evidencing the same); Commonwealth's Exhibit 32 at 10–15 (Voss's expert report demonstrating the same). Imai's failure to account for this mapmaking principle, in part, led to the creation of "bizarre" and "inexplicable" comparison maps for which Imai generated partisanship data. VR 4-7-22 at 10:26:18-28:50, 10:36:20-37:08, 10:38:05-47:00; Commonwealth's Exhibit 30 at 14-35. Regardless, even when not accounting for Kentucky's historical progression of Congressional districts, on

05/16/2022

average, the district containing Franklin County in Imai's Congressional district simulations yielded an uncompetitive Democratic vote share around 43%. VR 4-5-2022 at 1:41:22-42:38, 3:23:53-25:19.

Similarly, the Commonwealth's other expert, Dr. Stephen Voss, criticized Imai's simulations for being unrealistic. Voss developed six criteria to streamline his analysis of Imai's ensemble. VR 4-7-2022 at 3:01:58-02:40. For example, Voss first looked at the "best" map for democrats. VR 4-7-2022 at 3:02:41-03:07. But that map bisects Metro Louisville, carving off a heavily democratic area (the West End and southwestern Jefferson County) and tacking it onto the Second District, which dilutes the black vote in Jefferson County. VR 4-7-2022 at 3:01:58-04:16. And where does Franklin County fall in that map? Outside the Sixth District (where Franklin County finds itself almost two-thirds of the time in Imai's ensemble), in the Fourth District. VR 4-7-2022 at 3:05:55-06:26, 3:06:38-07:00. From this, and other carefully selected maps, Voss ultimately concluded that there was no support, whatsoever, for the proposition that taking Franklin County out of the Sixth District represents a partisan gerrymander, because Imai's purportedly apolitical ensemble does it nearly two-thirds of the time. VR 4-7-2022 at 3:12:36-58.

Another problem with Imai's work is that, like Caughey, he compares apples with oranges. See KRE 702 (Expert testimony must be "based upon sufficient facts or data."). Imai used the 2016 Presidential and U.S. Senate and 2019 state constitutional officer races in an attempt to capture voter behavior for U.S. and Kentucky House races to make a prediction about the partisanship of an area. VR 4-

05/16/2022

05/16/2022

5-2022 at 10:55:10-57:44, 2:06:52-07:25, 2:07:58-09:51, 3:06:38-07:50. Not only that, but even within the election data Imai uses he does not account for election-specific nuances, like candidate quality. Id.

For all of these reasons, the Court should discount Imai's testimony for its failure to meet the requirements of KRE 702. Adams, 136 S.W.3d at 449–52. If the Court does consider his testimony, the Court should give it little weight in light of the demonstrated fundamental shortcomings. Even so, the important thing to note from Imai's testimony is that, on average, the 10,000 State House maps he generated produced 76 districts that should expect a Democratic vote share at least below 49%. VR 4-5-2022 at 1:40:55–41:20, 3:21:22–22:24. And, on average, the district containing Franklin County in Imai's Congressional district simulations yielded a Democratic vote share around 43%. VR 4-5-2022 at 1:41:22-42:38, 3:23:53-25:19. Not only that, one in seven of Imai's simulated maps would elect six Republicans to represent Kentucky in Congress, and *none* of Imai's maps would be expected to yield a four-totwo Republican-to-Democrat Congressional delegation. VR 4-7-22 at 10:48:12-53:14; Commonwealth's Exhibit 30 at 36–38. In other words, Imai's algorithmic method produces maps that would have the Democrats lose at least one seat in the 2022 state House elections and gain no seats in the 2022 Congressional elections—results that are only marginally different (in the state House case) from HB 2 and no different (in the Congressional case) from SB 3. See also Commonwealth's Exhibit 32 at 5 ("The vast bulk of [Imai's] simulations are no more favorable to the Democrats than the

enacted plan."); VR 4-7-2022 at 2:52:30-55:58. Results like these hardly prove "extreme partisan gerrymandering."

В. What this means for Plaintiffs' Section 33 claim.

05/16/2022

Plaintiffs do not contest that HB 2 satisfies the controlling dual mandate test as outlined by the Kentucky Supreme Court. And, as explained, the only conceivable way for Plaintiffs to succeed on their Section 33 claim is for the Kentucky Supreme Court to change the dual mandate test, a test that it has reaffirmed many times. So Count II of Plaintiffs' Complaint must fail. Plaintiffs should not be bothered by such a result considering that neither the Kentucky Democratic Party nor its legislative caucus ever took the view of Section 33 they do now when they were in charge of apportionment in Kentucky. VR 4-5-2022 at 4:33:20-44:40.

C. What this means for Plaintiffs' Section 6 claim.

To be clear, Plaintiffs do not read Section 6 to completely bar the consideration of partisan interests in apportionment. Instead, Plaintiffs only view Section 6 as prohibiting the "extreme" or "excessive" consideration of partisan interests in apportionment. Compl. ¶¶ 94–97. With this articulation of their Section 6 claim, Plaintiffs seemingly acknowledge the intent of the Kentucky Constitution's Framers to structurally place apportionment in the hands of the General Assembly. See infra Section II.A.2. But Plaintiffs have failed to prove that HB 2 and SB 3 come even close to constituting "extreme partisan gerrymanders." VR 4-6-2022 at 3:40:36-41:34, VR 4-5-2022 at 5:16:35–17:48 (PlanScore predicting that HB 2 would yield 80 Republican seats in the House and that HB 191 would yield 76 Republican seats in the House);

05/16/2022

Filed

VR 4-5-2022 at 1:40:55-41:20, 3:21:22-22:24 (Imai's maps generated producing 76 districts that should expect a democratic vote share at least below 49%); VR 4-5-2022 at 1:41:20-42:40, 3:24:00-25:20 (Imai's maps yielding on average a 43% Democratic vote share for the district containing Franklin County and an expected five-to-one Republican-to-Democrat Congressional seat vote share).

D. What this means for Plaintiffs' Equal Protection claim.

"Unless a classification requires some form of heightened review because it jeopardizes the exercise of a fundamental right or categorizes on the basis of an inherently suspect characteristic, the equal protection clause of the federal constitution requires only that the classification rationally further a legitimate state interest." Commonwealth v. Howard, 969 S.W.2d 700, 703 (Ky. 1998); see also id. at 704 ("The standards for legislative classification under the state constitution are the same as those under the Fourteenth Amendment to the federal constitution and a single standard can be applied to both the state and federal constitutions."). Plaintiffs try to invoke some sort of heightened scrutiny by attempting to frame the issue as a vote-dilution claim where voters have been classified based on Republican and Democratic Party affiliation.

But a classification based on membership in one of the two major political parties in America, at best, invokes rational basis review. Harper, 868 S.E.2d at 586 (Newby, C.J., dissenting) ("Classification based upon affiliation with one of the two major political parties in the United States . . . does not trigger heightened scrutiny because neither party has historically been relegated to a position of political

05/16/2022

powerlessness."). Similarly, "[a]llegations of partisan gerrymandering likewise do not trigger heightened scrutiny because the practice of partisan gerrymandering alone does not constitute 'an infringement of the fundamental right." Id. The Kentucky Constitution and the Kentucky Court of Justice's interpretation of it were never meant to "vindicat[e] generalized partisan preferences," but rather "to vindicate the individual rights of the people appearing before" the courts. Gill, 138 S. Ct. at 1933; see also Mann, 445 S.W.2d at 858 ("The Kentucky Constitution makes no reference to any political party."); Stiglitz, 40 S.W.2d at 321 ("The Constitution is not concerned with election returns, but contemplates equal representation based upon population and territory."). So, at most, rational basis review would apply here if the Court even deemed Plaintiffs' equal protection challenge justiciable. See Steven Lee Enters. v. Varney, 36 S.W.3d 391, 395 (Ky. 2000) (describing the onerous burden challengers face in successfully "negat[ing] every conceivable basis which might support" the rationality of a challenged classification (citation omitted)).

HB 2 does not split precincts. ²⁹ Contrast this with HB 191, the only alternative apportionment plan Plaintiffs have proffered, which splits 24 precincts. Exhibit 10

²⁹ Viewing HB 2 on Dave's Redistricting reveals this fact. By going to the "Analyze" https://davesredistricting.org/maps#viewmap::8eed4db7-46cd-4e09-a179c0a7e821a963, and scrolling all the way to the bottom of the page, the analysis of HB 2 notes that just a single precinct is split. But this is an error. Upon going back to the "Map" Tab, pulling the "Tools" dropdown bar at the top center of the map screen, and clicking "Find Precinct Splits," it is revealed that what Dave's thinks is a split precinct in District 69 is a glitch in the program. Once this glitch is revealed, it is clear that HB 2 splits no precincts. Contrast this with HB 191's splitting of 24 https://davesredistricting.org/maps#ratings::4db76010-8b41-4dd1-87b0precincts. ee2ed6718fd2 (click the "Analyze" Tab and scroll to the bottom of the page).

05/16/2022

(bottom of the "Analyze" tab on HB 191's Dave's Redistricting page, available at https://davesredistricting.org/maps#ratings::4db76010-8b41-4dd1-87b0-

ee2ed6718fd2). Indeed, Hieneman acknowledged that the General Assembly was entitled to utilize the "mapmaking principle" of not splitting precincts. VR 4-5-2022 5:20:42-21:05.

SB 3 preserves as much as possible the historical configuration of the Commonwealth's Congressional districts. VR 4-7-2022 at 10:25:06-27:06, 10:39:40-42:32, 10:54:38-58:02 (Commonwealth's expert Sean Trende explaining how SB 3 tracks historical progression of Kentucky's Congressional Commonwealth's Exhibit 30 at 7–14, 38–41 (same). Some courts prefer preserving the historical configuration of voting districts. See Johnson, 967 N.W.2d at 488–92 (discussing and adopting the "least change" doctrine). Moreover, on balance, SB 3 favors compactness. Voss noted that "every other Kentucky congressional district becomes more compact under the enacted plan than it was during the last decade[.]" See Commonwealth's Exhibit at 6 & Table 2. SB 3 also only deviates in population from district-to-district by one person, a goal Kentucky map drawers have strived to attain in at least the last three rounds of redistricting. See Commonwealth's Exhibit (Tab 12, SB3 1 population statistics; https://apps.legislature.ky.gov/record/12RS/hb302/RS.pdf (2012)congressional redistricting HB Plan statistics); and 2001 Statistics, https://apps.legislature.ky.gov/record/02rs/HB1.htm). Notably, Plaintiffs failed to proffer any alternative Congressional plan, let alone a comparable one, as the

05/16/2022

districts in Imai's maps deviate by as much as 700 to 800 people. VR 4-5-2022 at 11:50:26-52:50; see Evenwel, 578 U.S. at 59 ("States must draw congressional" districts with populations as close to perfect equality as possible.").

These reasons, at the very least, would also satisfy the rational basis test that would apply here if the Court deemed Plaintiffs' equal protection claim justiciable. So even if a Kentucky court is so inclined to find that partisan gerrymandering claims are justiciable under an equal protection theory, something never before done, Plaintiffs have not made the requisite showing on this record.

Ε. What this means for Plaintiffs' Section 1 claim.

As previously explained, there are simply no judicially manageable standards by which to adjudicate a Section 1 partisan gerrymandering claim. But there are also other reasons why Plaintiffs' Section 1 claim fails.

The obvious reason for the failure of Plaintiffs' Section 1 theory is that under HB 2 and SB 3, "there are no restrictions on speech, association, or any other First Amendment activities in the districting plans at issue. The plaintiffs are free to engage in those activities no matter what the effect of a plan may be on their district." Rucho, 139 S. Ct. at 2504; Sorrell v. IMS Health Inc., 564 U.S. 552, 582 (2011) ("[T]he First Amendment imposes tight constraints upon government efforts to restrict" First Amendment activities. (emphasis added)); Harper, 868 S.E.2d at 588 (Newby, C.J., dissenting) ("The right to free speech is violated when 'restrictions are placed on the espousal of a particular viewpoint." (emphasis added)). "Nothing about the shape of a district infringes anyone's ability to speak, publish, assemble, or petition. Even after

05/16/2022

the most severe partisan gerrymanders, citizens remain free to 'run for office, express their political views, endorse and campaign for their favorite candidates, vote, and otherwise influence the political process through their expression." Johnson, 967 N.W.2d at 487.

What Plaintiffs really "desire [are] districts drawn in a manner ensuring their political speech will find a receptive audience[.]" Id. But "[t]he first amendment's protection of the freedom of association and of the rights to run for office, have one's name on the ballot, and present one's views to the electorate do not also include entitlement to success in those endeavors. The carefully guarded right to expression does not carry with it any right to be listened to, believed or supported in one's views." Id. (citation omitted). In other words, "[a]ssociational rights guarantee the freedom to participate in the political process; they do not guarantee a favorable outcome. As the United States Supreme Court has explained, '[n]one of our cases establishes an individual's right to have a 'fair shot' at winning.' Nor does the constitution." Id. (citations omitted); Commonwealth v. Ashcraft, 691 S.W.2d 229, 232 (Ky. App. 1985) ("[T]he First Amendment does not guarantee the right to communicate one's views at all times and places or in any manner that may be desired." (citing Heffron v. Int. Society For Krishna Consciousness, 452 U.S. 640 (1981))).

Plaintiffs' purported Section 1 retaliation claim fails for the same reasons. See Thaddeus-X v. Blatter, 175 F.3d 378, 394 (6th Cir. 1999) (noting that one of the elements of a First Amendment retaliation claim is that the complained-of action "would deter a person of ordinary firmness from continuing to engage in that

05/16/2022

conduct"); Harper, 868 S.E.2d at 588 ("[I]t is apparent that a person of ordinary firmness would not refrain from expressing a political view out of fear that the General Assembly will place his residence in a district that will likely elect a member of the opposing party.").

Plaintiffs cannot use Section 1 to make up for their inability to translate their desired policy preferences or political aspirations into political power. VR 4-5-2022 at 4:51:46-58:20. When laws, like HB 2 and SB 3, do nothing to prevent a challenger from exercising his or her Section 1 rights to the fullest extent possible, there is no Section 1 claim. Section 1 is not concerned with forcing messages upon an unreceptive audience.

F. What this means for Plaintiffs' Section 2 claim.

As previously noted, Section 2 is simply not implicated when the General Assembly exercises its duly authorized constitutional discretion to apportion representation. See Goodin, 436 S.W.3d at 518–19. But even if the Court were to look past this discretion, HB 2 and SB 3 are "rationally connected to [the General Assembly's power to act." Id. at 519. As mentioned, HB 2 reflects the General Assembly's determination to avoid splitting precincts, and SB 3 reflects that body's determination to preserve as much as possible the historical configuration of the Commonwealth's Congressional districts. VR 4-7-2022 at 10:25:06-27:06, 10:39:40-42:32, 10:54:38–58:02. Plaintiffs simply have not shown Section 2 arbitrariness in the General Assembly's exercise of its duly authorized constitutional discretion in creating HB 2 and SB 3.

The Commonwealth saw a major shift in the makeup of its policymakers over just four short years, all under an apportionment plan enacted when the Democrats controlled both the House and the Governor's office. Members of the KDP held 53 House seats before the 2016 elections, but only 25 after the 2020 elections. No one claims this was due to gerrymandering. From all appearances it was due to changing voter preferences. But Plaintiffs would have this Court countermand any such natural shifting by first announcing and then entrenching a right to political power for whichever of the two major political parties in the Commonwealth is the minority. The judiciary vindicates the rights of Kentuckians, not political parties. The Court should not stray from that principle now.

IV. There is no real opposition to the Commonwealth's cross-claim.

No party in this case has disputed that the 2013 State House and 2012 Congressional apportionment plans are now unconstitutionally malapportioned. See generally Commonwealth's Mot. TI & PI, filed on Feb. 4, 2022; Commonwealth's Resp. Pls.' Mot. Dismiss, filed on Apr. 4, 2022. All of the relevant record evidence was admitted by stipulation. See Commonwealth's Exhibit 1 (binder). This Court should therefore award the Commonwealth judgment on its cross-claim and permanently enjoin the use of those maps in any future election. In support of its motion for judgment on its cross-claim and counterclaim and permanent injunctive relief on its cross-claim, the Commonwealth incorporates by reference in its entirety its previously filed Motion for Temporary and Permanent Injunction.

BRF: 000071 of 000072

CONCLUSION

The Commonwealth is entitled to judgment in its favor on all of Plaintiffs' claims and on the Commonwealth's cross-claim. The Court should dismiss Plaintiffs' claims with prejudice and award the Commonwealth costs. CR 54.04.

Respectfully submitted,

Daniel Cameron ATTORNEY GENERAL

/s/ Alexander Magera
Victor B. Maddox (No. 43095)
Heather L. Becker (No. 94360)
Alexander Y. Magera (No. 97708)
Office of the Attorney General
700 Capital Avenue, Suite 118
Frankfort, Kentucky 40601
Phone: (502) 696-5300
Victor.Maddox@ky.gov
Heather.Becker@ky.gov
Alexander.Magera@ky.gov

Counsel for the Commonwealth of Kentucky

3RF: 000072 of 000072

CERTIFICATE OF SERVICE

I certify that on May 16, 2022, a copy of the above was filed electronically with the Court and served through the Court's electronic filing system on counsel of record:

Michael P. Abate Casey L. Hinkle William R. Adams KAPLAN JOHNSON ABATE & BIRD LLP710 W. Main St., 4th Floor Louisville, Kentucky 40202 mabate@kaplanjohnsonlaw.com chinkle@kaplanjohnsonlaw.com radams@kaplanjohnsonlaw.com

Counsel for Plaintiffs

Taylor Brown General Counsel Kentucky State Board of Elections 140 Walnut Street Frankfort, Kentucky 40601 TaylorA.Brown@ky.gov Counsel for Kentucky State Board of *Elections*

Michael G. Adams Jennifer Scutchfield Michael R. Wilson Office of the Secretary of State 700 Capital Avenue State Capitol, Suite 152 Frankfort, Kentucky 40601 sos.secretary@ky.gov jscutchfield@ky.gov michael.wilson@ky.gov

Bridget M. Bush R. Kent Westberry Hunter Rommelman Landrum & Shouse LLP 220 W. Main Street, Suite 1900 Louisville, Kentucky 40202-1395 bbush@landrumshouse.com kwestberry@landrumshouse.com hrommelman@landrumshouse.com

Counsel for Kentucky Secretary of State Michael Adams

/s/ Alexander Magera Counsel for the Commonwealth of Kentucky Amy Feldman, Franklin Circuit Clerk

7707/91/90

77-CI-00047

Filed

48A67362-5797-4699-AB11-E136BF2C53FF: 000073 of 000530



IN HOUSE

REGULAR SESSION 1996

HOUSE BILL NO. 164

TUESDAY, JANUARY 2, 1996

Rep. Danny R. Ford introduced the following bill which was ordered to be printed.

Filed

22-CI-00047

05/16/2022

Amy Feldman, Franklin Circuit Clerk

48A67362-5797-4699-AB11-E136BF2C53FF: 000075 of 000530

EXH: 000003 of 000384

AN ACT relating to representative districts and declaring an emergency.

Be it enacted by the General Assembly of the Commonwealth of Kentucky:

	•			* *	•	•	
1				Plan H1081333			
2	SECTION	1.	KRS 5.	201 IS REPEALED AN	D REENACTE	D TO	READ AS
3	FOLLOWS:						
4	The First Repre	sen	tative Dist	rict shall consist of the fo	llowing territo	ry:	
5						CENSUS	
6	COUNTY		PREC SEC	T NAME	TRACT	BLCK	SECT
7	CARLISLE						
8	<u>FULTON</u>						
9	GRAVES		18				
10	GRAVES		101	WATER VALLEY			
11	GRAVES		102	PILOT OAK			
12	GRAVES		1102	PILOT OAK	0204	156	0202
13	GRAVES		1102	PILOT OAK	0204	157	0302
14	GRAVES		1102	PILOT OAK	0204	307	0201
15	GRAVES		4102	PILOT OAK	0204	315	0201
16	GRAVES		1102	PILOT OAK	0204	316	<u>0201</u>
17	GRAVES		4102	PILOT OAK	0204	399	
18	GRAVES		4102	PILOT OAK	0205	232	_0201
19	GRAVES		4102	PILOT OAK	0205	301	
20	GRAVES		4102	PILOT OAK	0205	302	
21	GRAVES		4102	PILOT OAK	0205	<u> 303</u>	
22	GRAVES		4102	PILOT OAK	0205	308	0202
23	GRAVES	4	A102	PILOT OAK	0205	310	
24	GRAVES	88	4102	PILOT OAK	0205	<u>311</u>	
25	GRAVES		4102	PILOT OAK	0205	312	

22-CI-00047

05/16/2022

ApageFeld 19821, Franklin Circuit Clerk

22-CI-00047

1	GRAVES	A102	PILOT OAK	0205 313	
2	GRAVES	A102	PILOT OAK	0205 314	
3	GRAVES	A102	PILOT OAK	0205 315	
4	GRAVES	A102	PILOT OAK	0205 320	
5	GRAVES	A102	PILOT OAK	0205 321	
6	GRAVES	A102	PILOT OAK	0205 322	
7	GRAVES	A102	PILOT OAK	0205 323	
8	GRAVES	A102	PILOT OAK	0205 324	
9	GRAVES	A102	PILOT OAK	0205 325	
10	GRAVES	_A102	PILOT OAK	0205 326	
11	GRAVES	A102	PILOT OAK	0205 327	
12	GRAVES	A102	PILOT OAK	0205 328	
13	GRAVES	A102	PILOT OAK	0205 329	
14	GRAVES	A102	PILOT OAK	0205 330	
15	<u>GRAVES</u>	A102	PILOT OAK	0205 331	
16	GRAVES	A102	PILOT OAK	0205 332	
17	GRAVES	A102	PILOT OAK	0205 333	
18	GRAVES	A102	PILOT OAK	0205 334	
19	GRAVES	A102	PILOT OAK	0205 335	
20	GRAVES	A102	PILOT OAK	0205 336	
21	GRAVES	A102	PILOT OAK	0205 337	
22	GRAVES	A102	PILOT OAK	0205 338	
23	GRAVES	A102	PILOT OAK	0205 339	
24	GRAVES	A102	PILOT OAK	0205 340	
25	GRAVES	A102	PILOT OAK	0205 399	
26	GRAVES	A102	PILOT OAK	0205 406 02	202
20	GRAVES	A102	PILOT OAK	0205 410 03	102
21	UKA FES				

- 1	-
- 4	-
	c
	LC
	7
	$\overline{}$
	ē
- 1	ë
- 1	М
- 1	4
- 1	C
- 1	7 of 000530
- 1	~
- 1	ы
	_
	c
	$\overline{}$
	\succeq
	c
	· 000077
- 6	
- 1	-
- 1	1 :
- 1	2
- 1	ш
- 1	CC.
	mili L
	-F136RF2C58FF
	0
	_
	\sim
	Ľι
- 1	-
- 8	α
- 1	00
- 1	9
- 1	c
- 1	-
- 4	÷
	щ
	$\overline{}$
	÷
	ù
- 0	丝
- 1	1
-1	٦
1	4
- 4	O
- 1	0
- 6	7-4699
_	9
	◁
	, í
	~
	G
-	7362-5797
- 6	1
- 8	LC.
- 8	
- 1	0
- 1	ec
- 8	9
- "	£e.
	~
	10
	٧
	◂
_	ñ
- 8	×
- 5	48A67362-579
-6	

	-	L
	9	
	G	þ
	۶	2
	5	5
	÷	
	_	
	4	P
	5	5
	9	2
6	۶	
	7	
	ī	
	5	2

1	GRAVES	A102	PILOT OAK	0205	410	<u>0303</u>
2	GRAVES	_A102	PILOT OAK	0205	411	
3	GRAVES	A102	PILOT OAK	0205	412	0202
4	GRAVES	A102	PILOT OAK	0205	422	0202
5	GRAVES	A102	PILOT OAK	0205	<u>423</u>	
6	GRAVES	A102	PILOT OAK	0205	<u>424</u>	
7	GRAVES	A102	PILOT OAK	0205	<u>425</u>	
8	GRAVES	A102	PILOT OAK	0205	426	
9	GRAVES	A102	PILOT OAK	0205	427	
10	GRAVES	A102	PILOT OAK	0205	<u>428</u>	
11	GRAVES	A102	PILOT OAK	0205	429	0202
12	GRAVES	B103	_CUBA			
13	GRAVES	B103	CUBA	0204	157	0303
14	GRAVES	B103	CUBA	0204	159	0303
15	GRAVES	B103	CUBA	0204	160	
16	GRAVES	B103	CUBA	0204	<u> 305</u>	
17	GRAVES	B103_	CUBA	0204	306	
18	GRAVES	B103	CUBA	0204	307	0202
19	GRAVES	B103	CUBA	0204	315_	0202
20	GRAVES	B103	CUBA	0204	316	0202
21	GRAVES	C101	WEST WINGO			
22	GRAVES	C102	EAST WINGO			
23	GRAVES	C103	PRYORSBURG			
24	GRAVES	D101	SEDALIA			
		D101	SEDALIA	0204_	105	
25	GRAVES	D101	SEDALIA	0204	112	
26	GRAVES			0204	158	0202
27	GRAVES	D101	SEDALIA	UAUT	Class	

Amy Feldman, Franklin Circuit Clerk

SEDALIA 0204 159 0302 D101 **GRAVES** 1 GRAVES **TORIAN** 2 D102 0202 351C 0202 D102 **TORIAN** 3 **GRAVES** 0203 422B **TORIAN** 4 **GRAVES** D102 0203 425 D102 **TORIAN** 5 **GRAVES** 0203 504B **TORIAN** 6 **GRAVES** D102 D102 **TORIAN** 0203 *507* 7 **GRAVES** 508 **TORIAN** 0203 D102 8 **GRAVES TORIAN** 0203 516 D102 9 **GRAVES** 0203 517 **TORIAN** D102 10 **GRAVES** 0203 532 D102 TORIAN **GRAVES** 11 0203 533 D102 <u>TORIAN</u> 12 **GRAVES** 0203 534 **TORIAN** 13 **GRAVES** D102 0203 535 D102 **TORIAN** 14 **GRAVES TORIAN** 0203 *599* D102 15 **GRAVES** 0203 599 **TORIAN** D102 16 **GRAVES** FIRE STATION NO. 2 E101 **GRAVES** 17 KENNEDY TOBACCO WHSE **GRAVES** EI02 18 AMERICAN LEGION BLDG E103 19 GRAVES <u>FIRE STATION NO. 3</u> E104 **GRAVES** 20 CHAMBER OF COMMERCE E105 **GRAVES** 21 E106 FANCY FARM **GRAVES** 22 0201 0206 101 FANCY FARM E106 23 GRAVES 0206 102 FANCY FARM E106 24 **GRAVES** 0206 103 FANCY FARM E106 25 GRAVES 104 FANCY FARM 0206 E106 26 **GRAVES**

105

0206

GRAVES

E106

FANCY FARM

27

1	GRAVES	E106	FANCY FARM	0206 106	
2	GRAVES	E106	FANCY FARM	0206 107	
3	GRAVES	E106	FANCY FARM	0206 108	
4	GRAVES	E106	FANCY FARM	0206 109	
5	GRAVES	E106	FANCY FARM	0206 110	
6	GRAVES	E106	FANCY FARM	0206 111	
7	GRAVES	E106	FANCY FARM	0206 112	
8	GRAVES	E106	FANCY FARM	0206 113	
9	GRAVES	E106	FANCY FARM	0206 114	
10	GRAVES	E106	FANCY FARM	0206 115	
11	GRAVES	E106	FANCY FARM	0206 116	
12	GRAVES	E106	FANCY FARM	0206 117	
13	GRAVES	E106	FANCY FARM	0206 118	
14	GRAVES	E106	FANCY FARM	0206 119	0201
15	GRAVES	E106	FANCY FARM	0206 120	
16	GRAVES	E106	FANCY FARM	0206 121	
17	GRAVES	E106_	FANCY FARM	0206 122	
18	GRAVES	E106	FANCY FARM	0206 123	
19	GRAVES	E106	FANCY FARM	0206 124	
20	GRAVES	E106	FANCY FARM	0206 125	0201
21	GRAVES	E106	FANCY FARM	0206 126	
22	GRAVES	E106	FANCY FARM	0206 127	
23	GRAVES	E106	FANCY FARM	0206 128	0201
24	GRAVES	E106	FANCY FARM	0206 129	0201
25	GRAVES	E106	FANCY FARM	0206 130	0201
26	GRAVES	E106	FANCY FARM	0206 136	
27	GRAVES	E106	FANCY FARM	0206 137	

1	GRAVES	E106	FANCY FARM	0206 138	0202
2	GRAVES	E106	FANCY FARM	0206 199	2
3	GRAVES	E106	FANCY FARM	0206 199	0201
4	GRAVES	E106	FANCY FARM	0207410	0202
5	GRAVES	E106	FANCY FARM	0207 411	0201
6	GRAVES	E106	FANCY FARM	0207 412	
7	GRAVES	E106	FANCY FARM	0207413	2
8	GRAVES	E106	FANCY FARM	0207 428	0201
9	GRAVES	E106	FANCY FARM	0207 425	2
10	GRAVES	E106	FANCY FARM	0207 43	L
11	GRAVES	E106	FANCY FARM	0207 432	2
12	GRAVES	E106	FANCY FARM	0207 433	Ę
13	GRAVES	E106	FANCY FARM	0207 434	£
14	<u>GRAVES</u>	E106	FANCY FARM	0207 43:	<u> </u>
15	GRAVES	E106	FANCY FARM	0207 43	<u> </u>
16	GRAVES	E106	FANCY FARM	0207 43	Z
17	GRAVES	E106	FANCY FARM	0207 43	<u> </u>
18	GRAVES	E107	SULLIVANS		
19	GRAVES	E107	SULLIVANS	0201 40.	3 0201
20	GRAVES	E107	SULLIVANS	0201 40	0201
21	GRAVES	E107	SULLIVANS	0201 40	<u>5</u>
22	GRAVES	E107	SULLIVANS	0201 40	<u>é</u>
23	GRAVES	E107	SULLIVANS	0201 40	Z
24	GRAVES	E107_	SULLIVANS	0201 40	<u>8 0303</u>
25	GRAVES	E107	SULLIVANS	0201 40	9 0202
26	GRAVES	E107	SULLIVANS	0201 41	0 0202
27	GRAVES	E107	SULLIVANS	0201 41	1B 0201
21	UNATED	LAVI			

ı	GRAVES	E107	SULLIVANS	0201	<u>412</u>	
2	GRAVES	E107	SULLIVANS	0201	<u>413</u>	
3	GRAVES	E107	SULLIVANS	0201	414	
4	GRAVES	E107	SULLIVANS	0201	415C	0302
5	GRAVES	E107	SULLIVANS	0207	323	
6	GRAVES	E107	SULLIVANS	0207	428	0202
7	GRAVES	E107	SULLIVANS	0207	438	0302
8	GRAVES	E107	SULLIVANS	0207	439	
9	GRAVES	E107	SULLIVANS	0207	440	0201
10	GRAVES	E107	SULLIVANS	0207	443	0202
11	GRAVES	E107	SULLIVANS	0207	<u> 499</u>	
12	GRAVES	E107	SULLIVANS	0207	499	
13	GRAVES	E107	SULLIVANS	0207	499	
14	GRAVES	E108	NICHOLS			
15	GRAVES	F101	COURT HOUSE			
16	GRAVES	F102	212 E. WALNUT			
17	GRAVES	F103	CITY HALL			
18	GRAVES	F104	CASTLEMAN TIRE			
19	GRAVES	F105	WEST KY WHSLE ELECT CO			
20	GRAVES	F106	<i>MURPHEY</i>			
21	GRAVES	F106	MURPHEY	0201	201C	0202
22	GRAVES	F106	MURPHEY	0201	202	
23	GRAVES	F106	MURPHEY	0201	203	
24	GRAVES	F106	MURPHEY	0201	204B	
25	GRAVES	F106	MURPHEY	0201	205B	
26	GRAVES	F106	MURPHEY	0201	206	
27	GRAVES	F106	MURPHEY	0201		
21	YMYES	FAUU	MON MEL	VAVA		

1	GRAVES	F106	MURPHEY	0201	222B	
2	GRAVES	F106	MURPHEY	0201	223	
3	GRAVES	F106	MURPHEY	0201	403	0202
4	GRAVES	F106	MURPHEY	0201	404	0202
5	GRAVES	F106	MURPHEY	0201	415C	0303
6	GRAVES	F106	MURPHEY	0201	418	
7	GRAVES	F106	MURPHEY	0201	422	
8	GRAVES	G101	LOWES			
9	GRAVES	G101	LOWES	0207	410	0201
10	GRAVES	G101	LOWES	0207	411	0202
11	<u>HICKMAN</u>					
12	SECTION	1 2. KRS :	5.202 IS REPEALED AN	D REENACTI	ED TO	READ AS
13	FOLLOWS:					
14	The Second Re	presentative .	District shall consist of the	e following terr	itory:	
14 15	The Second Re	presentative .	District shall consist of the		<u>itory:</u> -CENSU:	<u>S</u>
	The Second Re		District shall consist of the			
15					-CENSU	
15 16	COUNTY				-CENSU	
15 16 17	COUNTY BALLARD				-CENSU	
15 16 17 18	COUNTY BALLARD MCCRACKEN	PREC SE	ECT NAME		-CENSU	
15 16 17 18 19	COUNTY BALLARD MCCRACKEN MCCRACKEN	PREC SE	REIDLAND#1		-CENSU	
15 16 17 18 19 20	COUNTY BALLARD MCCRACKEN MCCRACKEN MCCRACKEN	PREC SE	REIDLAND #1 REIDLAND #2		-CENSU	
15 16 17 18 19 20 21 22	COUNTY BALLARD MCCRACKEN MCCRACKEN MCCRACKEN MCCRACKEN	PREC SE	REIDLAND #1 REIDLAND #2 CLARKS RIVER		-CENSU	
15 16 17 18 19 20 21	COUNTY BALLARD MCCRACKEN MCCRACKEN MCCRACKEN MCCRACKEN MCCRACKEN MCCRACKEN		REIDLAND #1 REIDLAND #2 CLARKS RIVER HOVEKAMP	TRACT	-CENSU:	
15 16 17 18 19 20 21 22 23 24	COUNTY BALLARD MCCRACKEN MCCRACKEN MCCRACKEN MCCRACKEN MCCRACKEN MCCRACKEN MCCRACKEN	A112 A113 A114 A116 A116	REIDLAND #1 REIDLAND #2 CLARKS RIVER HOVEKAMP		BLCK 236B	
15 16 17 18 19 20 21 22 23 24 25	COUNTY BALLARD MCCRACKEN MCCRACKEN MCCRACKEN MCCRACKEN MCCRACKEN MCCRACKEN MCCRACKEN MCCRACKEN	A112 A113 A114 A116 A116	REIDLAND #1 REIDLAND #2 CLARKS RIVER HOVEKAMP HOVEKAMP	0306 0306	BLCK 236B 238C	
15 16 17 18 19 20 21 22 23 24	COUNTY BALLARD MCCRACKEN MCCRACKEN MCCRACKEN MCCRACKEN MCCRACKEN MCCRACKEN MCCRACKEN	A112 A113 A114 A116 A116 A116	REIDLAND #1 REIDLAND #2 CLARKS RIVER HOVEKAMP HOVEKAMP HOVEKAMP HOVEKAMP	0306 0306	236B 238C 239	

1	MCCRACKEN	A116	HOVEKAMP	0306 299
2	MCCRACKEN	A116	HOVEKAMP	0310 417
3	MCCRACKEN	A116	HOVEKAMP	0310418
4	<u>MCCRACKEN</u>	A116	<u>HOVEKAMP</u>	<u>0310 419</u>
5	MCCRACKEN	A116	HOVEKAMP	0310 420
6	MCCRACKEN	A116	HOVEKAMP	0310 421
7	MCCRACKEN	A116	HOVEKAMP	0310 422
8	MCCRACKEN	Al16	HOVEKAMP	0310 423
9	MCCRACKEN	AII6	HOVEKAMP	0310 424
10	MCCRACKEN	All6	HOVEKAMP	0310 425
11	MCCRACKEN	A116	HOVEKAMP	0310 426
12	MCCRACKEN	A116	HOVEKAMP	0310 427
13	MCCRACKEN	A116	HOVEKAMP	0310 428
14	MCCRACKEN	AII6	HOVEKAMP	0310 429
15	MCCRACKEN	A116	HOVEKAMP	0310 430
16	MCCRACKEN	A116	HOVEKAMP	0310 43 <u>1</u>
17	MCCRACKEN	A116	HOVEKAMP	0310 432
18	MCCRACKEN	AII6	HOVEKAMP	0310 433
19	MCCRACKEN	A116	HOVEKAMP	0310 43 <u>5</u>
20	MCCRACKEN	AII6	HOVEKAMP	0310 436
21	MCCRACKEN	A116	HOVEKAMP	0310 437 0202
22	MCCRACKEN	A116	HOVEKAMP	0310 45 <u>6</u>
23	MCCRACKEN	A116	HOVEKAMP	0310 457
24	MCCRACKEN	AII7	OAKS STATION	•
25	<u>MCCRACKEN</u>	A117	OAKS STATION	0310 40 <u>5</u>
26	MCCRACKEN	A117	OAKS STATION	0310 415
27	MCCRACKEN	A117	OAKS STATION	0310 416

1	MCCRACKEN	_A117	OAKS STATION	0310 437	<u>9201</u>
2	MCCRACKEN	AII7	OAKS STATION	<u>0310 438</u>	
3	MCCRACKEN	A117	OAKS STATION	0310 439	
4	MCCRACKEN_	_AU7	OAKS STATION	0310 440	
5	MCCRACKEN	A117	OAKS STATION	0310 441	
6	MCCRACKEN	AU7	OAKS STATION	0310 442	
7	MCCRACKEN	A117	OAKS STATION	0310 443	
8	MCCRACKEN	_AU7	OAKS STATION	0310 444	
9	MCCRACKEN	A117	OAKS STATION	0310 445	
10	MCCRACKEN	AII7	OAKS STATION	0310 446	
11	MCCRACKEN	A117	OAKS STATION	<u>0310 447</u>	
12	MCCRACKEN	A117	OAKS STATION	<u>0310 449</u>	
13	MCCRACKEN	A117	OAKS STATION	0310 450	
14	MCCRACKEN	A117	OAKS STATION	<u>0310 451</u>	
15	MCCRACKEN_	<u> </u>	OAKS STATION	0310 452	
16	MCCRACKEN_	A117	OAKS STATION	0310 453	
17	MCCRACKEN	<u> </u>	OAKS STATION	0310 454	
18	MCCRACKEN	A117	OAKS STATION	<u>0310 455</u>	
19	MCCRACKEN	A117	OAKS STATION	0310 458	
20	MCCRACKEN	_A117_	OAKS STATION	0310 459	
21	MCCRACKEN_	A117	OAKS STATION	0310 499	
22	MCCRACKEN	A117	OAKS STATION	<u>0310 499</u>	
23	MCCRACKEN	A117	OAKS STATION	0312 113	
24	MCCRACKEN	AII7	OAKS STATION	0312 114	0202
25	MCCRACKEN	AII7	OAKS STATION	0312 115	
26	MCCRACKEN_	<u> </u>	OAKS STATION	0312 116	
27	MCCRACKEN	A117	OAKS STATION	0312 118	

1	MCCRACKEN	A117	OAKS STATION	0312	119
2	<u>MCCRACKEN</u>	A117	OAKS STATION	0312	120
3	MCCRACKEN	AU7	OAKS STATION	0312	121
4	MCCRACKEN	A117	OAKS STATION	0312	122
5	MCCRACKEN	A117	OAKS STATION	0312	123
6	MCCRACKEN	AU7	OAKS STATION	0312	124
7	MCCRACKEN	A117	OAKS STATION	0312	125
8	MCCRACKEN	A117	OAKS STATION	0312	127
9	MCCRACKEN	A117	OAKS STATION	0312	129
10	MCCRACKEN	AU7	OAKS STATION	0312	130
11	MCCRACKEN	A117	OAKS STATION	0312	131
12	MCCRACKEN	AII7	OAKS STATION	0312	132
13	<u>MCCRACKEN</u>		OAKS STATION	0312	133
14	MCCRACKEN	A117	OAKS STATION	0312	134
15	MCCRACKEN	AII7	OAKS STATION	0312	135
16	MCCRACKEN	A117	OAKS STATION	0312	136
17	MCCRACKEN	AU7	OAKS STATION	0312	137
18	<u>MCCRACKEN</u>	A117	OAKS STATION	0312	138
19	MCCRACKEN	AU7	OAKS STATION	0312	139
20	MCCRACKEN	A117	OAKS STATION	0312	140
21	MCCRACKEN	A117	OAKS STATION	0312	141
22	MCCRACKEN	AU7	OAKS STATION	0312	199
23	MCCRACKEN	All7	OAKS STATION	0312	201
24	MCCRACKEN	AUT	OAKS STATION	0312	202
25	MCCRACKEN	AU7	OAKS STATION	0312	203
26	MCCRACKEN	AU7	OAKS STATION	0312	204
27	MCCRACKEN_	AU7	OAKS STATION	0312	205

22-CI-00047

1	MCCRACKEN	B116	HENDRON #1	0306 302B
2	MCCRACKEN	B116	HENDRON #1	0306 305 B
3	MCCRACKEN	B116	HENDRON #1	0309 101
4	MCCRACKEN	B116	HENDRON #1	0309 102
5	<u>MCCRACKEN</u>	B116	HENDRON #1	0309 103
6	MCCRACKEN	B116	HENDRON #1	0309 104
7	<u>MCCRACKEN</u>	B116	HENDRON #1	0309 105
8	<u>MCCRACKEN</u>	BII6	HENDRON #1	0309 106
9	MCCRACKEN	B116	HENDRON #1	0309 107
10	MCCRACKEN	B116	HENDRON #1	0309 108
11	MCCRACKEN	B116	HENDRON #I	0309 109
12	MCCRACKEN	B116	HENDRON #1	0309 110
13	MCCRACKEN	B116	HENDRON #1	0309 111
14	MCCRACKEN	B116	HENDRON #1	0309 112
15	MCCRACKEN	B116	HENDRON #1	0309 113
16	MCCRACKEN	B116	HENDRON #1	0309 114
17	MCCRACKEN	B116	HENDRON #1	0309 115 0303
18	MCCRACKEN	B116	HENDRON #1	0309 116
19	MCCRACKEN	B116	HENDRON #1	0309 117
20	MCCRACKEN	B116	HENDRON #1	0309 118
21	MCCRACKEN	B116	HENDRON #1	0309 121
22	MCCRACKEN	B116	HENDRON #1	0309 122 0201
23	MCCRACKEN	B116	HENDRON #1	0309 124 0202
24	MCCRACKEN	B116	HENDRON #1	0309 125
25	MCCRACKEN	B116	HENDRON #1	0309 126
26	MCCRACKEN	B116	HENDRON #1	•
27			HENDRON #1	

22-CI-00047

1	MCCRACKEN	B116	HENDRON #1	0309 134	
2	MCCRACKEN	B116	HENDRON #1	0309199A	
3	MCCRACKEN	B116	HENDRON #1	0309 199B	
4	MCCRACKEN	_B116	HENDRON #I	0309 201B	
5	MCCRACKEN	B116	HENDRON #1	0309 20IC	
6	MCCRACKEN	B116	HENDRON #1	0309201D	
7	MCCRACKEN	_B116	HENDRON #1	0309 202	
8	MCCRACKEN	B116	HENDRON #1	0309 204B	
9	MCCRACKEN	B116	HENDRON #1	0309 205	
10	MCCRACKEN	B116	HENDRON #1	0309 206B	
11	MCCRACKEN		HENDRON #1	0309 206C	
12	MCCRACKEN		HENDRON #1	0309 210	
13	MCCRACKEN		HENDRON #1	0309 211	
14	MCCRACKEN		HENDRON #1	0309 212	
_	MCCRACKEN		HENDRON #1	0309 213	
15	MCCRACKEN		HENDRON #1	0309 214	
16	MCCRACKEN		HENDRON #1	0309 215	
17	MCCRACKEN		HENDRON #I	0309 216	
18			HENDRON #1	0309 <u>302B</u>	
19	MCCRACKEN		HENDRON #L	0309 410B	0201
20	MCCRACKEN	B116		0309 412	
21	MCCRACKEN	<u> </u>	HENDRON #1	0309 413	
22	MCCRACKEN	B116	HENDRON #1		
23	MCCRACKEN	B116	HENDRON #1	N -	
24	MCCRACKEN	B116	HENDRON #1	0309 415	0202
25	<u>MCCRACKEN</u>	B116	HENDRON #1	0309 416	0202
26	MCCRACKEN	B116	HENDRON #1	0313 109B	8.
27	MCCRACKEN	B116	HENDRON #1	0313	<u>0201</u>

1	MCCRACKEN	B116	HENDRON #1	0313	202	
2	MCCRACKEN	B117	HENDRON #2			
3	MCCRACKEN	B118	HARPER			
4	MCCRACKEN	B119	NEW HOPE-MELBER			
5	MCCRACKEN	B120	ROLLING HILLS			
6	MCCRACKEN	B121	LONE OAK #I			
7	MCCRACKEN	C104	CHEROKEE			
8	MCCRACKEN	C104	CHEROKEE	0313	302A	
9	MCCRACKEN	C104	CHEROKEE	0313	<u>310</u>	
10	MCCRACKEN	C104	CHEROKEE	0313	501	
11	MCCRACKEN	C104	CHEROKEE	0313	601B	0202
12	MCCRACKEN	C104	CHEROKEE	0313	604C	
13	MCCRACKEN	C104	CHEROKEE	0313_	606B	0303
14	MCCRACKEN	C104	CHEROKEE	0313	607A	
15	MCCRACKEN	C104	CHEROKEE	0313	607B	
16	MCCRACKEN	C104	CHEROKEE	0313	608	
17	MCCRACKEN	C104	CHEROKEE	0313	609	
18	MCCRACKEN	C104	CHEROKEE	0313	610	
19	MCCRACKEN	C105	LONE OAK #2			
20	MCCRACKEN	C106	<u>WILLIAMS</u>			
21	MCCRACKEN	C106	WILLIAMS	0314	201	0202
22	MCCRACKEN	C106	WILLIAMS	0314		0202
23	MCCRACKEN	C106	WILLIAMS	0314	· -	
24	MCCRACKEN	C106	WILLIAMS	0314		
	- · · ·					0202
25	MCCRACKEN	C106	WILLIAMS	0314	299	0202
26	MCCRACKEN	C108	LANG	6212	***	
27	<u>MCCRACKEN</u>	C108	LANG	<u> </u>		
	22 CT 2224E	0.513.615	Page 15 of 382 -	11 61 1	01 1	

1	MCCRACKEN	C108	LANG	0313 601B	<u>0201</u>
2	MCCRACKEN	C108	LANG	0313 602B	
3	MCCRACKEN	C108	LANG	0313 603B	
4	MCCRACKEN	C108	LANG	0313 604B	
5	MCCRACKEN	C108	LANG	0313 605B	
6	MCCRACKEN	C108	LANG	0313 606B	0301
7	MCCRACKEN	C108	LANG	0313 701B	0201
8	MCCRACKEN	C108	LANG	0313 703B	<u>0201</u>
9	MCCRACKEN	C108	LANG	0313 704	0201
10	MCCRACKEN	C110	MAXON		
11	MCCRACKEN	C110	MAXON	0314 201	0201
12	MCCRACKEN_	C110	MAXON	0314 202	
13	MCCRACKEN	C110	MAXON	0314203	
14	MCCRACKEN_	<u> </u>	MAXON	0314 204	
15	MCCRACKEN_	<u>C110</u>	MAXON	0314 205	
16	MCCRACKEN	C110_	MAXON	0314 206	
17	MCCRACKEN	C110	MAXON	0314 207	
18	MCCRACKEN	<u> </u>	MAXON	0314 208	0201
19	MCCRACKEN	C110	MAXON	0314 212	
20	MCCRACKEN	C110	MAXON	0314 213	
21	MCCRACKEN	CH0	MAXON	0314 214	
22	MCCRACKEN		MAXON	0314 215	
23	MCCRACKEN	CUO	MAXON	0314 216	
24	MCCRACKEN	C110	MAXON	0314 217	
25	MCCRACKEN	C110	MAXON	0314 223	
	MCCRACKEN	C110	MAXON	0314 224	
26	MCCRACKEN	C110	MAXON	0314 225	
27	MULRAUREN	##			

1	MCCRACKEN	<u>C110</u>	MAXON	0314 226
2	MCCRACKEN	<u>C110</u>	MAXON	0314 227
3	<u>MCCRACKEN</u>	C110	MAXON	0314 228
4	MCCRACKEN	C110	MAXON	0314 229
5	MCCRACKEN	C110	MAXON	0314 230
6	MCCRACKEN	C110	MAXON	0314 231
7	<u>MCCRACKEN</u>	C110	MAXON	0314 239
8	MCCRACKEN	C110	MAXON	0314 240
9	<u>MCCRACKEN</u>	C110	<u>MAXON</u>	0314 241
10	<u>MCCRACKEN</u>	C110	MAXON	0314 242
11	<u>MCCRACKEN</u>	<u>C110</u>	MAXON	0314 243
12	MCCRACKEN	<u>C110</u>	MAXON	0314 244
13	MCCRACKEN	C110	MAXON	0314 245
14	MCCRACKEN	C110	MAXON	0314 246
15	MCCRACKEN	C110	MAXON	0314 247
16	MCCRACKEN	C110	MAXON	0314 248
17	MCCRACKEN	C110	MAXON	0314 299
18	MCCRACKEN	C110	MAXON	0314 299
19	MCCRACKEN	C110	MAXON	0314 299
20	MCCRACKEN	C110	MAXON	0314 299 0201
21	MCCRACKEN_	C110	MAXON	0314 512
22	MCCRACKEN	C110	MAXON	0314 514
23	MCCRACKEN	C110	MAXON	0314 515
24	MCCRACKEN	C110	MAXON	0314 519
25	MCCRACKEN	C110	MAXON	0314 599
26	MCCRACKEN	C110	MAXON	0315 293
27	MCCRACKEN	C110	MAXON	0315 294

05/16/2022

1	MCCRACKEN	C110	MAXON	0315 299	
2	MCCRACKEN	C110	MAXON	0315 299	
3	MCCRACKEN	C110	MAXON	0315 301	
4	MCCRACKEN	C110	MAXON	0315 302	
5	MCCRACKEN	C110	MAXON	0315 303	
6	MCCRACKEN	C110	MAXON	0315 304	
7	MCCRACKEN	C110	MAXON	0315 305	
8	MCCRACKEN	C110	MAXON	0315 306	
9	MCCRACKEN	C110	MAXON	0315 307	
10	MCCRACKEN	C110	MAXON	0315 308	
11	MCCRACKEN	C110	MAXON	0315 309	
12	MCCRACKEN	C110	MAXON	0315 310	
13	MCCRACKEN	C110	MAXON	0315 316	
14	MCCRACKEN	C110	MAXON	0315 317 0201	
15	MCCRACKEN	C110	MAXON	0315 318	
16	MCCRACKEN_	C110	MAXON	0315 320	
17	MCCRACKEN	C110	MAXON	0315 321	
18	MCCRACKEN	C110	MAXON	0315 322	
19	MCCRACKEN	C110_	MAXON	0315 323	
20	MCCRACKEN	C110	MAXON	0315 324	
21	MCCRACKEN	<u>CH10</u>	MAXON	0315 325	
22	MCCRACKEN	C110	MAXON	0315 326	
23	MCCRACKEN	C110	MAXON	0315 327	
24	MCCRACKEN	C110	MAXON	0315 328	
25	MCCRACKEN			0315 329	
26			MAXON	0315 330	
27	MCCRACKEN		MAXON	0315 331	
21	MECHACILLI				

1	MCCRACKEN	C110	MAXON	0315	<u>332</u>
2	MCCRACKEN	C110	MAXON	0315	333
3	MCCRACKEN	C110	MAXON	0315	<u>336</u>
4	MCCRACKEN	C110	MAXON	0315	_337
5	MCCRACKEN	C110	MAXON	0315	<u>338</u>
6	MCCRACKEN	C110	MAXON	0315	<u>339</u>
7	MCCRACKEN	C110	MAXON	0315	<u>340</u>
8	MCCRACKEN	C110	MAXON	0315	<u>341</u>
9	MCCRACKEN	C110	MAXON	0315	<u>342</u>
10	MCCRACKEN	C110	MAXON	0315	<u>343</u>
11	MCCRACKEN	C110	MAXON	0315	<u>344</u>
12	MCCRACKEN	C110	MAXON	0315	<u>345</u>
13	MCCRACKEN	C110	MAXON	0315	<u>346</u>
14	MCCRACKEN	C110	MAXON	0315	347
15	MCCRACKEN	C110	MAXON	0315	399
16	MCCRACKEN	C111	MASSAC-MILAN		
17	MCCRACKEN	C112	LAMONT		
18	MCCRACKEN	C113	GRAHAMVILLE		
19	MCCRACKEN	C114	WOODVILLE		
20	MCCRACKEN	C115	RAGLAND		
21	SECTION 3	. KRS 5.20	03 IS REPEALED AND REE	ENACTI	ED TO READ AS
22	FOLLOWS:				
23	The Third Represe	entative Distr	rict shall consist of the followin	ng territi	o ry:
24					CENSUS
25	COUNTY	PREC SECT	NAME	TRACT	BLCK SECT
26	MCCRACKEN				
27	MCCRACKEN	A101	BUTLER		


05/16/2022

1	MCCRACKEN	A102	FARLEY		
2	<u>MCCRACKEN</u>	A103	SOUTH SIDE FIRE STATION		
3	MCCRACKEN	A104	UNION STATION		
4	MCCRACKEN	A105	SCHNEIDMAN	e e	
5	MCCRACKEN	A106	SOUTH SIDE COURT HOUSE		
6	MCCRACKEN	A107	BUDDE		
7	MCCRACKEN	A108	YANCEY		
8	MCCRACKEN	A109	CARLIN		
9	MCCRACKEN	A110	EMMA MORGAN		
10	MCCRACKEN	AIII	<u>OBRYAN</u>		
11	MCCRACKEN	<u> A115</u>	WOODLAWN		
12	MCCRACKEN	A116	HOVEKAMP		
13	MCCRACKEN	<u> A116</u>	HOVEKAMP	0310	101
14	MCCRACKEN	A116	HOVEKAMP	0310	102
15	MCCRACKEN	A116	HOVEKAMP	0310	103
16	MCCRACKEN	All6	HOVEKAMP	0310	104
17	MCCRACKEN	A116	HOVEKAMP	0310	105
18	MCCRACKEN	A116	HOVEKAMP	0310	106
19	MCCRACKEN	A116	HOVEKAMP	0310	107
20	MCCRACKEN	<u> </u>	HOVEKAMP	0310	108
21	MCCRACKEN	A116	HOVEKAMP	0310	109
22	MCCRACKEN	A116	HOVEKAMP	0310	110
23	MCCRACKEN	A116	HOVEKAMP	0310	111
24	MCCRACKEN	A116	HOVEKAMP	0310	112
25			HOVEKAMP		
26			HOVEKAMP		_
			HOVEKAMP		
27	MUUKAUKEN		HUTENAUIT	V9.10	- 444

05/16/2022

1	<u>MCCRACKEN</u>	A116	HOVEKAMP	0310	116
2	MCCRACKEN	A116	HOVEKAMP	0310	117
3	<u>MCCRACKEN</u>	A116	HOVEKAMP	0310	118
4	MCCRACKEN	AII6	HOVEKAMP	0310	119
5	MCCRACKEN .	All6	HOVEKAMP	0310	120
6	<u>MCCRACKEN</u>	A116	HOVEKAMP	0310	121
7	<u>MCCRACKEN</u>	A116	HOVEKAMP	0310	122
8	MCCRACKEN	A116	HOVEKAMP	0310	123
9	MCCRACKEN	A116	HOVEKAMP	0310	201
10	MCCRACKEN	AII6	HOVEKAMP	0310	202
11	<u>MCCRACKEN</u>	A116	HOVEKAMP	0310	203
12	MCCRACKEN	A116	HOVEKAMP	0310	204
13	MCCRACKEN	A116	HOVEKAMP	0310	205
14	MCCRACKEN	A116	HOVEKAMP	0310	206
15	MCCRACKEN	All6	HOVEKAMP	0310	207
16	MCCRACKEN	A116	HOVEKAMP	0310	208
17	MCCRACKEN	A116	HOVEKAMP	0310	209
18	MCCRACKEN	A116	HOVEKAMP	0310	210
19	MCCRACKEN	A116	HOVEKAMP	0310	211
20	MCCRACKEN	A116	HOVEKAMP	0310	212
21	MCCRACKEN	A116	HOVEKAMP	0310	213
22	MCCRACKEN	A116	HOVEKAMP	0310	214
23	MCCRACKEN	A116	HOVEKAMP	0310	215
24	<u>MCCRACKEN</u>	AII6	HOVEKAMP	0310	216
25	MCCRACKEN	A116	HOVEKAMP	0310	217
26	MCCRACKEN	A116	HOVEKAMP	0310	218
27	MCCRACKEN	A116	HOVEKAMP	0310	219
	<u> </u>				

1	MCCRACKEN	A116	HOVEKAMP	0310	220
2	MCCRACKEN	A116	HOVEKAMP	0310	221
3	MCCRACKEN	A116	HOVEKAMP	0310	222
4	MCCRACKEN	A116	HOVEKAMP	0310	223
5	MCCRACKEN	A116	HOVEKAMP	0310	224
6	MCCRACKEN	A116	HOVEKAMP	0310	225
7	<u>MCCRACKEN</u>	A116	HOVEKAMP	0310	226
8	MCCRACKEN	AII6	HOVEKAMP	0310	227
9	MCCRACKEN	A116	HOVEKAMP	0310	228
10	MCCRACKEN	A116	HOVEKAMP	0310	229
11	MCCRACKEN	A116	HOVEKAMP	0310	230
12	MCCRACKEN	A116	HOVEKAMP	0310	<u>231</u>
13	MCCRACKEN	A116	HOVEKAMP	0310	232
14	MCCRACKEN	A116	HOVEKAMP	0310	233
15	MCCRACKEN	A116	HOVEKAMP	0310	234
16	MCCRACKEN	A116	HOVEKAMP	0310	235
17	MCCRACKEN	A116	HOVEKAMP	0310	236
18	MCCRACKEN	All6	HOVEKAMP	0310	237
19	MCCRACKEN	A116	HOVEKAMP	0310	238
20	MCCRACKEN	A116	HOVEKAMP	0310	239
21	MCCRACKEN_	A116	HOVEKAMP	0310	240
22	MCCRACKEN	A116	HOVEKAMP	0310	<u> 301</u>
23	MCCRACKEN	A116	HOVEKAMP	0310	<u> 302</u>
24	MCCRACKEN	A116	HOVEKAMP	0310	<u>303</u>
25	MCCRACKEN	A116	HOVEKAMP	0310	<u> 304</u>
26	MCCRACKEN	A116	HOVEKAMP	0310	<u> 305</u>
27	MCCRACKEN	- A116	HOYEKAMP	0310	<u>306</u>



1	MCCRACKEN	AU7	OAKS STATION	0310	409	
2	MCCRACKEN	A117	OAKS STATION	0310	410	
3	MCCRACKEN	AU7	OAKS STATION	0310	448	
4	MCCRACKEN	A117	OAKS STATION	0310	460	
5	MCCRACKEN	<u> A117</u>	OAKS STATION	0310	461	
6	MCCRACKEN	<u> AU7</u>	OAKS STATION	0310	462	
7	MCCRACKEN	_A117	OAKS STATION	0310	463	
8	MCCRACKEN	_A117	OAKS STATION	0310	464	
9	MCCRACKEN	A117	OAKS STATION	0310	465	
10	MCCRACKEN	B101	NORTH SIDE COURT HOUSE			
11	MCCRACKEN	B102	KENNEDY			
12	MCCRACKEN	B103	SAVAGE			
13	MCCRACKEN	B104	BERNHARD #1			
14	MCCRACKEN	B105	BERNHARD #2			
15	MCCRACKEN	B106	ARCADIA			
16	MCCRACKEN	B107	CARDINAL POINT			
17	MCCRACKEN	B108	CARSON PARK			
18	MCCRACKEN	B109	AVONDALE			
19	MCCRACKEN	B110	COUNTRY CLUB			
20	MCCRACKEN	BIII	<u>REED</u>			
21	MCCRACKEN	B112	WALLACE PARK			
22	MCCRACKEN	B113	PAXTON PARK	=		
23	MCCRACKEN	B114	GOTT	_		
24	MCCRACKEN	B116 =	HENDRON #1			
25	MCCRACKEN	B116	HENDRON #1	0309	401	0201
26	MCCRACKEN	B116	HENDRON #1	0313	106	
27	MCCRACKEN	B116	HENDRON #I	0313	107	
<i>≟1</i>	THE TAXABLE PROPERTY.					

Filed

1	MCCRACKEN	B116	HENDRON #1	0313	108	
2	MCCRACKEN	B116	HENDRON #1	0313	109A	
3	MCCRACKEN	C101	HENNEBERGER			
4	MCCRACKEN	C102	GALLMAN			
5	MCCRACKEN_	C103	RIEKE			
6	MCCRACKEN_	C104	CHEROKEE			
7	MCCRACKEN	C104	CHEROKEE	0309	307	0202
8	MCCRACKEN	C104	CHEROKEE	0313	101A	0202
9	MCCRACKEN	C104	CHEROKEE	0313	102	
10	MCCRACKEN	C104	CHEROKEE	0313	103	
11	MCCRACKEN	C104	CHEROKEE	0313	104	
12	MCCRACKEN	C104	CHEROKEE	0313	105	
13	MCCRACKEN	C104	CHEROKEE	0313		0202
14	MCCRACKEN	C104	CHEROKEE	0313	_111	
15	MCCRACKEN	C104	CHEROKEE	0313	_112	
16	MCCRACKEN	C104	CHEROKEE	0313	<u>113</u>	
17	MCCRACKEN	C104	CHEROKEE	0313		
18	MCCRACKEN	C104	CHEROKEE	0313	302B	
19	MCCRACKEN	C106	<u>WILLIAMS</u>			
20	MCCRACKEN	C106	WILLIAMS	0304	201B	
21	MCCRACKEN	C106	WILLIAMS	0304	202	
22	MCCRACKEN	C106	WILLIAMS		203	
23	MCCRACKEN	C106	WILLIAMS	0304	204B	
24	MCCRACKEN	C106	WILLIAMS	0304	205B	
25	MCCRACKEN	C106	WILLIAMS	0304	206B	
26	MCCRACKEN	C106	WILLIAMS	0304		
27		C106				
41	MCCRACKEN	<u> </u>	WILLIAMS	0304	210B	

1	MCCRACKEN	C106	WILLIAMS	0304 299B 0201
2	MCCRACKEN	-	WILLIAMS	0314 101
3	MCCRACKEN		WILLIAMS	0314 102
4	MCCRACKEN	C106	WILLIAMS	0314
				0314 104
5	MCCRACKEN	C106	WILLIAMS	
6	MCCRACKEN	<u>C106</u>	WILLIAMS	0314 105A
7	MCCRACKEN	C106	WILLIAMS	0314 105B
8	MCCRACKEN	<u>C106</u>	WILLIAMS	0314
9	MCCRACKEN	C106	WILLIAMS	0314 106B
10	MCCRACKEN	C106	WILLIAMS	0314 107
11	MCCRACKEN	C106	WILLIAMS	0314 108
12	MCCRACKEN	C106	WILLIAMS	0314 109
13	MCCRACKEN	C106	WILLIAMS	0314 110
14	MCCRACKEN	C106	WILLIAMS	0314 111
15	MCCRACKEN	C106	WILLIAMS	0314 112
16	MCCRACKEN	C106	WILLIAMS	0314 113
17	MCCRACKEN	C106	WILLIAMS	0314 114
18	MCCRACKEN	C106	WILLIAMS	0314 115
19	MCCRACKEN	C106	WILLIAMS	0314 116
20	MCCRACKEN	C106	WILLIAMS	0314 117
21	MCCRACKEN	C106	WILLIAMS	0314 118
22	MCCRACKEN	C106	WILLIAMS	0314 120
23	MCCRACKEN	C106	WILLIAMS	0314 121
24	MCCRACKEN .	C106	WILLIAMS	0314 123
25	MCCRACKEN_	C106	WILLIAMS	0314 124
26	MCCRACKEN	<u>C106</u>	WILLIAMS	0314 125
27	MCCRACKEN	C106	WILLIAMS	0314 147

1	MCCRACKEN	C106	WILLIAMS	0314 199A
2	MCCRACKEN	C106	WILLIAMS	0314 199 <u>B</u>
3	MCCRACKEN	C106	WILLIAMS	0314 199C
4	MCCRACKEN	C106	WILLIAMS	0314 199D
5	MCCRACKEN	C106	WILLIAMS	0314 199E
6	MCCRACKEN	C106	WILLIAMS	0314 199F
7	MCCRACKEN	C106	WILLIAMS	0314 209
8	MCCRACKEN	C106	WILLIAMS	0314 210A
9	MCCRACKEN	C106	WILLIAMS	0314 210B
10	MCCRACKEN	C106	WILLIAMS	0314 299
11	MCCRACKEN	C107	CECIL	
12	MCCRACKEN	C108	LANG	
13	MCCRACKEN	C108	LANG	0308 320 0301
14	MCCRACKEN	C108	LANG	0308 320 0303
15	MCCRACKEN	C108	LANG	0308 32IA 020I
16	MCCRACKEN	C108	LANG	0308 417 0301
17	MCCRACKEN	C108	LANG	0308 418
18	MCCRACKEN	C108	LANG	0313 603A
19	MCCRACKEN	C108	LANG	0313 604A
20	MCCRACKEN	C108	LANG	0313 605A
21	MCCRACKEN	C108	LANG	0313 701A
22	<u>MCCRACKEN</u>	C108	LANG	0313 703A
23	MCCRACKEN	C108	LANG	0314 311
24	MCCRACKEN	C108	LANG	0314 312
25	MCCRACKEN			0314 313
26	MCCRACKEN			0314 314
27	MCCRACKEN	•		0314 315
				

1	<u>MCCRACKEN</u>	C108	LANG	0314 316
2	MCCRACKEN	C108	LANG	0314 401 0202
3	MCCRACKEN	C108	LANG	0314 403
4	MCCRACKEN	C108	LANG	0314404
5	MCCRACKEN	C108	LANG	0314 405
6	MCCRACKEN	C108	LANG	0314 406
7	MCCRACKEN	C108	LANG	0314 _407
8	MCCRACKEN	C108	LANG	0314 408
9	MCCRACKEN	C108	LANG	0314 409
0	MCCRACKEN_	C108	LANG	0314 410
1	MCCRACKEN	C108	LANG	0314 411
2	MCCRACKEN	C108	LANG	0314 412
3	MCCRACKEN	C108	LANG	0314 413
4	MCCRACKEN	C108	LANG	0314 414
5	MCCRACKEN	C108	LANG	0314 415
.6	<u>MCCRACKEN</u>	C108	LANG	0314 416
.7	MCCRACKEN_	C108	LANG	0314 417
.8	MCCRACKEN_	C108	LANG	0314 418
9	MCCRACKEN	C108	LANG	0314 419
20	MCCRACKEN	C108	LANG	0314 420
21	MCCRACKEN	C108	LANG	0314 421A
22	MCCRACKEN	C108	LANG	0314 421B
23	MCCRACKEN	C108	LANG	<u>0314 422A</u>
24	MCCRACKEN	C108	LANG	0314 422B
25	MCCRACKEN	C108	LANG	0314 520
26	MCCRACKEN	C108	LANG	0314 521
27	MCCRACKEN	C108	LANG	0314 522

1	MCCRACKEN	C108	LANG	0314	<u>523</u>
2	MCCRACKEN	C108	LANG	0314	<u>524</u>
3	MCCRACKEN	C108	LANG	0314	<u>525</u>
4	MCCRACKEN	C108	LANG	0314	<u>526</u>
5	MCCRACKEN	C108	LANG	0314	527A
6	MCCRACKEN	C108	LANG	0314	527B
7	MCCRACKEN	C108	LANG	0314	528A
8	MCCRACKEN	C108	LANG	0314	528B
9	MCCRACKEN	C108	LANG	0314	529
10	MCCRACKEN	C108	LANG	0314	<u>530</u>
11	MCCRACKEN	C108	LANG	0314	<u>531</u>
12	MCCRACKEN	<u>C109</u>	CONCORD		
13	MCCRACKEN	CIIO	MAXON		
14	MCCRACKEN	C110	MAXON	0314	501
15	MCCRACKEN	C110	MAXON	0314	<u>502</u>
16	MCCRACKEN	C110	MAXON	0314	<u>503</u>
17	MCCRACKEN	C110	MAXON	0314	<u>504</u>
18	MCCRACKEN	C110	MAXON	0314	<u>505</u>
19	MCCRACKEN	C110	MAXON	0314	506
20	MCCRACKEN	C110	MAXON	0314	<u>507</u>
21	SECTION 4	. KRS 5.20	04 IS REPEALED AND REP	ENACTI	ED TO READ AS
22	FOLLOWS:				
23	The Fourth Repre	sentative Dis	trict shall consist of the follow	ing terr	itory:
24					-CENSUS
25	COUNTY	PREC SECT	NAME	TRACT	BLCK SECT
26	DAVIESS				
27	DAVIESS	A101	OWENSBORO #1		

1	DAVIESS	A101	OWENSBORO #1	0002	299B	0302
2	DAVIESS	A101	OWENSBORO #1	0013	101A	0202
3	DAVIESS	A101	OWENSBORO #1	0013_	103	
4	DAVIESS	A101	OWENSBORO #I	_0013	105A	0202
5	DAVIESS	A101	OWENSBORO #1	_0013	107A	
6	DAVIESS	A101	OWENSBORO #1	0013	108B	
7	DAVIESS	A101	OWENSBORO #I	0013	199B	0302
8	DAVIESS	A101	OWENSBORO #1	0013	201	0301
9	DAVIESS	A101	OWENSBORO #1	0013	201	0303
10	DAVIESS	A101	OWENSBORO #1	0013	202A	0201
11	DAVIESS	A101	OWENSBORO #1	0013	203A	
12	DAVIESS	A101	OWENSBORO #1	0013	203B	
13	DAVIESS	A101	OWENSBORO #I	0013	204	
14	DAVIESS	A101	OWENSBORO #1	0013	205	
15	DAVIESS		OWENSBORO #1	0013	206	
16	DAVIESS	A101	OWENSBORO #1	0013	207	
17	DAVIESS	A101	OWENSBORO #1	0013	208	
18	DAVIESS	A101	OWENSBORO #1	0013	209	
19	DAVIESS	A101	OWENSBORO#I	0013	210B	
20	DAVIESS	A101	OWENSBORO #1	0013	211	0201
21	DAVIESS	A101	OWENSBORO#1	0013	212	
22	DAVIESS	A101	OWENSBORO #1	0013	213A	
23	DAVIESS	A101	OWENSBORO #1	0013	215	
24	DAVIESS	_A101	OWENSBORO #1	0013	216	
25			OWENSBORO #1			
26			OWENSBORO #1			
27			OWENSBORO #I			
21	NATION		D - 20 - 6282			

1	DAVIESS	A101	OWENSBORO #1	0013 314B 0401
2	DAVIESS	A101	OWENSBORO#1	0013 314B 0404
3	DAVIESS	A101	OWENSBORO #1	0013 401A 0201
4	DAVIESS	A101	OWENSBORO #1	0013 401B 0301
5	DAVIESS	A101	OWENSBORO #1	0013 401B 0302
6	DAVIESS	A101	OWENSBORO #1	0013 403
7	DAVIESS	A101	OWENSBORO #1	0013 404
8	DAVIESS	A101	OWENSBORO #1	0013 405
9	<u>DAVIESS</u>	AIOI	OWENSBORO #I	0013 406A
10	DAVIESS	A101	OWENSBORO #1	0013 407A
11	DAVIESS	A116	OWENSBORO #16	
12	DAVIESS	A116	OWENSBORO #16	001701_103A 0403
13	DAVIESS	A116	OWENSBORO #16	001701 103B 0202
14	DAVIESS	A]]6	OWENSBORO #16	001701 103C 0201
15	DAVIESS	A116	OWENSBORO #16	001701 104
16	DAVIESS	A116	OWENSBORO #16	001701 105
17	DAVIESS	All6	OWENSBORO #16	001701 106
18	DAVIESS	A116	OWENSBORO #16	001701 107
19	DAVIESS	_A116	OWENSBORO #16	001701 108A 0502
20	DAVIESS	A138	OWENSBORO #38	
21	DAVIESS	A138	OWENSBORO #38	001702 206A
22	DAVIESS	A138	OWENSBORO #38	001702 207A
23	DAVIESS	A138	OWENSBORO #38	001702 207B 0302
24	DAVIESS	A138	OWENSBORO #38	001702 207D 0302
25	DAVIESS	A138	OWENSBORO #38	001702 207D 0303
26	DAVIESS	A138	OWENSBORO #38	001702 207E
27	DAVIESS	A138	OWENSBORO #38	001702 208A 0201

1	<u>DAVIESS</u>	A138	OWENSBORO #38	001702 208C
2	DAVIESS	A138	OWENSBORO #38	001702 208D
3	DAVIESS	A138	OWENSBORO #38	001702 209A
4	DAVIESS	A138	OWENSBORO #38	001702 210A 0201
5	DAVIESS	A139	OWENSBORO #39	
6	DAVIESS	A139	OWENSBORO #39	001701 103C 0202
7	DAVIESS	A139	OWENSBORO #39	001701 201C 0202
8	DAVIESS	A141	OWENSBORO #41	
9	DAVIESS	A141	OWENSBORO #41	001702 104B
10	DAVIESS	A141	OWENSBORO #41	001702 109A
11	DAVIESS	A141	OWENSBORO #41	001702 201A 0502
12	DAVIESS	A141	OWENSBORO #41	001702 202
13	DAVIESS	A141	OWENSBORO #41	001702 203
14	DAVIESS	A141	OWENSBORO #41	001702 213A
15	DAVIESS	A141	OWENSBORO #41	001702 511A
16	DAVIESS	A143	FORTY THREE	
17	DAVIESS	A143	FORTY THREE	001701 103A 0402
18	DAVIESS	A143	FORTY THREE	001701 103A 0404
19	DAVIESS	A143	FORTY THREE	001701_108A0501
20	DAVIESS	A143	FORTY THREE	001701 108A 0505
21	DAVIESS	<u> </u>	FORTY THREE	001701 201A 0501
22	DAVIESS		FORTY THREE	001701 201A 0503
23	DAVIESS	A143	FORTY THREE	001701 201A 0504
24	DAVIESS	A143	FORTY THREE	001701 201B 0403
25	DAVIESS	A143	FORTY THREE	001701 201C 0201
			FORTY THREE	001701 201D 0302
26	DAVIESS		FORTY THREE	001701 201G 0302
27	<u>DAVIESS</u>			

1	DAVIESS		FORTY THREE	001701 201G 0303
2	DAVIESS	A143	FORTY THREE	001701 202A 0201
3	DAVIESS	A143	FORTY THREE	001701 203
4	DAVIESS	A143	FORTY THREE	001701 204
5	DAVIESS	A143	FORTY THREE	001701 205
6	DAVIESS	A143	FORTY THREE	001701 501A 0301
7	DAVIESS	A143	FORTY THREE	001701 501B 0202
8	DAVIESS	A143	FORTY THREE	001701 502A 0201
9	DAVIESS	A147	FORTY SEVEN	
10	DAVIESS	B101 0301	SOUTHTOWN	
11	DAVIESS	B101 0301	SOUTHTOWN	001701 101
12	DAVIESS	B101 030]	SOUTHTOWN	001701 102
13	DAVIESS	B101 0301	SOUTHTOWN	001701 103B 0201
14	DAVIESS	B101 0301	SOUTHTOWN	001701 305D
15	DAVIESS	B101 0301	SOUTHTOWN	001701 701
16	DAVIESS	B101 0301	SOUTHTOWN	001701 702
17	DAVIESS	B101 0301	SOUTHTOWN	001701 703
18	DAVIESS	B101 0301	SOUTHTOWN	001701 704
19	DAVIESS	B101 0301	SOUTHTOWN	001701 705 0202
20	DAVIESS	B101 0301	SOUTHTOWN	0018 201 0202
21	DAVIESS	B101 0301	SOUTHTOWN	0018 202
22	DAVIESS	B101 030	SOUTHTOWN	0018 203
23	DAVIESS	B101 0301	SOUTHTOWN	0018 204
24	DAVIESS	B101 0302	SOUTHTOWN	
25	DAVIESS	B101 0302	2 SOUTHTOWN	001701 201A 0502
26	DAVIESS	B101 0302	SOUTHTOWN	001701 201A 0505
27	DAVIESS	B101 0302	SOUTHTOWN	001701 201B 0401

4
∞
က
0
0
0
-
0
40
9
ന
0
0
0
0
_
I
\sim
Ω
ш

1	DAVIESS	B101 0302 SOUTHTOWN	001701 201B 0404
2	DAVIESS	B101 0302 SOUTHTOWN	001701 201D 0301
3	DAVIESS	B101 0302 SOUTHTOWN	001701 201D 0303
4	DAVIESS	B101 0302 SOUTHTOWN	001701
5	DAVIESS	B101 0302 SOUTHTOWN	001701 201F
6	DAVIESS	B101 0302 SOUTHTOWN	001701 201G 0301
7	DAVIESS	B101 0302 SOUTHTOWN	001701 301A 0202
8	DAVIESS	B101 0302 SOUTHTOWN	001701 301B
9	DAVIESS	BIOI 0302 SOUTHTOWN	001701 309B
10	DAVIESS	B101 0302 SOUTHTOWN	001701 309C 0201
11	DAVIESS	B101 0302 SOUTHTOWN	001701 310
12	DAVIESS	B101 0302 SOUTHTOWN	001701_311
13	DAVIESS	B101 0302 SOUTHTOWN	001701 501A 0302
14	DAVIESS	B101 0302 SOUTHTOWN	001701 501A 0303
15	DAVIESS	B101 0302 SOUTHTOWN	001701 501B 0201
16	DAVIESS	BIOI 0302 SOUTHTOWN	001701 501C
17	DAVIESS	BIOI 0302 SOUTHTOWN	001701 502A 0202
18	<u>DAVIESS</u>	B101 0302 SOUTHTOWN	001701 502B
19	DAVIESS	BIOI 0302 SOUTHTOWN	001701 502C
20	DAVIESS	B101 0302 SOUTHTOWN	001701 502D
21	<u>DAVIESS</u>	BIOI 0302 SOUTHTOWN	<u>001701 503</u>
22	DAVIESS	BIOL 0302 SOUTHTOWN	001701 717
23	DAVIESS	B101 0302 SOUTHTOWN	001701 718 0201
24	DAVIESS	B101 0302 SOUTHTOWN	001702 206B
25	DAVIESS	BIOI 0302 SOUTHTOWN	001702 207B 0301
26	<u>DAVIESS</u>	B101 0302 SOUTHTOWN	001702 207B 0303
27	DAVIESS	B101 0302 SOUTHTOWN	001702 207C

1	DAVIESS	B101 0302 SOUTHTOWN	001702 207D 03	01
2	DAVIESS	B101 0302 SOUTHTOWN	001702 208A 02	02
3	DAVIESS	B101 0302 SOUTHTOWN	001702 208B	
4	DAVIESS	B101 0302 SOUTHTOWN	001702 209B	
5	DAVIESS	B101 0302 SOUTHTOWN	001702 210B	
6	DAVIESS	B101 0302 SOUTHTOWN	001702 210C	
7	DAVIESS	B101 0302 SOUTHTOWN	001702 211	
8	DAVIESS	B101 0303 SOUTHTOWN		
9	DAVIESS	B102 0201 NORTHTOWN		
10	DAVIESS	B102 0201 NORTHTOWN	0002 299B 03	<u>01</u>
11	DAVIESS	B102 0201 NORTHTOWN	0013 I0IA 02	<u>01</u>
12	DAVIESS	B102 0201 NORTHTOWN	0013 101B	
13	DAVIESS	B102 0201 NORTHTOWN	0013 101C	
14	DAVIESS	B102 0201 NORTHTOWN	0013 101D	
15	DAVIESS	B102 0201 NORTHTOWN	0013 102	
16	DAVIESS	B102 0201 NORTHTOWN	0013 105A 02	<u>01</u>
17	DAVIESS	B102 0201 NORTHTOWN	0013 105B	
18	DAVIESS	B102 0201 NORTHTOWN	0013 105C	
19	DAVIESS	B102 0201 NORTHTOWN	0013 106A	
20	DAVIESS	B102 0201 NORTHTOWN	0013 106B	
21	DAVIESS	B102 0201 NORTHTOWN	0013 106C	
22	DAVIESS	B102 0201 NORTHTOWN	0013 199 B 03	<u>01</u>
23	DAVIESS	B102 0201 NORTHTOWN	0013 201 03	02
24	DAVIESS	B102 0201 NORTHTOWN	0013 202A 02	02
25	DAVIESS	B102 0201 NORTHTOWN	0013 202B	
26	DAVIESS	B102 0201 NORTHTOWN	0013 203C	
27	DAVIESS	B102 0201 NORTHTOWN	0013 210A	

Amy Feldman, Franklin Circuit Clerk



I	DAVIESS	B102 0201 NOR	THTOWN	0013	210C	
2	DAVIESS	B102 0201 NOR	THTOWN	0013	211	0202
3	DAVIESS	B102 0201 NOR	THTOWN	0013	219 <u>B</u>	
4	DAVIESS	B102 0201 NOR	THTOWN	0013	<u>301</u>	
5	DAVIESS	B102 0201 NOR	THTOWN	0013	302A	
6	DAVIESS	B102 0201 NOR	THTOWN	0013	302B	
7	DAVIESS	B102 0201 NOR	THTOWN	0013	<u> 303</u>	
8	DAVIESS	B102 0201 NOR	THTOWN	0013	304	0202
9	DAVIESS	B102 0201 NOR	THTOWN	0013	305	0202
10	DAVIESS	B102 0201 NOR	THTOWN	0013	306	0202
11	DAVIESS	B102 0201 NOR	THTOWN	0013	307	0202
12	DAVIESS	B102 0201 NOR	THTOWN	0013	308	
13	DAVIESS	B102 0201 NORT	THTOWN	0013	<u> 309</u>	
14	DAVIESS	B102 0201 NOR	THTOWN	0013	310	
15	DAVIESS	B102 0201 NOR	THTOWN	0013	_ 311	
16	DAVIESS	B102 0201 NOR	THTOWN	0013	<u>312</u>	
17	DAVIESS	B102 0201 NOR	THTOWN	0013	<u>313</u>	
18	DAVIESS	B102 0201 NOR	THTOWN	0013	314A	
19	DAVIESS	B102 0201 NOR	THTOWN	0013	314B	0402
20	DAVIESS	B102 0201 NOR	THTOWN	0013	314B	0403
21	DAVIESS	B102 0201 NOR	THTOWN	0013	314C	
22	DAVIESS	B102 0201 NOR	THTOWN	0013	314D	
23	DAVIESS	B102 0201 NOR	THTOWN	0013	315A	
24	DAVIESS	B102 0201 NOR	THTOWN	0013	315B	
25	<u>DAVIESS</u>	B102 0201 NOR	THTOWN	0013	315C	
26	DAVIESS	B102 0201 NOR	THTOWN	0013	316	0202
27	DAVIESS	B102 0201 NOR	THTOWN	0013	318	0201
	-					

1	DAVIESS	B102 0201 NORTHTOWN	0013 319A	
2	DAVIESS	B102 0201 NORTHTOWN	0013 319B	
3	DAVIESS	B102 0201 NORTHTOWN	0013 319C	
4	DAVIESS	B102 0201 NORTHTOWN	0013 320	0202
5	DAVIESS	B102 0201 NORTHTOWN	0013 321	0202
6	DAVIESS	B102 0201 NORTHTOWN	0013 322	0202
7	DAVIESS	B102 0201 NORTHTOWN	0013 323	0202
8	DAVIESS	B102 0201 NORTHTOWN	0013 324	
9	DAVIESS	B102 0201 NORTHTOWN	0013 325	
10	DAVIESS	B102 0201 NORTHTOWN	0013 326	
11	DAVIESS	B102 0201 NORTHTOWN	0013 327	
12	DAVIESS	B102 0201 NORTHTOWN	0013 <u>328</u>	
13	DAVIESS	B102 0201 NORTHTOWN	0013 329	
14	DAVIESS	B102 0201 NORTHTOWN	0013 330	
15	DAVIESS	B102 0201 NORTHTOWN	0013 331	
16	DAVIESS	B102 0201 NORTHTOWN	0013 332	
17	DAVIESS	B102 0201 NORTHTOWN	0013 333	
18	DAVIESS	B102 0201 NORTHTOWN	0013 334	
19	DAVIESS	B102 0201 NORTHTOWN	0013 335	
20	DAVIESS	B102 0201 NORTHTOWN	0013 399	0202
21	DAVIESS	B102 0201 NORTHTOWN	0013 401A	0202
22	DAVIESS	B102 0201 NORTHTOWN	0013 401B	<u>0303</u>
23	DAVIESS	B102 0201 NORTHTOWN	0013 401C	
24	DAVIESS	B102 0201 NORTHTOWN	0013 402A	
25	DAVIESS	B102 0201 NORTHTOWN	0013 402B	
26	DAVIESS	B102 0201 NORTHTOWN	0013 402C	
27	DAVIESS	B102 0201 NORTHTOWN	0013 406 B	

Amy Feldman, Franklin Circuit Clerk

1	DAVIESS	B102 0201 NORTHTOWN	0018 101	
2	DAVIESS	B102 0201 NORTHTOWN	0018 102	
3	DAVIESS	B102 0201 NORTHTOWN	0018 103	
4	DAVIESS	B102 0201 NORTHTOWN	0018 104	
5	DAVIESS	B102 0201 NORTHTOWN	0018 105	
6	DAVIESS	B102 0201 NORTHTOWN	0018 106	
7	DAVIESS	B102 0201 NORTHTOWN	0018 107	
8	DAVIESS	B102 0201 NORTHTOWN	0018 108	
9	DAVIESS	B102 0201 NORTHTOWN	0018 109	0202
10	DAVIESS	B102 0201 NORTHTOWN	0018 110	
11	DAVIESS	B102 0201 NORTHTOWN	0018 111	
12	DAVIESS	B102 0201 NORTHTOWN	0018 112	0202
13	DAVIESS	B102 0201 NORTHTOWN	0018 113	0202
14	DAVIESS	B102 0201 NORTHTOWN	0018 114	
15	DAVIESS	B102 0201 NORTHTOWN	0018 11 <u>5</u>	
16	DAVIESS	B102 0201 NORTHTOWN	0018 116	
17	DAVIESS	B102 0201 NORTHTOWN	0018 117	
18	DAVIESS	B102 0201 NORTHTOWN	0018 118	
19	DAVIESS	B102 0201 NORTHTOWN	0018 119	
20	DAVIESS	B102 0201 NORTHTOWN	0018 120	
21	DAVIESS	B102 0201 NORTHTOWN	0018 121	
22	DAVIESS	B102 0201 NORTHTOWN	0018 122	
23	DAVIESS	B102 0201 NORTHTOWN	0018 123	
24	DAVIESS	B102 0201 NORTHTOWN	0018 124	
25	DAVIESS	B102 0201 NORTHTOWN	0018 125	
26	DAVIESS	B102 0201 NORTHTOWN	0018 126	
27	DAVIESS	B102 0201 NORTHTOWN	0018 127	0202

1	DAVIESS	B103	ROME		
2	DAVIESS	C101	<u>SORGHO</u>		
3	DAVIESS	C102	STANLEY		
4	DAVIESS	D101	CURDSVILLE	. 0	
5	DAVIESS	D102	SAINT IOSEPH		
6	DAVIESS	D103	WEST LOUISVILLE		
7	DAVIESS	E101	SNYDER		
8	DAVIESS	H101	<u>FIELDS</u>		
9	DAVIESS	H101	FIELDS	001702 201A	0501
10	DAVIESS	H101	FIELDS	001702 201A	<u>0503</u>
11	DAVIESS	H101	FIELDS	001702 201A	050 <u>4</u>
12	DAVIESS	H101	FIELDS	001702 201A	<u>0505</u>
13	DAVIESS	H101	FIELDS	001702 201B	0202
14	DAVIESS	H101	FIELDS	001702 201C	
15	DAVIESS	H101	FIELDS	001702 201D	
16	DAVIESS	H101	FIELDS	001702 204	
17	DAVIESS	H101	FIELDS	001702 205	
18	DAVIESS	H101	FIELDS	001702 212	
19	DAVIESS	H101	FIELDS	001702 213B	
20	DAVIESS	Z001	NORTHTOWN		
21	DAVIESS	Z901	NORTHTOWN	0013 213B	
22	DAVIESS	Z009	SOUTHTOWN	-	
23	DAVIESS	Z010	SOUTHTOWN	4 ₀ -	
24	DAVIESS	Z011	<u>SOUTHTOWN</u>		
25	<u>HOPKINS</u>				
26	HOPKINS	B104	ANTON		
27	HOPKINS	B105	DOZIER HEIGHTS		
	_				

Amy Feldman, Franklin Circuit Clerk

1	<u>HOPKINS</u>	C102	ELK CREEK		
2	HOPKINS	C102	ELK CREEK	9701 182	0201
3	HOPKINS	C102	ELK CREEK	9701 190	
4	HOPKINS	C102	ELK CREEK	9701 191	
5	HOPKINS	C102	ELK CREEK	9701 192	
6	HOPKINS	C102	ELK CREEK	9703 107B	0201
7	HOPKINS	C102	ELK CREEK	9703 108C	
8	HOPKINS	C102	ELK CREEK	9707 101	
9	<u>HOPKINS</u>	C102	ELK CREEK	9707 102	
10	HOPKINS	C102	ELK CREEK	9707 106	0201
11	HOPKINS	C102	ELK CREEK	9707 107	0201
12	HOPKINS	C102	ELK CREEK	9707 109	0201
13	HOPKINS	C102	ELK CREEK	9707 111B	
14	HOPKINS	C102	ELK CREEK	9707 112	
15	HOPKINS	C102	ELK CREEK	9707 113B	
16	HOPKINS	C102	ELK CREEK	9707 114C	
17	HOPKINS	C102	ELK CREEK	9707 <u>115</u>	
18	HOPKINS	C102	ELK CREEK	9707 116	
19	HOPKINS	C102	ELK CREEK	9707 117	
20	HOPKINS	C102	ELK CREEK	9707 118B	
21	HOPKINS	C102	ELK CREEK	9707 120B	
22	<u>HOPKINS</u>	C102	ELK CREEK	9707 121B	
23	HOPKINS	C102	ELK CREEK	9707 121C	
24	HOPKINS	C102	ELK CREEK	9707 125C	
25	HOPKINS	C102	ELK CREEK	9707 199D	
26	HOPKINS	C102	ELK CREEK	9707 199E	
27	HOPKINS	C105	FUGATE		



EXH: 000043 of 000384

			<u>9707 329</u>	
HOPKINS	C105	FUGATE	9707 330	
HOPKINS	C105	FUGATE	9707 331	
HOPKINS	C105	FUGATE	9707 332	
HOPKINS	C105	FUGATE	9707 333	
HOPKINS	C105	FUGATE	9707 334B	
<u>HOPKINS</u>	C105	FUGATE	9707 335	
HOPKINS	C105	FUGATE	9707 336	
HOPKINS	C105	FUGATE	9707 337	
HOPKINS	C105	FUGATE	9707 338	
HOPKINS	C105	FUGATE	9707 339	
HOPKINS	C105	FUGATE	9707 340	
HOPKINS	C105	FUGATE	9707 341	
HOPKINS	C105	FUGATE	9707 345	
HOPKINS	C105	FUGATE	9707 346	
HOPKINS	C105	FUGATE	9707 347	
HOPKINS	C105	FUGATE	9707396	
HOPKINS	C105	FUGATE	9707 397	
HOPKINS	C105	FUGATE	9707 39 <u>9</u>	
HOPKINS	C105	FUGATE	9707 399	
	C105	FUGATE	_	
`		•		
			9707 229	0201
`				UEUI
				
<i>HOPKINS</i>	C106	ELK CREEK #2	<u>9707 232</u>	
	HOPKINS	HOPKINS C105 HOPKINS C106 HOPKINS C106 HOPKINS C106	HOPKINS C105 FUGATE HOPKINS C105	HOPKINS C105 FUGATE 9707 331 HOPKINS C105 FUGATE 9707 332 HOPKINS C105 FUGATE 9707 333 HOPKINS C105 FUGATE 9707 334B HOPKINS C105 FUGATE 9707 334B HOPKINS C105 FUGATE 9707 335 HOPKINS C105 FUGATE 9707 336 HOPKINS C105 FUGATE 9707 336 HOPKINS C105 FUGATE 9707 337 HOPKINS C105 FUGATE 9707 338 HOPKINS C105 FUGATE 9707 338 HOPKINS C105 FUGATE 9707 340 HOPKINS C105 FUGATE 9707 340 HOPKINS C105 FUGATE 9707 341 HOPKINS C105 FUGATE 9707 341 HOPKINS C105 FUGATE 9707 345 HOPKINS C105 FUGATE 9707 345 HOPKINS C105 FUGATE 9707 346 HOPKINS C105 FUGATE 9707 346 HOPKINS C105 FUGATE 9707 347 HOPKINS C105 FUGATE 9707 399 HOPKINS C106 ELK CREEK #2 9707 229 HOPKINS C106 ELK CREEK #2 9707 230

1	HOPKINS	C106	ELK CREEK #2	9707 233	
2	HOPKINS	C106	ELK CREEK #2	9707 234	
3	HOPKINS	C106	ELK CREEK #2	9707 235	
4	<u>HOPKINS</u>	C106	ELK CREEK #2	9707 236	
5	HOPKINS	C106	ELK CREEK #2	9707 237	
6	HOPKINS	C106	ELK CREEK #2	9707 238	
7	HOPKINS	C106	ELK CREEK #2	9707 239	
8	HOPKINS	C106	ELK CREEK #2	9707 240	
9	HOPKINS	C106	ELK CREEK #2	9707 241	
10	HOPKINS	C106	ELK CREEK #2	9707 242	
11	HOPKINS	C106	ELK CREEK #2	9707 243	
12	HOPKINS	C106	ELK CREEK #2	9707 244	
13	HOPKINS	C106	ELK CREEK #2	9707 250	
14	HOPKINS	C106	ELK CREEK #2	9707 251	
15	HOPKINS	C106	ELK CREEK #2	9707 252	
16	HOPKINS	C106	ELK CREEK #2	9707 253	
17	HOPKINS	C106	ELK CREEK #2	9707 254D	
18	HOPKINS	C106	ELK CREEK#2	9707 256	
19	<u> HOPKINS</u>	C106	ELK CREEK #2	9707 26 <u>5</u>	
20	HOPKINS	C106	ELK CREEK #2	9707 266	
21	HOPKINS	C106	ELK CREEK #2	9707 299	
22	HOPKINS	D101	HANSON		
23	HOPKINS	D102	ASHBYBURG		
24	HOPKINS	D105	COLLEGE		
25	HOPKINS	D105	COLLEGE	9702 129	0202
26	HOPKINS	D105	COLLEGE	9702 134	0403
27	HOPKINS	_D105	COLLEGE	9702 176	0302
	-		_		

05/16/2022

1	HOPKINS	D105	COLLEGE	9702 176	0303
2	HOPKINS	D105	COLLEGE	9702 190	0401
3	HOPKINS	D105	COLLEGE	9702 190	0404
4	<u>HOPKINS</u>	D105	COLLEGE	9702 192	0201
5	<u>HOPKINS</u>	D105	COLLEGE	9702 195	0202
6	HOPKINS	D105	COLLEGE	9702 196	
7	HOPKINS	D105	COLLEGE	9702 197	
8	HOPKINS	D105	COLLEGE	9703 101B	0201
9	<u>HOPKINS</u>	<i>D105</i>	COLLEGE	9703 102	0201
10	HOPKINS	D105	COLLEGE	9703 112	
11	HOPKINS	D105	COLLEGE	9703 113	0301
12	HOPKINS	D105	COLLEGE	9703 115	
13	<u>HOPKINS</u>	D105	COLLEGE	9703 116	
14	HOPKINS	D105	COLLEGE	9703 117	
15	HOPKINS	D105	COLLEGE	9703 118	
16	HOPKINS	D105	COLLEGE	9703 119	
17	HOPKINS	D105	COLLEGE	9703 120B	0202
18	HOPKINS	D105	COLLEGE	9703 122	
19	HOPKINS	D107	HANSON EAST		
20	HOPKINS	E101	NEBO		
21	HOPKINS	E [62	DALTON		
22	HOPKINS	E102	DALTON	9702 244	0201
23	HOPKINS	E104	MILL		
24	HOPKINS	E104	MILL	9703 608	
25	HOPKINS	E104	MILL	9703 609	
26	HOPKINS	E104	MILL	9703 610B	
27	HOPKINS	E104	MILL	9703 616	

1	HOPKINS	E104	MILL	9703 617	
2	HOPKINS	E104	MILL		
3	HOPKINS	E104	MILL	9703 628 9703 629	
4	HOPKINS	E104	MILL	9705 211	
5	HOPKINS	E104	MILL	9705 212	
6	HOPKINS	E104	MILL	9705 213	
7	HOPKINS	E105	<u>MANITOU</u>		
8	HOPKINS	E105	MANITOU	9702 134	0402
9	HOPKINS	E105	MANITOU		0302
10	HOPKINS	E105	MANITOU		0303
11	HOPKINS	E105	MANITOU		0303
12	HOPKINS	E105	MANITOU		0201
13	HOPKINS	E105	MANITOU	9702 159	
14	HOPKINS	E105	MANITOU		1401
15	HOPKINS	E105	MANITOU	9702 161	
16	HOPKINS	E105	MANITOU	9702 162	
17	<u>HOPKINS</u>	E105	MANITOU		202
18	HOPKINS	E105	MANITOU	9702 168	
19	HOPKINS	E105	MANITOU	9702 169	
20	HOPKINS	E105	MANITOU	9702 170	
21	HOPKINS	E105	MANITOU	9702 171	
22	HOPKINS	E105	MANITOU	9702 172	
23	HOPKINS	E105	MANITOU	9702 173	
24	HOPKINS	E105	MANITOU	9702 174	
25	HOPKINS	E105	MANITOU	9702 175	
26	HOPKINS	E105	MANITOU		30I
27	HOPKINS	E105	MANITOU	9702 177	

22-CI-00047

96 RS BR 1359

1	<u>HOPKINS</u>	E105	MANITOU	9702 178	
2	HOPKINS	E105	MANITOU	9702 179	
3	HOPKINS	E105	MANITOU	9702 180	
4	HOPKINS	E105	MANITOU	9702 181	
5	HOPKINS	E105	MANITOU	9702 182	
6	HOPKINS	E105	MANITOU	9702 183	
7	HOPKINS	E105	MANITOU	9702 184	
8	HOPKINS	E105	MANITOU	9702 185	
9	HOPKINS	E105	MANITOU	9702 186	
10	HOPKINS	E105	MANITOU	9702 187	
11	HOPKINS	E105	MANITOU	9702 188	
12	HOPKINS	E105	MANITOU	9702 189	
13	HOPKINS	E105	MANITOU	9702 195	<u>0201</u>
14	HOPKINS	E105	MANITOU	9702 199	
15	HOPKINS	E105	MANITOU	9702 199	
16	HOPKINS	E105	MANITOU	9702 274	0202
17	HOPKINS	E105	MANITOU	9702 275	
18	HOPKINS	E105	MANITOU	9702 276	
19	HOPKINS	E105	MANITOU	9702 277	
20	HOPKINS	E105	MANITOU	9702 278	0202
21	HOPKINS	E105	MANITOU	9702 285	0202
22	HOPKINS	E105	MANITOU	9702 286	0202
23	HOPKINS	E105	MANITOU	9702 288	
24	HOPKINS	E105	MANITOU	9702 289	
25	HOPKINS	E105	MANITOU	9702 290	0202
26	HOPKINS	E105	MANITOU	9702 291	
27	HOPKINS	E105		9702 292	

05/16/2022

1	HOPKINS	E105	MANITOU	9702	293	
2	HOPKINS	E105	MANITOU	9702	294	
3	HOPKINS	E105	MANITOU	9702	295	0202
4	HOPKINS	E105	MANITOU	9702	299	
5	HOPKINS	E105	MANITOU	9702	299	
6	HOPKINS	E105	MANITOU	9703	120B	<u> 0201</u>
7	HOPKINS	E105	MANITOU	9703	<u>121</u>	
8	HOPKINS	E105	MANITOU	9703	603C	
9	HOPKINS	E105	MANITOU	9703	604B	
10	HOPKINS	E105	MANITOU	9703	<u>605</u>	
11	HOPKINS	E105	MANITOU	9703	606	
12	HOPKINS	E105	MANITOU	9703	607	
13	HOPKINS	E105	MANITOU	9703	618	
14	HOPKINS	E105	MANITOU	9703	619	
15	HOPKINS	E105	MANITOU	9703	620	
16	HOPKINS	E105	MANITOU	_9703	621	
17	HOPKINS	E105	MANITOU	9703	622	
18	HOPKINS	E105	MANITOU	9703	623	
19	HOPKINS	E105	MANITOU	9703	624	
20	HOPKINS	E105	MANITOU	9703	625	
21	HOPKINS	E105	MANITOU	9703	626	
22	HOPKINS	E105	MANITOU	9703	627	
23	HOPKINS	E105	MANITOU		214	
	HOPKINS	G101	RICHLAND			
24			MUNNS			
25	HOPKINS	<u> </u>	MUNIS			
26	MCLEAN		cocts percater 4	AND DEENIACE	ED TO	DEAD AS
27	SECTIO	N D. KKS	5.205 IS REPEALED A	TAN KEENACI	טו עו	נער תרעדה עם

48A67362-5797-4699-AB11-E136BF2C53FF: 000121 of 000530

1 FOLLOWS:	
------------	--

Filed

2	The Fifth Representative District shall consist of the following territory:
---	---

05/16/2022

3						
					-CENSUS	<u></u>
4	COUNTY	PREC SE	ECT_NAME	TRACT	BLCK	SECT
5	CALLOWAY					
6	GRAVES					
7	GRAVES	A102	PILOT OAK			
8	GRAVES	A102	PILOT OAK	0204	344	<u>0201</u>
9	GRAVES	A102	PILOT OAK	0204	345	0201
10	GRAVES	A102	PILOT OAK	0204	346	0201
11	GRAVES	A102	PILOT OAK	0204	349	0201
12	GRAVES	A102	PILOT OAK	0204	<u>350</u>	
13	<u>GRAVES</u>	A102	PILOT OAK	0205	<u>317</u>	
14	GRAVES	A102	PILOT OAK	0205	<u>318</u>	
15	GRAVES	A102	PILOT OAK	0205	319	0201
16	GRAVES	B101	NORTH LYNNVILLE			
17	GRAVES	B102	SOUTH LYNNVILLE			
18	GRAVES	B103	CUBA			
19	GRAVES	B103	CUBA	0204	142	0301
20	GRAVES	B103	CUBA	0204	150	0201
21	GRAVES	B103	CUBA	0204	<u> 151</u>	
22	GRAVES	B103	CUBA	6204	<u>152</u>	
23	GRAVES	B103	CUBA	0204	<u> 153</u>	
24	GRAVES	B103	CUBA	0204	301	0201
25	GRAVES	B103	CUBA	0204	<u> 303</u>	
26	GRAVES	B103	CUBA	0204	<u> 304</u>	
27	GRAVES	B103	CUBA	0204	<u> 308</u>	

05/16/2022

1	GRAVES	B103	CUBA	0204 309
2	GRAVES	B103	CUBA	0204 310
3	GRAVES	B103	CUBA	0204 311
4	<u>GRAVES</u>	B103	CUBA	0204 312
5	GRAVES	B103	CUBA	0204 313
6	GRAVES	B103	CUBA	0204 314
7	GRAVES	B103	CUBA	0204 317
8	GRAVES	B103	CUBA	0204 318
9	GRAVES	B103	CUBA	0204 319
10	GRAVES	B103	CUBA	0204 320
11	GRAVES	B103	CUBA	0204 321
12	GRAVES	B103	CUBA	0204 324 0201
13	GRAVES	B103	CUBA	0204 325
14	GRAVES	B103	CUBA	0204 326
15	GRAVES	B103	CUBA	0204 327
16	GRAVES	B103	CUBA	0204 328
17	GRAVES	B103	CUBA	0204 329
18	GRAVES	B103	CUBA	0204 330 0201
19	GRAVES	B103	CUBA	0204 339 0201
20	GRAVES	B103	CUBA	0204 340
21	GRAVES	B103	CUBA	0204 341
22	GRAVES	_B103	CUBA	0204 342
23	GRAVES	B103	CUBA	0204 343
24	GRAVES	B103	CUBA	0204 344 0202
25	GRAVES	B103	CUBA	0204 345 0202
		B103	CUBA	0204 346 0202
26	GRAVES		CUBA	0204 347
27	<u>GRAVES</u>	<u>B103</u>	CUDA.	V8VT

Filed

1 GRAVES B103 CUBA 0204 348 2 GRAVES B103 CUBA 0204 349 3 GRAVES B103 CUBA 0205 316 4 GRAVES B103 CUBA 0205 319 5 GRAVES B101 SEDALIA 0204 101 6 GRAVES D101 SEDALIA 0204 101 7 GRAVES D101 SEDALIA 0204 103 8 GRAVES D101 SEDALIA 0204 104 9 GRAVES D101 SEDALIA 0204 113 10 GRAVES D101 SEDALIA 0204 115 11 GRAVES D101 SEDALIA 0204 115 12 GRAVES D101 SEDALIA 0204 117 14 GRAVES D101 SEDALIA 0204 121 15 GRAVES D101							
3 GRAYES B103 CUBA 0205 316 4 GRAVES B103 CUBA 0205 319 5 GRAVES D101 SEDALIA 6 GRAVES D101 SEDALIA 0204 101 7 GRAVES D101 SEDALIA 0204 103 8 GRAVES D101 SEDALIA 0204 103 9 GRAVES D101 SEDALIA 0204 113 10 GRAVES D101 SEDALIA 0204 114 11 GRAVES D101 SEDALIA 0204 115 12 GRAVES D101 SEDALIA 0204 115 13 GRAVES D101 SEDALIA 0204 116 13 GRAVES D101 SEDALIA 0204 117 14 GRAVES D101 SEDALIA 0204 117 15 GRAVES D101 SEDALIA 0204 118 15 GRAVES D101 SEDALIA 0204 120 16 GRAVES D101 SEDALIA 0204 121 17 GRAVES D101 SEDALIA 0204 121 18 GRAVES D101 SEDALIA 0204 122 19 GRAVES D101 SEDALIA 0204 122 10 GRAVES D101 SEDALIA 0204 122 11 GRAVES D101 SEDALIA 0204 122 12 GRAVES D101 SEDALIA 0204 122 13 GRAVES D101 SEDALIA 0204 122 14 GRAVES D101 SEDALIA 0204 122 15 GRAVES D101 SEDALIA 0204 124 20 GRAVES D101 SEDALIA 0204 125 21 GRAVES D101 SEDALIA 0204 125 22 GRAVES D101 SEDALIA 0204 126 23 GRAVES D101 SEDALIA 0204 127 24 GRAVES D101 SEDALIA 0204 127 25 GRAVES D101 SEDALIA 0204 128 26 GRAVES D101 SEDALIA 0204 130 27 GRAVES D101 SEDALIA 0204 131 27 GRAVES D101 SEDALIA 0204 131	1	GRAVES	B103	CUBA	0204	<u>348</u>	
4 GRAVES B103 CUBA 0205 319 5 GRAVES D101 SEDALIA 6 GRAVES D101 SEDALIA 0204 101 7 GRAVES D101 SEDALIA 0204 103 8 GRAVES D101 SEDALIA 0204 104 9 GRAVES D101 SEDALIA 0204 113 10 GRAVES D101 SEDALIA 0204 114 11 GRAVES D101 SEDALIA 0204 115 12 GRAVES D101 SEDALIA 0204 116 13 GRAVES D101 SEDALIA 0204 117 14 GRAVES D101 SEDALIA 0204 118 15 GRAVES D101 SEDALIA 0204 121 17 GRAVES D101 SEDALIA 0204 122 18 GRAVES D101 SEDALIA	2	GRAVES	B103	CUBA	0204	349	0202
5 GRAVES DIOI SEDALIA 6 GRAVES DIOI SEDALIA 0204 101 7 GRAVES DIOI SEDALIA 0204 103 8 GRAVES DIOI SEDALIA 0204 104 9 GRAVES DIOI SEDALIA 0204 113 10 GRAVES DIOI SEDALIA 0204 114 11 GRAVES DIOI SEDALIA 0204 115 12 GRAVES DIOI SEDALIA 0204 115 13 GRAVES DIOI SEDALIA 0204 117 14 GRAVES DIOI SEDALIA 0204 118 15 GRAVES DIOI SEDALIA 0204 120 16 GRAVES DIOI SEDALIA 0204 121 17 GRAVES DIOI SEDALIA 0204 122 18 GRAVES DIOI SEDALIA	3	GRAVES	B103	CUBA	0205	316	
6 GRAVES DIOI SEDALIA 0204 101 7 GRAVES DIOI SEDALIA 0204 103 8 GRAVES DIOI SEDALIA 0204 104 9 GRAVES DIOI SEDALIA 0204 113 10 GRAVES DIOI SEDALIA 0204 114 11 GRAVES DIOI SEDALIA 0204 115 12 GRAVES DIOI SEDALIA 0204 115 13 GRAVES DIOI SEDALIA 0204 116 14 GRAVES DIOI SEDALIA 0204 117 14 GRAVES DIOI SEDALIA 0204 117 15 GRAVES DIOI SEDALIA 0204 120 16 GRAVES DIOI SEDALIA 0204 120 17 GRAVES DIOI SEDALIA 0204 121 18 GRAVES DIOI SEDALIA 0204 121 19 GRAVES DIOI SEDALIA 0204 122 10 GRAVES DIOI SEDALIA 0204 122 11 GRAVES DIOI SEDALIA 0204 122 12 GRAVES DIOI SEDALIA 0204 123 13 GRAVES DIOI SEDALIA 0204 124 24 GRAVES DIOI SEDALIA 0204 125 25 GRAVES DIOI SEDALIA 0204 126 26 GRAVES DIOI SEDALIA 0204 127 27 GRAVES DIOI SEDALIA 0204 128 28 GRAVES DIOI SEDALIA 0204 129 29 GRAVES DIOI SEDALIA 0204 129 20 GRAVES DIOI SEDALIA 0204 129 21 GRAVES DIOI SEDALIA 0204 129 22 GRAVES DIOI SEDALIA 0204 129 23 GRAVES DIOI SEDALIA 0204 129 24 GRAVES DIOI SEDALIA 0204 129 25 GRAVES DIOI SEDALIA 0204 130 26 GRAVES DIOI SEDALIA 0204 131 27 GRAVES DIOI SEDALIA 0204 131	4	GRAVES	B103	CUBA	0205	319	0202
7 GRAVES DIOI SEDALIA 0204 103 8 GRAVES DIOI SEDALIA 0204 104 9 GRAVES DIOI SEDALIA 0204 113 10 GRAVES DIOI SEDALIA 0204 114 11 GRAVES DIOI SEDALIA 0204 115 12 GRAVES DIOI SEDALIA 0204 116 13 GRAVES DIOI SEDALIA 0204 117 14 GRAVES DIOI SEDALIA 0204 117 14 GRAVES DIOI SEDALIA 0204 120 15 GRAVES DIOI SEDALIA 0204 121 16 GRAVES DIOI SEDALIA 0204 121 17 GRAVES DIOI SEDALIA 0204 122 18 GRAVES DIOI SEDALIA 0204 124 20 GRAVES	5	GRAVES	D101	SEDALIA			
8 GRAVES DIOI SEDALIA 0204 104 9 GRAVES DIOI SEDALIA 0204 113 10 GRAVES DIOI SEDALIA 0204 114 11 GRAVES DIOI SEDALIA 0204 115 12 GRAVES DIOI SEDALIA 0204 116 13 GRAVES DIOI SEDALIA 0204 117 14 GRAVES DIOI SEDALIA 0204 118 15 GRAVES DIOI SEDALIA 0204 120 16 GRAVES DIOI SEDALIA 0204 121 17 GRAVES DIOI SEDALIA 0204 122 18 GRAVES DIOI SEDALIA 0204 123 19 GRAVES DIOI SEDALIA 0204 124 20 GRAVES DIOI SEDALIA 0204 125 21 GRAVES	6	GRAVES	D101	SEDALIA	0204	101	0202
9 GRAVES DIOI SEDALIA 0204 113 10 GRAVES DIOI SEDALIA 0204 114 11 GRAVES DIOI SEDALIA 0204 115 12 GRAVES DIOI SEDALIA 0204 116 13 GRAVES DIOI SEDALIA 0204 117 14 GRAVES DIOI SEDALIA 0204 117 15 GRAVES DIOI SEDALIA 0204 118 15 GRAVES DIOI SEDALIA 0204 120 16 GRAVES DIOI SEDALIA 0204 121 17 GRAVES DIOI SEDALIA 0204 121 18 GRAVES DIOI SEDALIA 0204 122 18 GRAVES DIOI SEDALIA 0204 122 18 GRAVES DIOI SEDALIA 0204 123 19 GRAVES DIOI SEDALIA 0204 124 20 GRAVES DIOI SEDALIA 0204 125 21 GRAVES DIOI SEDALIA 0204 125 22 GRAVES DIOI SEDALIA 0204 125 23 GRAVES DIOI SEDALIA 0204 125 24 GRAVES DIOI SEDALIA 0204 126 25 GRAVES DIOI SEDALIA 0204 127 26 GRAVES DIOI SEDALIA 0204 128 27 GRAVES DIOI SEDALIA 0204 130 28 GRAVES DIOI SEDALIA 0204 130 29 GRAVES DIOI SEDALIA 0204 130 29 GRAVES DIOI SEDALIA 0204 130 29 GRAVES DIOI SEDALIA 0204 131	7	GRAVES	D101	SEDALIA	0204	<u> 103</u>	
10 GRAVES DIOI SEDALIA 0204 114 11 GRAVES DIOI SEDALIA 0204 115 12 GRAVES DIOI SEDALIA 0204 116 13 GRAVES DIOI SEDALIA 0204 117 14 GRAVES DIOI SEDALIA 0204 118 15 GRAVES DIOI SEDALIA 0204 120 16 GRAVES DIOI SEDALIA 0204 121 17 GRAVES DIOI SEDALIA 0204 122 18 GRAVES DIOI SEDALIA 0204 123 19 GRAVES DIOI SEDALIA 0204 123 20 GRAVES DIOI SEDALIA 0204 125 21 GRAVES DIOI SEDALIA 0204 126 22 GRAVES DIOI SEDALIA 0204 128 24 GRAVES	8	GRAVES	D101	SEDALIA	0204	<u> 104</u>	
11 GRAVES DIOI SEDALIA 0204 115 12 GRAVES DIOI SEDALIA 0204 116 13 GRAVES DIOI SEDALIA 0204 117 14 GRAVES DIOI SEDALIA 0204 118 15 GRAVES DIOI SEDALIA 0204 120 16 GRAVES DIOI SEDALIA 0204 121 17 GRAVES DIOI SEDALIA 0204 122 18 GRAVES DIOI SEDALIA 0204 123 19 GRAVES DIOI SEDALIA 0204 124 20 GRAVES DIOI SEDALIA 0204 125 21 GRAVES DIOI SEDALIA 0204 125 22 GRAVES DIOI SEDALIA 0204 127 23 GRAVES DIOI SEDALIA 0204 128 24 GRAVES DIOI SEDALIA 0204 129 25 GRAVES D	9	GRAVES	D101	SEDALIA	0204	<u> 113</u>	
12 GRAVES D101 SEDALIA 0204 116 13 GRAVES D101 SEDALIA 0204 117 14 GRAVES D101 SEDALIA 0204 118 15 GRAVES D101 SEDALIA 0204 120 16 GRAVES D101 SEDALIA 0204 121 17 GRAVES D101 SEDALIA 0204 122 18 GRAVES D101 SEDALIA 0204 123 19 GRAVES D101 SEDALIA 0204 124 20 GRAVES D101 SEDALIA 0204 125 21 GRAVES D101 SEDALIA 0204 126 22 GRAVES D101 SEDALIA 0204 127 23 GRAVES D101 SEDALIA 0204 128 24 GRAVES D101 SEDALIA 0204 129 25 GRAVES D101 SEDALIA 0204 130 26 GRAVES D	10	GRAVES	D101	SEDALIA	0204	114	
13 GRAVES D101 SEDALIA 0204 117 14 GRAVES D101 SEDALIA 0204 118 15 GRAVES D101 SEDALIA 0204 120 16 GRAVES D101 SEDALIA 0204 121 17 GRAVES D101 SEDALIA 0204 122 18 GRAVES D101 SEDALIA 0204 123 19 GRAVES D101 SEDALIA 0204 124 20 GRAVES D101 SEDALIA 0204 125 21 GRAVES D101 SEDALIA 0204 126 22 GRAVES D101 SEDALIA 0204 127 23 GRAVES D101 SEDALIA 0204 128 24 GRAVES D101 SEDALIA 0204 129 25 GRAVES D101 SEDALIA 0204 130 26 GRAVES D101 SEDALIA 0204 131 27 GRAVES D	11	GRAVES	D101	SEDALIA	0204	<u> 115</u>	
14 GRAVES D101 SEDALIA 0204 118 15 GRAVES D101 SEDALIA 0204 120 16 GRAVES D101 SEDALIA 0204 121 17 GRAVES D101 SEDALIA 0204 122 18 GRAVES D101 SEDALIA 0204 123 19 GRAVES D101 SEDALIA 0204 124 20 GRAVES D101 SEDALIA 0204 125 21 GRAVES D101 SEDALIA 0204 126 22 GRAVES D101 SEDALIA 0204 127 23 GRAVES D101 SEDALIA 0204 128 24 GRAVES D101 SEDALIA 0204 129 25 GRAVES D101 SEDALIA 0204 130 26 GRAVES D101 SEDALIA 0204 131 27 GRAVES D101 SEDALIA 0204 132	12	GRAVES	D101	SEDALIA	0204	116	
15 GRAVES D101 SEDALIA 0204 120 16 GRAVES D101 SEDALIA 0204 121 17 GRAVES D101 SEDALIA 0204 122 18 GRAVES D101 SEDALIA 0204 123 19 GRAVES D101 SEDALIA 0204 124 20 GRAVES D101 SEDALIA 0204 125 21 GRAVES D101 SEDALIA 0204 126 22 GRAVES D101 SEDALIA 0204 127 23 GRAVES D101 SEDALIA 0204 128 24 GRAVES D101 SEDALIA 0204 129 25 GRAVES D101 SEDALIA 0204 130 26 GRAVES D101 SEDALIA 0204 131 27 GRAVES D101 SEDALIA 0204 132	13	GRAVES	D101	SEDALIA	0204	_117_	0201
16 GRAVES D101 SEDALIA 0204 121 17 GRAVES D101 SEDALIA 0204 122 18 GRAVES D101 SEDALIA 0204 123 19 GRAVES D101 SEDALIA 0204 124 20 GRAVES D101 SEDALIA 0204 125 21 GRAVES D101 SEDALIA 0204 126 22 GRAVES D101 SEDALIA 0204 127 23 GRAVES D101 SEDALIA 0204 128 24 GRAVES D101 SEDALIA 0204 129 25 GRAVES D101 SEDALIA 0204 130 26 GRAVES D101 SEDALIA 0204 131 27 GRAVES D101 SEDALIA 0204 132	14	GRAVES	D101	SEDALIA	0204	118	
17 GRAVES D101 SEDALIA 0204 122 18 GRAVES D101 SEDALIA 0204 123 19 GRAVES D101 SEDALIA 0204 124 20 GRAVES D101 SEDALIA 0204 125 21 GRAVES D101 SEDALIA 0204 126 22 GRAVES D101 SEDALIA 0204 127 23 GRAVES D101 SEDALIA 0204 128 24 GRAVES D101 SEDALIA 0204 129 25 GRAVES D101 SEDALIA 0204 130 26 GRAVES D101 SEDALIA 0204 131 27 GRAVES D101 SEDALIA 0204 132	15	GRAVES	D101	SEDALIA	0204	120	
18 GRAVES D101 SEDALIA 0204 123 19 GRAVES D101 SEDALIA 0204 124 20 GRAVES D101 SEDALIA 0204 125 21 GRAVES D101 SEDALIA 0204 126 22 GRAVES D101 SEDALIA 0204 127 23 GRAVES D101 SEDALIA 0204 128 24 GRAVES D101 SEDALIA 0204 129 25 GRAVES D101 SEDALIA 0204 130 26 GRAVES D101 SEDALIA 0204 131 27 GRAVES D101 SEDALIA 0204 132	16	GRAVES	D101	SEDALIA	0204	121	
19 GRAVES D101 SEDALIA 0204 124 20 GRAVES D101 SEDALIA 0204 125 21 GRAVES D101 SEDALIA 0204 126 22 GRAVES D101 SEDALIA 0204 127 23 GRAVES D101 SEDALIA 0204 128 24 GRAVES D101 SEDALIA 0204 129 25 GRAVES D101 SEDALIA 0204 130 26 GRAVES D101 SEDALIA 0204 131 27 GRAVES D101 SEDALIA 0204 132	17	GRAVES	D101	SEDALIA	0204	122	
20 GRAVES D101 SEDALIA 0204 125 21 GRAVES D101 SEDALIA 0204 126 22 GRAVES D101 SEDALIA 0204 127 23 GRAVES D101 SEDALIA 0204 128 24 GRAVES D101 SEDALIA 0204 129 25 GRAVES D101 SEDALIA 0204 130 26 GRAVES D101 SEDALIA 0204 131 27 GRAVES D101 SEDALIA 0204 132	18	GRAVES	D101	SEDALIA	0204	<u>123</u>	
21 GRAVES D101 SEDALIA 0204 126 22 GRAVES D101 SEDALIA 0204 127 23 GRAVES D101 SEDALIA 0204 128 24 GRAVES D101 SEDALIA 0204 129 25 GRAVES D101 SEDALIA 0204 130 26 GRAVES D101 SEDALIA 0204 131 27 GRAVES D101 SEDALIA 0204 132	19	GRAVES	D101	SEDALIA	0204	124	
22 GRAVES D101 SEDALIA 0204 127 23 GRAVES D101 SEDALIA 0204 128 24 GRAVES D101 SEDALIA 0204 129 25 GRAVES D101 SEDALIA 0204 130 26 GRAVES D101 SEDALIA 0204 131 27 GRAVES D101 SEDALIA 0204 132	20	GRAVES	D101	SEDALIA	0204	125	
23 GRAVES D101 SEDALIA 0204 128 24 GRAVES D101 SEDALIA 0204 129 25 GRAVES D101 SEDALIA 0204 130 26 GRAVES D101 SEDALIA 0204 131 27 GRAVES D101 SEDALIA 0204 132	21	GRAVES	D101	SEDALIA	0204	126	
24 GRAVES D101 SEDALIA 0204 129 25 GRAVES D101 SEDALIA 0204 130 26 GRAVES D101 SEDALIA 0204 131 27 GRAVES D101 SEDALIA 0204 132	22	GRAVES	D101	SEDALIA	0204	127	
25 GRAVES DI01 SEDALIA 0204 130 26 GRAVES DI01 SEDALIA 0204 131 27 GRAVES DI01 SEDALIA 0204 132	23	GRAVES	D101	SEDALIA	0204	128	
26 GRAVES D101 SEDALIA 0204 131 27 GRAVES D101 SEDALIA 0204 132	24	GRAVES	D101	SEDALIA	0204	129	
26 GRAVES D101 SEDALIA 0204 131 27 GRAVES D101 SEDALIA 0204 132					0204	130	
27 GRAVES D101 SEDALIA 0204 132					0204	<u> 131</u>	
		<u></u>			0204	132	
22-CI-00047 05/16/2022 phwydfoldagan, Franklin Circuit Clerk	-	··			in Circuit	Clerk	

Amy Feldman, Franklin Circuit Clerk

1	GRAVES	D101	SEDALIA	0204 133	
2	GRAVES	D101	SEDALIA	0204 134	
3	GRAVES	D101	SEDALIA	0204 135	
4	GRAVES	D101	SEDALIA	0204 136	
5	<u>GRAVES</u>	D101	SEDALIA	0204 137	•
6	GRAVES	D101	SEDALIA	0204 138	=
7	GRAVES	D101	SEDALIA	0204 139	
8	GRAVES	D101	SEDALIA	0204 140	=
9	GRAVES	D101	SEDALIA	0204 141	(CIII
10	GRAVES	D101	SEDALIA	0204 142	0302
11	GRAVES	D101	SEDALIA	0204 143	:
12	GRAVES	D101	SEDALIA	0204 144	
13	GRAVES	D101	SEDALIA	0204 145	
14	GRAVES	D101	SEDALIA	0204 146	0201
15	GRAVES	D101	SEDALIA	0204 147	
16	GRAVES	D101	SEDALIA	0204 148	
17	GRAVES	_D101	SEDALIA	0204 145	0202
18	GRAVES	_D101	SEDALIA	0204 202	2
19	GRAVES	D101	SEDALIA	0204 203	1
20	GRAVES	D101	SEDALIA	0204 204	
21	GRAVES	D101	SEDALIA	0204 205	į
22	GRAVES	D101	SEDALIA	0204 206	0201
23	GRAVES	D101	SEDALIA	0204 207	
24	GRAVES	D101	SEDALIA	0204 218	0301
25	GRAVES	D101	SEDALIA	0204 215	0202
26	GRAVES	D101	SEDALIA	0204 220	2
27	GRAVES	D101	SEDALIA	0204 22	

1	GRAVES	D101	SEDALIA	0204 222 020	<u> 22</u>
2	GRAVES	D101	SEDALIA	0204 301 020	02
3	GRAVES	D101	SEDALIA	0204 302	
4	GRAVES	D101	SEDALIA	0209 224 02	<u>02</u>
5	GRAVES	D101	SEDALIA	0209 226 02	<u>01</u>
6	GRAVES	D101	SEDALIA	0209 228 02	<u>02</u>
7	GRAVES	D101	SEDALIA	0209 287 02	<u>01</u>
8	GRAVES	D101	SEDALIA	0209 288	
9	GRAVES	D101	SEDALIA	0209 289 02	<u>01</u>
10	GRAVES	D101	SEDALIA	0209 291	
11	GRAVES	D101	SEDALIA	0209 292	
12	GRAVES	D101	SEDALIA	0209 293 02	<u>01</u>
13	GRAVES	D101	SEDALIA	0209 294	
14	GRAVES	D101	SEDALIA	0209 295	
15	GRAVES	D101	SEDALIA	0209 296	
16	GRAVES	D101	SEDALIA	0209 297	
17	GRAVES	D102	TORIAN		
18	GRAVES	D102	TORIAN	0203 332B	
19	GRAVES	D102	TORIAN	0203 333	
20	GRAVES	D102	TORIAN	0203 423B	
21	GRAVES	D102	TORIAN	0203 424	
22	GRAVES	D102	TORIAN	0203 501	
23	GRAVES	D102	TORIAN	0203 502	
24	GRAVES	D102	TORIAN	0203 503	
25	GRAVES	D102	TORIAN	0203 509	
4. 3	YANA LAM			0202 510	

26

27

GRAVES

GRAVES

BR135900.100-1359

D102

D102

TORIAN

TORIAN

0203

0203

<u>510</u>

511

48A67362-5797-4699-AB11-E136BF2C53FF: 000125 of 000530

00053 of 000384

Filed

1	GRAVES	D102	TORIAN	0203 512
2	GRAVES	D102	TORIAN	0203 513
3	GRAVES	D102	TORIAN	0203 514
4	GRAVES	D102	TORIAN	0203 515
5	GRAVES	D102	TORIAN	0203 518
6	GRAVES	D102	TORIAN	0203 519
7	GRAVES	D102	TORIAN	0203 520
8	GRAVES	D102	TORIAN	0203 521
9	GRAVES	D102	TORIAN	0203 522
10	GRAVES	D102	TORIAN	0203 523
11	GRAVES	D102	TORIAN	0203 524
12	GRAVES	D102	TORIAN	0203 525
13	GRAVES	D102	TORIAN	0203 526
14	GRAVES	D102	TORIAN	0203 527
15	GRAVES	D102	TORIAN	0203 528
16	GRAVES	D102	TORIAN	0203 529
17	GRAVES	B102	TORIAN	0203 530
18	GRAVES	D102	TORIAN	0203 531
19	GRAVES	D102	TORIAN	0203 536
20	<u>GRAVES</u>	D102	TORIAN	0203 537
21	GRAVES	D102	TORIAN	0203 538
22	<u>GRAVES</u>	D102	TORIAN	0203 539
23	GRAVES	D102	TORIAN	0203 540
24	GRAVES	D102	TORIAN	0203 599
25	GRAVES	D102	TORIAN	0204 101 0201
26	GRAVES	D102	TORIAN	0204 102
27	GRAVES	D102	TORIAN	0204 117 0202
- *			200	

48A67362-5797-4699-AB11-E136BF2C53FF: 000127 of 000530

1	GRAVES	D102	TORIAN	0204 119
2	GRAVES	D102	TORIAN	0209 156 0201
3	GRAVES	D102	TORIAN	0209 157 0201
4	GRAVES	D102	TORIAN	0209 163 9202
5	GRAVES	D102	TORIAN	0209 164
6	GRAVES	D102	TORIAN	0209 165 0201
7	GRAVES	D102	TORIAN	0209 166 0201
8	GRAVES	D102	TORIAN	0209 167
9	GRAVES	D102	TORIAN	0209 168
10	GRAVES	D102	TORIAN	0209 169
11	GRAVES	D102	TORIAN	0209 180
12	GRAVES	D102	TORIAN	0209 181
13	GRAVES	D102	TORIAN	0209 182
14	GRAVES	D102	TORIAN	0209 183
15	GRAVES	D102	TORIAN	0209 184
16	GRAVES	D102	TORIAN	0209 185
17	GRAVES	D102	TORIAN	0209 186
18	GRAVES	D102	TORIAN	0209 187
19	GRAVES	D102	TORIAN	0209 188
20	GRAVES	D102	TORIAN	0209 189
21	GRAVES	D102	TORIAN	0209190
22	GRAVES	_D102	TORIAN	0209 191
23	GRAVES	D102	TORIAN	0209 192
24	GRAVES	D102	TORIAN	0209193
25	GRAVES	D102	TORIAN	0209 194
26	GRAVES	D102	TORIAN	0209 195
27	GRAVES	D102	TORIAN	0209 199

Filed

1	GRAVES	D102	TORIAN	0209	206	
2	GRAVES	D102	TORIAN	0209	207	
3	GRAVES	D102	TORIAN	0209	208	
4	GRAVES	D102	TORIAN	0209	209	
5	GRAVES	D102	TORIAN	0209	210	
6	GRAVES	D102	TORIAN	0209	_211	
7	GRAVES	D102	TORIAN	0209	212	
8	GRAVES	D102	TORIAN	0209	213	
9	GRAVES	D102	TORIAN	0209	214	
10	GRAVES	D102	TORIAN	0209	215	
11	GRAVES	D102	TORIAN	0209	216	
12	GRAVES	D102	TORIAN	0209	217	
13	GRAVES	D102	TORIAN	0209	218	
14	GRAVES	D102	TORIAN	0209	219	
15	GRAVES	D102	TORIAN	0209	220	
16	GRAVES	D102	TORIAN	0209	221	
17	GRAVES	D102	TORIAN	0209	222	
18	GRAVES	D102	TORIAN	0209	223	
19	GRAVES	D102	TORIAN	0209	224	0201
20	GRAVES	D102	TORIAN	0209	225	
21	GRAVES	D102	TORIAN	0209_	226	0202
22	GRAVES	D102	TORIAN	0209	227	
23	GRAVES	D102	TORIAN	0209	228	0201
24	GRAVES	D102	TORIAN	0209	229	0201
25	GRAVES	D102	TORIAN	0209	230	0201
26	GRAVES	D102	TORIAN	0209	231	0201
27	GRAVES	D102	TORIAN	0209	232	0201
				= ==0		

1	GRAVES	D102	TORIAN	<u>0209 234</u>	
2	GRAVES	D102	TORIAN	0209 236	0201
3	GRAVES	D102	TORIAN	0209 270	0201
4	GRAVES	D102	TORIAN	0209 293	0202
5	<u>GRAVES</u>	D102	TORIAN	0209 299	
6	GRAVES	D103	FARMINGTON		
7	GRAVES	D103	FARMINGTON	0204 201	
8	GRAVES	D103	FARMINGTON	0204 206	0202
9	GRAVES	D103	FARMINGTON	0204 208	
10	GRAVES	D103	FARMINGTON	0204 209	
11	GRAVES	D103	FARMINGTON	0204210	
12	GRAVES	D103	FARMINGTON	0204 211	
13	<u>GRAVES</u>	_D103	FARMINGTON	0204 214	0202
14	GRAVES	D103	FARMINGTON	0204 215	0201
15	GRAVES	_D103	FARMINGTON	0204 216	
16	GRAVES	_D103	FARMINGTON	0204 217	
17	GRAVES	D103	FARMINGTON	0204 218	0303
18	GRAVES	D103	FARMINGTON	0209 138	
19	GRAVES	D103	FARMINGTON	0209 139	
20	GRAVES	D103	FARMINGTON	0209 140	
21	GRAVES	D103	FARMINGTON	0209 143	
22	GRAVES	D103	FARMINGTON	0209 145	
23	GRAVES	D103	FARMINGTON	0209 146	0201
24	GRAVES	D103	FARMINGTON	0209 170	
25	GRAVES	D103	FARMINGTON	0209 171	
26	GRAVES	D103	FARMINGTON	0209172	
	GRAVES	D103	FARMINGTON	0209 173	
27	UNITED		A A SANGARI WAY		

BR135900.100-1359

Page 55 of 382 an, Franklin Circuit Clerk

48A67362-5797-4699-AB11-E136BF2C53FF: 000129 of 000530

22-CI-00047

1	GRAVES	D103	FARMINGTON	0209 174	
2	GRAVES	D103	FARMINGTON	0209 175	
3	GRAVES	D103	FARMINGTON	0209 176	
4	GRAVES	D103	FARMINGTON	0209 177	
5	GRAVES	D103	FARMINGTON	0209 178	
6	GRAVES	D103	FARMINGTON	0209 179	
7	GRAVES	D103	FARMINGTON	0209 197	
8	<u>GRAVES</u>	D103	FARMINGTON	0209 199	
9	GRAVES	D103	FARMINGTON	0209 201	
10	GRAVES	D103	FARMINGTON	0209 202	
11	GRAVES	D103	FARMINGTON	0209 203	
12	GRAVES	D103	FARMINGTON	0209 204	
13	GRAVES	D103	FARMINGTON	0209205	
14	GRAVES	D103	FARMINGTON	0209 229	0202
15	GRAVES	D103	FARMINGTON	0209 230	0202
16	GRAVES	D103	FARMINGTON	0209 231	0202
17	GRAVES	D103	FARMINGTON	0209 232	0202
18	GRAVES	D103	<u>FARMINGTON</u>	0209 233	
19	GRAVES	D103	FARMINGTON	0209 235	
20	GRAVES	D103	FARMINGTON	0209 236	0202
21	GRAVES	D103	FARMINGTON	0209 237	
22	GRAVES	D103	FARMINGTON	0209 238	
23	GRAVES	D103	FARMINGTON	0209 239	
24	GRAVES	D103	FARMINGTON	0209240	
25	GRAVES	D103	FARMINGTON	0209 241	
26	GRAVES	D103	FARMINGTON	0209 242	
27	GRAVES	D103	FARMINGTON	0209 243	

48A67362-5797-4699-AB11-E136BF2C53FF: 000131 of 000530

EXH: 000059 of 000384

1	GRAVES	D103	FARMINGTON	0209 244
2	GRAVES	D103	FARMINGTON	0209 245
3	GRAVES	D103	FARMINGTON	0209 246
4	GRAVES	D103	FARMINGTON	0209 247
5	GRAVES	D103	FARMINGTON	0209 248
6	GRAVES	D103	FARMINGTON	0209 249
7	GRAVES	D103	FARMINGTON	0209 250
8	GRAVES	D103	FARMINGTON	0209 251
9	GRAVES	D103	FARMINGTON	0209 252
10	GRAVES	D103	FARMINGTON	0209 253
11	GRAVES	D103	FARMINGTON	0209 254
12	GRAVES	D103	FARMINGTON	<u>0209 255</u>
13	GRAVES	D103	FARMINGTON	0209 256
14	GRAVES	D103	FARMINGTON	0209 257
15	GRAVES	D103	FARMINGTON	0209258
16	GRAVES	D103	FARMINGTON	0209 259
17	GRAVES	D103	FARMINGTON	0209 260
18	GRAVES	D103	FARMINGTON	0209 261
19	GRAVES	D103	FARMINGTON	0209 262
20	GRAVES	D103	FARMINGTON	0209 263
21	GRAVES	D103	FARMINGTON	0209 264
22	GRAVES	D103	FARMINGTON	0209 265
	-	D103	FARMINGTON	0209 266
23	GRAVES		FARMINGTON	0209 267
24	GRAVES	D103		
25	<u>GRAVES</u>	D103	FARMINGTON	
26	GRAVES	D103	<u>FARMINGTON</u>	0209 269

270

0209

0202

GRAVES

27

D103

FARMINGTON

1	GRAVES	D103	FARMINGTON	0209 271
2	GRAVES	D103	FARMINGTON	0209 272
3	GRAVES	D103	FARMINGTON	0209 273
4	<u>GRAVES</u>	D103	FARMINGTON	0209 274
5	GRAVES	D103	FARMINGTON	0209275
6	GRAVES	D103	FARMINGTON	0209 276
7	GRAVES	D103	FARMINGTON	0209 277
8	GRAVES	D103	FARMINGTON	0209 278
9	GRAVES	D103	FARMINGTON	0209279
10	GRAVES	D103	FARMINGTON	0209 280
11	GRAVES	D103	FARMINGTON	0209 281
12	GRAVES	D103	FARMINGTON	0209 282
13	GRAVES	D103	FARMINGTON	0209 283
14	GRAVES	D103	<u>FARMINGTON</u>	0209 284
15	GRAVES	D103	FARMINGTON	0209 285
16	GRAVES	D103	<u>FARMINGTON</u>	0209 286
17	GRAVES	D103	<u>FARMINGTON</u>	0209 287 0202
18	GRAVES	D103	FARMINGTON	0209 289 0202
19	GRAVES	D103	FARMINGTON	0209 290
20	GRAVES	F106	MURPHEY	
21	GRAVES	<u> F106</u>	MURPHEY	0203301B
22	GRAVES	F106	MURPHEY	0209 146 0202
23	GRAVES	F106	MURPHEY	0209 156 0202
24	GRAVES	F106	MURPHEY	0209 157 0202
25	GRAVES	F106	MURPHEY	0209 158
26	GRAVES	F106	MURPHEY	0209 159
27	GRAVES	F106	MURPHEY	0209 162
	VANA / Add			

05/16/2022

1	GRAVES	F106	MURPHEY	0209	163	0201
2	GRAVES	F106	MURPHEY	0209	165	0202
3	GRAVES	F106	MURPHEY	0209	166	0202
4	SECTIO	N 6. KRS 5	.206 IS REPEALED AI	ND REENACT	ED TO	READ AS
5	FOLLOWS:					
6	The Sixth Rep	resentative Di	strict shall consist of the	following territ	<u> 27y:</u>	
7				-	-CENSUS	<u>S</u>
8	COUNTY	PREC SEC	CT NAME	TRACT	BLCK	SECT
9	<u>GRAVES</u>					
10	GRAVES	D103	<u>FARMINGTON</u>			
11	GRAVES	D103	FARMINGTON	0209	128	0302
12	GRAVES	D103	FARMINGTON	0209	131	0201
13	GRAVES	D103	FARMINGTON	0209	133	0202
14	GRAVES	D103	FARMINGTON	0209	136	0201
15	GRAVES	D103	FARMINGTON	0209	_137	
16	GRAVES	D103	FARMINGTON	0209	141	<u>0201</u>
17	GRAVES	D103	FARMINGTON	0209	142	_0201
18	GRAVES	D103	FARMINGTON	0209	144	<u> 0201</u>
19	GRAVES	D103	FARMINGTON	0209	196	
20	GRAVES	E106	FANCY FARM			
21	GRAVES	E106	FANCY FARM	0207	407	0202
22	GRAVES	E106	FANCY FARM	0207	414	0201
23	GRAVES	E106	FANCY FARM	0207	415	0202
24	GRAVES	E106	FANCY FARM	0207	416	0301
25	GRAVES	E106	FANCY FARM	0207	427	0201
26	GRAVES	E106	FANCY FARM	0207	430	
27	GRAVES	E107	<u>SULLIVANS</u>			

1	GRAVES	E107	SULLIVANS	0207 279	0201
2	GRAVES	E107	SULLIVANS	0207 281	0302
3	GRAVES	E107	SULLIVANS	0207 284	0201
4	GRAVES	E107	SULLIVANS	0207 285	0201
5	GRAVES	E107	SULLIVANS	0207 289	
6	GRAVES	E107	SULLIVANS	0207 290	
7	GRAVES	E107	SULLIVANS	0207 291	0301
8	GRAVES	E107	SULLIVANS	0207 292	
9	GRAVES	E107	SULLIVANS	0207 293	0201
10	GRAVES	E107	SULLIVANS	0207 294	0201
11	GRAVES	E107	SULLIVANS	0207 295	0201
12	GRAVES	E107	SULLIVANS	0207 299	
13	GRAVES	E107	SULLIVANS	0207 299	
14	GRAVES	E107	SULLIVANS	0207 313	0201
15	GRAVES	E107	SULLIVANS	0207 314	
	GRAVES	E107	SULLIVANS	0207 315	
16	GRAVES	E107	SULLIVANS	0207 316	
17	GRAVES	E107	SULLIVANS	0207 317	
18		E107	SULLIVANS	0207 318	
19	GRAVES	E107	SULLIVANS	0207 319	
20	GRAVES	E107	SULLIVANS	0207 320	
21	<u>GRAVES</u>		SULLIVANS	0207321	
22	GRAVES	E107	SULLIVANS	0207 322	
23	<u>GRAVES</u>	E107		0207 324	
24	GRAVES	E107	SULLIVANS	0207 325	
25	GRAVES	E107	SULLIVANS	0207 326	0201
26	GRAVES	E107	SULLIVANS		0201
27	GRAVES	E107	SULLIVANS	0207 327	VZVI

GRAVES

27

05/16/2022

-1	
25 of 000530	
25 of 000530	
2	
4	
LC	
~ ~	
000	5
- 17	
ii.	
Ť	֓֞֜֜֜֜֜֜֜֜֜֜֜֜֜֜֜֜֜֜֜֜֜֜֜֜֜֜֜֜֜֜֜֜֜֜֜֜֜
120	V
26BE2	
126	7
-	i
7	
00	
2	
7	
1	
5	į
780	9
2	į
ARAG7862-570	

	ь
-	,
ш	п
	ь
	н
-4	R.
	r
ш	р.
	U
- 7	н
	p.
	r
п	н
	и
	u
	н
	н
	н
-	U
J	
w	
-	
N	ľ
×	۰
0100384	ø
•	٩
м	ρ
	٩
9	,
a	э
=	•
=	3
_	•
•	=
c	٦
•	•
×	3
	ρ
τ,	3
	2
=	9
=	c
4	3

1	GRAVES	E107	SULLIVANS	0207 328	0201
2	GRAVES	E107	SULLIVANS	0207 334	0201
3	GRAVES	E107	SULLIVANS	0207 335	0201
4	GRAVES	E107	SULLIVANS	0207 337	0201
5	<u>GRAVES</u>	E107	SULLIVANS	0207 338	
6	GRAVES	E107	SULLIVANS	0207 399	
7	GRAVES	E107	SULLIVANS	0207 399	
8	GRAVES	E107	SULLIVANS	0207 399	
9	GRAVES	E107	SULLIVANS	0207 416	0303
10	GRAVES	E107	SULLIVANS	0207 417	0202
11	GRAVES	E107	SULLIVANS	0207 420	0202
12	GRAVES	E107	SULLIVANS	0207 421	0201
13	GRAVES	E107	SULLIVANS	0207 422	·
14	GRAVES	E107	SULLIVANS	0207 423	
15	GRAVES	E107	SULLIVANS	0207 424	
16	GRAVES	E107	SULLIVANS	0207 425	
17	GRAVES	E107	SULLIVANS	0207 426	
18	GRAVES	E107	SULLIVANS	0207 427	0202
19	GRAVES	F106	<u>MURPHEY</u>		
20	GRAVES	F106	MURPHEY	0201 101	
21	GRAVES	F106	MURPHEY	0201 102B	
22	GRAVES	F106	MURPHEY	0201 103	
23	GRAVES	F106	MURPHEY		
24	GRAVES	F106	MURPHEY	· · · · · · · · · · · · · · · · · · ·	
25	GRAVES	F106	MURPHEY		
26	GRAVES	F106	MURPHEY	0201 106B	
27	GRAVES	F106		0201 401	
	SMITES		MURPHEY	0201 402	
			5 44 5555		

05/16/2022

1	GRAVES	F106	MURPHEY	0201	<u>(19</u>
2	GRAVES	F106	MURPHEY	0201	<u>120</u>
3	GRAVES	F106	MURPHEY	0201	<u>121</u>
4	GRAVES	F106	MURPHEY	0203	201B
5	GRAYES	F106	MURPHEY	0203	202
6	<u>GRAVES</u>	F106	MURPHEY	0203	203B
7	GRAVES	F106	MURPHEY	0207	273 0202
8	GRAVES	F106	MURPHEY	0207	281 0303
9	GRAVES	F106	MURPHEY	0207	282 <i>0303</i>
10	GRAVES	F106	MURPHEY	0207	283
11	GRAVES	F106	MURPHEY	0207	284 0202
12	GRAVES	F106	MURPHEY	0207	285 0202
13	GRAVES	F106	MURPHEY	0207	286
14	GRAVES	F106	MURPHEY	0207	<u>287</u>
15	GRAVES	F106	MURPHEY	0207	288
16	GRAVES	F106	MURPHEY	0207	293 0202
17	GRAVES	F106	MURPHEY	0207	294 0202
18	GRAVES	F106	MURPHEY	0207	295 0202
19	GRAVES	F106	MURPHEY	0207	<u>301</u>
20	GRAVES	F106	MURPHEY	0207	302
21	GRAVES	F106	MURPHEY	0207	<u>303</u>
22	GRAVES	F106	<u>MURPHEY</u>	0207	<u>304</u>
23	GRAVES	F106	MURPHEY	0207	3 <i>05</i>
24	GRAVES	F106	MURPHEY	0207	<u>306</u>
25	GRAVES	F106	MURPHEY	0207	<u> 307</u>
26	GRAVES	F106	MURPHEY	0207	<u>308</u>
27	GRAVES	F106	MURPHEY	0207	<u>309</u>
-					


1	GRAVES	F106	MURPHEY	0207 310	
2	GRAVES	F106	MURPHEY	0207 311	
3	GRAVES	F106	MURPHEY	0207 312	
4	GRAVES	F106	MURPHEY	0207 313 0	202
5	GRAVES	F106	MURPHEY	0207 326 0	202
6	GRAVES	F106	MURPHEY	0207 327 0	202
7	GRAVES	F106	MURPHEY	0207 328 0	202
8	GRAVES	F106	MURPHEY	0207 329	
9	GRAVES	F106	MURPHEY	0207 330	
10	GRAVES	F106	MURPHEY	0207 331	
11	GRAVES	F106	MURPHEY	0207 332	
12	GRAVES	F106	MURPHEY	0207 333	
13	GRAVES	F106	MURPHEY	0207 334 0	202
14	GRAVES	F106	MURPHEY	0207 335 0	202
15	GRAVES	F106	MURPHEY	0207 336	
16	GRAVES	F106	MURPHEY	0207 337 0	202
17	GRAVES	F106	MURPHEY	0207 339	
18	GRAVES	F106	MURPHEY	0207 340	
19	GRAVES	F106	MURPHEY	0208 405 0	<u> 301</u>
20	GRAVES	F106	MURPHEY	0208 407 (202
21	GRAVES	F106	MURPHEY	0208 409	
22	GRAVES	F106	MURPHEY	0208 520 0	201
23	GRAVES	F106	MURPHEY	0208 521	
24	GRAVES	F106	MURPHEY	0208 522	
25	GRAVES	F106	MURPHEY	0208 523	
26	GRAVES	F106	MURPHEY	0208 524	
27	GRAVES	F106	MURPHEY	0208 525	

1	GRAVES	F106	MURPHEY	0208 526
2	GRAVES	F106	MURPHEY	0208 527
3	GRAVES	F106	MURPHEY	0208 528 0201
4	GRAVES	F106	MURPHEY	0208 529
5	GRAVES	F106	MURPHEY	0208 539 0201
6	GRAVES	F106	MURPHEY	0208 559 0201
7	GRAVES	F106	MURPHEY	0208 564 0201
8	GRAVES	F106	MURPHEY	0208 567 0201
9	GRAVES	F106	MURPHEY	0208 568
10	GRAVES	F106	MURPHEY	0208 569
11	GRAVES	F106	MURPHEY	0208 570
12	GRAVES	F106	MURPHEY	0208 571
13	GRAVES	F106	MURPHEY	0208 572
14	GRAVES	F106	MURPHEY	0208 573
15	GRAVES	F106	MURPHEY	<u> 0208 574</u>
16	GRAVES	F106	MURPHEY	0208 575
17	GRAVES	F106	MURPHEY	0208 576
18	GRAVES	F106	MURPHEY	0208 577
19	GRAVES	F106	MURPHEY	0208578
20	GRAVES	F106	MURPHEY	0208 579
21	GRAVES	F106	MURPHEY	0208 580
22	GRAVES	F106	MURPHEY	0208 581
23	GRAVES	F106	MURPHEY	0208 _ 582
24	GRAVES	F106	MURPHEY	0208 583
25	GRAVES	F106	MURPHEY	0208 584
26	GRAVES	F106	MURPHEY	0208 585
27	GRAVES	F106	MURPHEY	0208 586

48A67362-5797-4699-AB11-H136BE2C58FF: 000189 of 000530	30
3A67362-5797-4699-AB11-H136BF2C53FF	0005
3A67362-5797-4699-AB11-H136BF2C53FF	39 0
A67362-5797-4699-AR1	000
A67362-5797-4699-AR1	CSRFF
A67362-5797-4699-AR1	36RF2
48A67362-5797-4699-A	811-円
48A67362-5797-	4699-A
48A673	62-5797
	SA673
45	



EXH: 000067 of 000384



Filed

Amy Feldman, Franklin Circuit Clerk

1	GRAVES	F106	MURPHEY	0209 199	
2	GRAVES	F107	<u>PANTHER</u>		
3	GRAVES	G101	LOWES		
4	GRAVES	G101	LOWES	0207 121	0201
5	GRAYES	G101	LOWES	0207 123	0201
6	GRAVES	G101	LOWES	0207 124	
7	GRAVES	G101	LOWES	0207 125	
8	GRAVES	G101	LOWES	0207 126	
9	GRAVES	G101	LOWES	0207 127	
10	GRAVES	G101	LOWES	0207 128	
11	GRAVES	G101	LOWES	0207 129	
12	GRAVES	G101	LOWES	0207130	
13	GRAVES	G101	LOWES	0207 131	
14	GRAVES	G101	LOWES	0207 132	
15	GRAVES	G101	LOWES	0207 133	
16	GRAVES	G101	LOWES	0207134	
17	GRAVES	G101	LOWES	0207 135	
18	GRAVES	G101	LOWES	0207 136	
19	GRAVES	G101	LOWES	0207 137	
20	GRAVES	G101	LOWES	0207 138	
21	GRAVES	G101	LOWES	0207 139	
22	GRAVES	G101	LOWES	0207 142	0201
23	GRAVES	G101	LOWES	0207 147	
24	GRAVES	G101	LOWES	0207 148	
25	GRAVES	G101	LOWES	0207 149	
26	GRAVES	G101	LOWES	0207 150	
27	GRAVES	G101	LOWES	0207 151	

Filed

1	GRAVES	G101	LOWES		0207	152
2	GRAVES	G101	LOWES		0207	<u> 153</u>
3	GRAVES	G101	LOWES		0207	<u>154</u>
4	GRAVES	G101	LOWES	·	0207	<u> 155</u>
5	GRAVES	G101	LOWES		0207	15 <u>6</u>
6	GRAVES	G101	LOWES		0207	<u>157</u>
7	GRAVES	G101	LOWES		0207	<u>158</u>
8	GRAVES	G101	LOWES		0207	<u>159</u>
9	GRAVES	G101	LOWES		0207	160
10	GRAVES	G101	LOWES		0207	<u> 161</u>
11	GRAVES	G101	LOWES		0207	162
12	GRAVES	G101	LOWES		0207	163
13	GRAVES	G101	LOWES		0207	164
14	GRAVES	G101	LOWES	_	0207	<u> 165</u>
15	GRAVES	G101	LOWES		0207	166
16	GRAVES	G101	LOWES		0207	167
17	GRAVES	G101	LOWES		0207	168
18	GRAVES	G101	LOWES		0207	169
19	GRAVES	G101	LOWES		0207	170
20	GRAVES	G101	LOWES		0207	<u> 171</u>
21	GRAVES	G101	LOWES		0207	172
22	GRAVES	G101	LOWES		0207	<u>173</u>
23	GRAVES	G101	LOWES		0207	174
24	GRAVES	G101	LOWES		0207	<u> 175</u>
25	GRAVES	G101	LOWES		0207	176
26	GRAVES	G101	LOWES		0207	177
27	GRAVES	G101	LOWES		0207	<u>178</u>
			_			

1	GRAVES	G101	LOWES	0207 179	
2	GRAVES	G101	LOWES	0207 180	
3	GRAVES	G101	LOWES	0207 181	·
4	GRAVES	G101	LOWES	0207 182	•
5	GRAVES	G101	LOWES	0207 199	1
6	GRAVES	G101	LOWES	0207 262	0201
7	GRAVES	G101	LOWES	0207 263	
8	GRAVES	G101	LOWES	0207 291	0302
9	GRAVES	G101	LOWES	0207 401	
10	GRAVES	G101	LOWES	0207 402	
11	GRAVES	G101	LOWES	0207 403	
12	GRAVES	G101	LOWES	0207 404	
13	GRAVES	G101	LOWES	0207 405	
14	GRAVES	G101	LOWES	0207 406	
15	GRAVES	G101	LOWES	0207 407	0201
16	GRAVES	G101	LOWES	0207 408	
17	GRAVES	G101	LOWES	0207 409	
18	GRAVES	G101	LOWES	0207 414	0202
19	GRAVES	G101	LOWES	0207 415	0201
20	GRAVES	G101	LOWES	0207 416	0302
21	GRAVES	G101	LOWES	0207 417	0201
22	GRAVES	G101	LOWES	0207 418	
23	GRAVES	G101	LOWES	0207 419	
24	GRAVES	G101	LOWES	0207 420	0201
25	GRAVES	G101	LOWES	0207 421	0202
26	GRAVES	G101	LOWES	0207 499	
27	GRAVES		MELBER		

1	GRAVES	G103	FOLSOMDALE		
2	GRAVES	H101	<u>HOUSMAN</u>		
3	GRAVES	H102	SYMSONIA		
4	<u>MARSHALL</u>				
5	SECTION	7. KRS	5.207 IS REPEALED ANI	REENACTED TO	READ AS
6	FOLLOWS:				
7	The Seventh Re	<u>presentative</u>	District shall consist of the	following territory:	
8				CENSU	<u> </u>
9	COUNTY	PREC SE	CT NAME	TRACT BLCK	_SECT
10	<u>HENDERSON</u>				
ii	HENDERSON	B101	SOUTH ROBARDS		
12	HENDERSON	B102	NORTH ROBARDS		
13	HENDERSON	B102	NORTH ROBARDS	0208 104	
14	HENDERSON	B102	NORTH ROBARDS	0208 105	
15	<u>HENDERSON</u>	B102	NORTH ROBARDS	0208 106	
16	HENDERSON	B102	NORTH ROBARDS	0208 107	
17	HENDERSON	B102	NORTH ROBARDS	0208 108	
18	HENDERSON	B102	NORTH ROBARDS	0208 109	
19	<u>HENDERSON</u>	B102	NORTH ROBARDS	0208 111	
20	HENDERSON	B102	NORTH ROBARDS	0208 112	
21	HENDERSON	B102	NORTH ROBARDS	0208 113	
22	HENDERSON	B102	NORTH ROBARDS	0208 121	
23	HENDERSON	B102	NORTH ROBARDS	0208 125	
24	HENDERSON	B102	NORTH ROBARDS	0208 126	
25	HENDERSON	B102	NORTH ROBARDS	0208 127	
26	HENDERSON	B102	NORTH ROBARDS	0208 128	

NORTH ROBARDS

HENDERSON

0208

129

27

Amy Feldman, Franklin Circuit Clerk

1	HENDERSON	B102	NORTH ROBARDS	0208	<u>130</u>
2	HENDERSON	B102	NORTH ROBARDS	0208	131
3	HENDERSON	B102	NORTH ROBARDS	0208	143
4	HENDERSON	B102	NORTH ROBARDS	0208	144
5	HENDERSON	B102	NORTH ROBARDS	0208	<u> 199</u>
6	HENDERSON	B102	NORTH ROBARDS	0208	199
7	<u>HENDERSON</u>	B102	NORTH ROBARDS	0208	223
8	HENDERSON	B102	NORTH ROBARDS	0209	510
9	HENDERSON	B102	NORTH ROBARDS	0209	<u>521</u>
10	HENDERSON	<u>B102</u> _	NORTH ROBARDS	0209	522
11	<u>HENDERSON</u>	B102	NORTH ROBARDS	0209	<u>523</u>
12	HENDERSON	B102	NORTH ROBARDS	0209	<u>539</u>
13	HENDERSON	B102	NORTH ROBARDS	0209	540
14	<u>HENDERSON</u>	B102	NORTH ROBARDS	0209	541
15	HENDERSON	B102	NORTH ROBARDS	0209	542
16	HENDERSON	C102	CAIRO		
17	<u>HENDERSON</u>	C102	CAIRO	0209	504
18	HENDERSON	C102	CAIRO	0209	505
19	<u>HENDERSON</u>	C102	CAIRO	0209	506
20	HENDERSON	C102	CAIRO	0209	507
21	HENDERSON	C102	CAIRO	0209	508
22	HENDERSON	C102	CAIRO	0209	509
23	HENDERSON	C102	CAIRO	0209	511
24	HENDERSON	C102	CAIRO	0209	512
25	HENDERSON	C102	CAIRO	0209	<u>513</u>
26	HENDERSON	C102	CAIRO	0209	514
27	HENDERSON	C102	CAIRO	0209	515

05/16/2022

22-CI-00047

1	HENDERSON	C102	CAIRO	0209 516	
2	<u>HENDERSON</u>	C102	CAIRO	0209 517	
3	HENDERSON	C102	CAIRO	0209 518	
4	HENDERSON	C102	CAIRO	0209 519	
5	HENDERSON	C102	CAIRO	0209 520	
6	HENDERSON	C102	CAIRO	0209 524	
7	HENDERSON	C102	CAIRO	0209 525	
8	<u>HENDERSON</u>	C102	CAIRO	0209 526	
9	<u>HENDERSON</u>	C102	CAIRO	0209 527	
10	<u>HENDERSON</u>	C102	CAIRO	0209 528	
11	<u>HENDERSON</u>	C102	CAIRO	0209 529	
12	<u>HENDERSON</u>	C102	CAIRO	0209 530	
13	HENDERSON	C102	CAIRO	0209 531	
14	HENDERSON	C102	CAIRO	0209 532	
15	<u>HENDERSON</u>	C102	CAIRO	0209 533	
16	HENDERSON	C102	CAIRO	0209 538	
17	HENDERSON	C102	CAIRO	0209 599	
18	HENDERSON	C102	CAIRO	0209 599	
19	HENDERSON	C102	CAIRO	0209 609	0202
20	HENDERSON	C102	CAIRO	0209 615	0202
21	HENDERSON	C103	NORTH CORYDON		•
22	HENDERSON	C103	NORTH CORYDON	0209161	0202
23	HENDERSON	C103	NORTH CORYDON	0209 163	
24	HENDERSON	C103	NORTH CORYDON	0209 164	
25	HENDERSON	C103	NORTH CORYDON	0209 165A	
26	HENDERSON	C103	NORTH CORYDON	0209 165B	
27	HENDERSON	C103	NORTH CORYDON	0209 166A	
	A CONTRACTOR OF THE PARTY OF TH	C103	TORTH CONTDO	<u> </u>	•

1	HENDERSON	C103	NORTH CORYDON	0209 166B	
2	HENDERSON	C103	NORTH CORYDON	0209 167A	
3	<u>HENDERSON</u>	C103	NORTH CORYDON	0209 167B	
4	HENDERSON	C103	NORTH CORYDON	0209 168	
5	HENDERSON	C103	NORTH CORYDON	0209 169	
6	HENDERSON	C103	NORTH CORYDON	0209 170	
7	HENDERSON	C103	NORTH CORYDON	0209 171	
8	HENDERSON	C103	NORTH CORYDON	0209 172	
9	HENDERSON	C103	NORTH CORYDON	0209 173	
10	HENDERSON	C103	NORTH CORYDON	0209 174	
11	HENDERSON	C103	NORTH CORYDON	0209 232	0201
12	HENDERSON	C103	NORTH CORYDON	0209 234	
13	HENDERSON	C103	NORTH CORYDON	0209 235	
14	HENDERSON	C103	NORTH CORYDON	0209 236	
15	HENDERSON	C103	NORTH CORYDON	0209 237 <u>A</u>	
16	HENDERSON	C103	NORTH CORYDON	0209 237B	
17	HENDERSON	C103	NORTH CORYDON	0209 238	
18	HENDERSON	C103	NORTH CORYDON	0209 239A	
19	HENDERSON	C103	NORTH CORYDON	0209 239R	
20	HENDERSON	C103	NORTH CORYDON	0209 240A	
21	HENDERSON	<u>C103</u>	NORTH CORYDON	0209 240B	
22	HENDERSON	C103	NORTH CORYDON	0209 320	
23	HENDERSON	C103	NORTH CORYDON	0209 321	
24	HENDERSON	C103	NORTH CORYDON	0209 356	
25	HENDERSON	C103	NORTH CORYDON	0209 357	
26	HENDERSON	C103	NORTH CORYDON	0209 358	
27	HENDERSON	C103	NORTH CORYDON	0209 359	

Filed

1	<u>HENDERSON</u>	C103	NORTH CORYDON	0209 360	
2	HENDERSON	C103	NORTH CORYDON	0209 602	
3	HENDERSON	C103	NORTH CORYDON	0209 603	
4	<u>HENDERSON</u>	C103	NORTH CORYDON	0209 604	
5	HENDERSON	C103	NORTH CORYDON	0209 605	
6	HENDERSON	C103	NORTH CORYDON	0209 606	
7	HENDERSON	C103	NORTH CORYDON	0209 607	
8	HENDERSON	C103	NORTH CORYDON	0209 608	
9	<u>HENDERSON</u>	C103	NORTH CORYDON	0209 609	0201
10	HENDERSON	C103	NORTH CORYDON	0209 610	
11	HENDERSON	C103	NORTH CORYDON	0209 611	
12	HENDERSON	C103	NORTH CORYDON	0209 612	
13	HENDERSON	C103	NORTH CORYDON	0209 613	
14	HENDERSON	C103	NORTH CORYDON	0209 614	
15	HENDERSON	C103	NORTH CORYDON	0209 615	0201
16	HENDERSON	C103	NORTH CORYDON	0209 616	
17	<u>HENDERSON</u>	C103	NORTH CORYDON	0209 643	
18	<u>HENDERSON</u>	C103	NORTH CORYDON	0209 644	
19	HENDERSON	C103	NORTH CORYDON	0209 647	
20	HENDERSON	C103	NORTH CORYDON	0209 648	
21	HENDERSON	C103	NORTH CORYDON	0209 650	
22	HENDERSON	C103	NORTH CORYDON	0209 701	
23	HENDERSON	C103	NORTH CORYDON	0209 702	
24	HENDERSON	C103	NORTH CORYDON	0209 703	
25	HENDERSON	C103	NORTH CORYDON	0209 704	
26	HENDERSON	C103	NORTH CORYDON	0209 705	
27	HENDERSON	C103	NORTH CORYDON	0209 707	

1	HENDERSON	C103	NORTH CORYDON	0209	<i>708</i>	
2	HENDERSON	C103	NORTH CORYDON	0209	<u>709</u>	
3	HENDERSON	C103	NORTH CORYDON	0209	710	
4	HENDERSON	C103	NORTH CORYDON	0209	<i>711</i>	
5	HENDERSON	C103	NORTH CORYDON	0209	<u>714</u>	
6	HENDERSON	C103	NORTH CORYDON	0209	<i>715</i>	
7	<u>HENDERSON</u>	C103	NORTH CORYDON	0209	716	
8	HENDERSON	C103	NORTH CORYDON	0209	717	
9	<u>HENDERSON</u>	C103	NORTH CORYDON	0209	719	
10	HENDERSON	C103	NORTH CORYDON	0209	<u>720</u>	
11	HENDERSON	C103	NORTH CORYDON	0209	723	
12	HENDERSON	C103	NORTH CORYDON	0209	724	
13	HENDERSON	C103	NORTH CORYDON	0209	<u>725</u>	
14	<u>HENDERSON</u>	<u>C103</u>	NORTH CORYDON	0209	<u>726</u>	
15	HENDERSON	C103	NORTH CORYDON	0209	<i>727</i>	
16	HENDERSON	C103	NORTH CORYDON	0209	728	
17	HENDERSON	C103	NORTH CORYDON	0209	<u>729</u>	
18	HENDERSON	C103	NORTH CORYDON	0209	730	
19	HENDERSON	C103	NORTH CORYDON	0209	733	
20	HENDERSON	C103	NORTH CORYDON	0209	734	
21	HENDERSON	C104	SOUTH CORYDON			
22	HENDERSON	C105	SMITH MILLS			
23	HENDERSON	C106	GENEVA			
24	HENDERSON	C106	GENEVA	0209	101	
25	HENDERSON	C106	GENEVA	0209	102	
26	<u>HENDERSON</u>	C106	GENEVA	0209	120	0202
27	HENDERSON	C106	GENEVA	0209	122	

1	HENDERSON	C106	GENEVA	0209 123	
2	HENDERSON	C106	GENEVA	0209 124 02	<u>02</u>
3	HENDERSON	C106	GENEVA	0209 127	
4	HENDERSON	C106	GENEVA	0209 129	
5	HENDERSON	C106	GENEVA	0209 199	
6	<u>HENDERSON</u>	C106	GENEVA	0209 199	
7	HENDERSON	C106	GENEVA	0209 199 02	02
8	<u>HENDERSON</u>	C106	GENEVA	0209 201	
9	HENDERSON	C106	GENEVA	0209 202	
10	HENDERSON	C106	GENEVA	0209 203	
11	HENDERSON	C106	GENEVA	0209 204	
12	HENDERSON	C106	GENEVA	0209 205	
13	HENDERSON	C106	GENEVA	0209 206	
14	HENDERSON	C106	GENEVA	0209 207	
15	HENDERSON	C106	GENEVA	0209 208	
16	HENDERSON	C106	GENEVA	0209 209	
17	HENDERSON	C106	GENEVA	0209 212	
18	HENDERSON	C106	GENEVA	0209 213	
19	<u>HENDERSON</u>	C106	GENEVA	0209 214	
20	HENDERSON_	C106	GENEVA	0209 215	
21	HENDERSON	C106	GENEVA	0209 217	
22	HENDERSON	C106	GENEVA	0209 218	
23	HENDERSON_	C106	GENEVA	0209 219	
24	HENDERSON	C106	GENEVA	0209 220	
25	HENDERSON	C106	GENEVA	0209 221 020	2
26	HENDERSON	C106	GENEVA	0209 222	-
27	HENDERSON	C106	GENEVA	0209 223	
			- STREET STREET	VAV7	

1	HENDERSON	C106	GENEVA	0209	224	
2	<u>HENDERSON</u>	C106	GENEVA	0209	225	
3	HENDERSON		GENEVA	0209	226	
4	HENDERSON	C106	GENEVA	0209	227	
5	HENDERSON	C106	GENEVA	0209	228	
6	<u>HENDERSON</u>	C106	GENEVA	0209	229	
7	<u>HENDERSON</u>	C106	GENEVA	0209	<u> 230</u>	
8	<u>HENDERSON</u>	C106	GENEVA	0209	231	
9	<u>HENDERSON</u>	C106	GENEVA	0209	232 0202	
10	<u>HENDERSON</u>	C106	GENEVA	0209	233	
11	<u>HENDERSON</u>	C106	GENEVA	0209	263	
12	<u>HENDERSON</u>	C106	GENEVA	0209	264	
13	HENDERSON	C106	GENEVA	0209	299	
14	HENDERSON	C106	GENEVA	0209	299	
15	HENDERSON	C106	GENEVA	0209	299	
16	HENDERSON	C106	GENEVA	0209	299	
17	HENDERSON	C106	GENEVA	0209	299	
18	<u>HENDERSON</u>	C106	GENEYA	0209	299	
19	HENDERSON	C106	GENEVA	0209	299	
20	HENDERSON	C106	GENEVA	0209	<u> 299</u>	
21	<u>UNION</u>	P.I.				
22	WEBSTER					
23	SECTION	8. KRS	5.208 IS REPEALED	AND REENACTE	ED TO READ A	S
24	FOLLOWS:					93
25	The Eighth Rep	resentative	District shall consist o	f the following terri	tory:	
26				<u></u>	-CENSUS	
27	COUNTY	PREC SI	ECT NAME	TRACT	BLCK SECT	

Filed

1	<u>CHRISTIAN</u>				
2	CHRISTIAN	A101	<u>COURTHOUSE</u>		
3	<u>CHRISTIAN</u>	A101	COURTHOUSE	2001	202
4	CHRISTIAN	A101	COURTHOUSE	2001	203
5	CHRISTIAN	A101	COURTHOUSE	2001	204
6	CHRISTIAN	A101	COURTHOUSE	2001	205
7	CHRISTIAN	A101	COURTHOUSE	2001	208
8	CHRISTIAN	A101	COURTHOUSE	2001	209
9	CHRISTIAN	A101	COURTHOUSE	2001	210
10	<u>CHRISTIAN</u>	A101	COURTHOUSE	2001	214
11	CHRISTIAN	A101	COURTHOUSE	2001	215
12	CHRISTIAN	A101	COURTHOUSE	2001	216
13	<u>CHRISTIAN</u>	B101	MIDDLE SCHOOL		
14	CHRISTIAN	B101	MIDDLE SCHOOL	2002	206
15	CHRISTIAN	B101	MIDDLE SCHOOL	2002	209
16	<u>CHRISTIAN</u>	B101	MIDDLE SCHOOL	2002	210
17	<u>CHRISTIAN</u>	B101	MIDDLE SCHOOL	2002	211
18	<u>CHRISTIAN</u>	B101	MIDDLE SCHOOL	2002	212
19	CHRISTIAN	B101	MIDDLE SCHOOL	2002	213
20	CHRISTIAN	B101	MIDDLE SCHOOL	2002	214
21	CHRISTIAN	B101	MIDDLE SCHOOL	2002	215
22	CHRISTIAN	B101	MIDDLE SCHOOL	2002	216
23	CHRISTIAN	B101	MIDDLE SCHOOL	2002	217
24	<u>CHRISTIAN</u>	B101	MIDDLE SCHOOL	2002	218
25	CHRISTIAN	B101	MIDDLE SCHOOL	2002	219
26	<u>CHRISTIAN</u>	B101	MIDDLE SCHOOL	2002	220
27	CHRISTIAN	_B101	MIDDLE SCHOOL	2002	221

1	CHRISTIAN	B101	MIDDLE SCHOOL	2002 222	
2	CHRISTIAN	B101	MIDDLE SCHOOL	2002 301	
3	<u>CHRISTIAN</u>	B101	MIDDLE SCHOOL	2002 302	
4	CHRISTIAN	B101	MIDDLE SCHOOL	2002 303	0202
5	CHRISTIAN	<u>B</u> 101	MIDDLE SCHOOL	2002 304	
6	CHRISTIAN	B101	MIDDLE SCHOOL	2002 305	
7	<u>CHRISTIAN</u>	<u>B101</u>	MIDDLE SCHOOL	2002 307	
8	CHRISTIAN	B101	MIDDLE SCHOOL	2002 309	
9	<u>CHRISTIAN</u>	B101	MIDDLE SCHOOL	2002 310	
10	CHRISTIAN	B101	MIDDLE SCHOOL	2002 311	
11	CHRISTIAN	B101	MIDDLE SCHOOL	2002 312	
12	CHRISTIAN	B101	MIDDLE SCHOOL	2002 313	
13	CHRISTIAN	B101	MIDDLE SCHOOL	2002 314	
14	<u>CHRISTIAN</u>	B101	MIDDLE SCHOOL	2002 315	0202
15	CHRISTIAN	B101	MIDDLE SCHOOL	2002 316	
16	<u>CHRISTIAN</u>	B101	MIDDLE SCHOOL	2002 317	
17	<u>CHRISTIAN</u>	B102	ARMORY		
18	CHRISTIAN	B102	ARMORY	2002 101	
19	<u>CHRISTIAN</u>	B102	ARMORY	2002 102	
20	<u>CHRISTIAN</u>	B102	ARMORY	2002 103	
21	<u>CHRISTIAN</u>	B102	ARMORY	2002 104	
22	<u>CHRISTIAN</u>	B102	ARMORY	2002 201	
23	<u>CHRISTIAN</u>	B102	ARMORY	2002 202	
24	CHRISTIAN	B102	ARMORY	2002 203	
25	CHRISTIAN	B102	ARMORY	2002 204	
26	<u>CHRISTIAN</u>	B102	ARMORY	2002 205	
27	<u>CHRISTIAN</u>	B102	ARMORY	2002 207	

05/16/2022

-1	
ų	of 000530
	5
	ò
ı	2
-1	7
1	C
-1	œ
	00015
	5
	ĕ
-1	C
4	i.
-1	H
- 8	2
	136R#2C53
	Č
	2
1	2
1	3
-1	3
٠	-F136R
	Ξ
	Ξ
g	2-AR11
-[⋖
ł	9
Ę	O
	16
	7
	5
-{	Ň
1	ď
4	3
6	48A67362-5797-4699
	ŀ
	9
e	Z
1	AS
-1	

L	J
	_
	1
	_

EXH: 000084 of 000384

1	<u>CHRISTIAN</u>	<u>B102</u>	ARMORY	2002	208
2	CHRISTIAN	B102	ARMORY	2002	223
3	CHRISTIAN	B102	ARMORY	2092	224
4	CHRISTIAN	B102	ARMORY	2002	225
5	CHRISTIAN	B102	ARMORY	2008	101
6	CHRISTIAN	B102	ARMORY	2008	102
7	CHRISTIAN	B102	ARMORY	2008	103
8	CHRISTIAN	B102	ARMORY	2008	104
9	CHRISTIAN	B102	ARMORY	2008	105
10	<u>CHRISTIAN</u>	B102	ARMORY	2008	106
11	<u>CHRISTIAN</u>	B102	ARMORY	2008	107
12	<u>CHRISTIAN</u>	B102	ARMORY	2008	108
13	CHRISTIAN	B102	ARMORY	2008	109
14	CHRISTIAN	B102	ARMORY	2008	
15	CHRISTIAN	B102	ARMORY	2008	ш
16	CHRISTIAN	B102	ARMORY	2008	112
17	<u>CHRISTIAN</u>	B102	ARMORY	2008	113
18	CHRISTIAN	B102	ARMORY	2008	114
19	CHRISTIAN	B102	ARMORY	2008	115
20	CHRISTIAN	B102	ARMORY	2008	. 116
21	<u>CHRISTIAN</u>	R102	ARMORY	2008	117
22	<u>CHRISTIAN</u>	B102	ARMORY	2008	201
23	<u>CHRISTIAN</u>	B102	ARMORY	2008	202
24	<u>CHRISTIAN</u>	B102	ARMORY	2008	203
25	CHRISTIAN	B102	ARMORY	2008	204
26	<u>CHRISTIAN</u>	B102	ARMORY	2008	205
27	CHRISTIAN	B102	ARMORY	2008	207
			D 70 4400		

1	<u>CHRISTIAN</u>	B103	CONSOLATION	
2	<u>CHRISTIAN</u>	<u> </u>	SECOND BAPTIST ACTIVITIES	
3	CHRISTIAN	C101	SECOND BAPTIST ACTIVITIES 2001 219	
4	CHRISTIAN	C101	SECOND BAPTIST ACTIVITIES 2001 220	
5	CHRISTIAN	C101	SECOND BAPTIST ACTIVITIES 2001 221	
6	CHRISTIAN	C101	SECOND BAPTIST ACTIVITIES 2001 224	
7	<u>CHRISTIAN</u>	C101	SECOND BAPTIST ACTIVITIES 2001 225	
8	CHRISTIAN	C101	SECOND BAPTIST ACTIVITIES 2001 226	
9	CHRISTIAN		SECOND BAPTIST ACTIVITIES 2001 229	
10	<u>CHRISTIAN</u>	C101	SECOND BAPTIST ACTIVITIES 2001 230	
11	CHRISTIAN	C101	SECOND BAPTIST ACTIVITIES 2001 233	
12	CHRISTIAN	C101	SECOND BAPTIST ACTIVITIES 2001 234	
13	<u>CHRISTIAN</u>	<u> </u>	SECOND BAPTIST ACTIVITIES 2001 235	
14	CHRISTIAN	C101	SECOND BAPTIST ACTIVITIES 2001 236	
15	<u>CHRISTIAN</u>	C101	SECOND BAPTIST ACTIVITIES 2001 237	
16	CHRISTIAN	C101	SECOND BAPTIST ACTIVITIES 2001 238	0202
17	CHRISTIAN	C101	SECOND BAPTIST ACTIVITIES 2001 241	
18	CHRISTIAN	C101	SECOND BAPTIST ACTIVITIES 2001 242	
19	CHRISTIAN	C101	SECOND BAPTIST ACTIVITIES 2001 243	
20	CHRISTIAN	<u>C101</u>	SECOND BAPTIST ACTIVITIES 2001 244	
21	CHRISTIAN	C101	SECOND BAPTIST ACTIVITIES 2001 245	
22	CHRISTIAN	C101	SECOND BAPTIST ACTIVITIES 2001 246	
23	CHRISTIAN	C101	SECOND BAPTIST ACTIVITIES 2001 249	
24	CHRISTIAN	<u> </u>	SECOND BAPTIST ACTIVITIES 2001 251	
25	CHRISTIAN	<u>C101</u>	SECOND BAPTIST ACTIVITIES 2001 287	
26	CHRISTIAN		SECOND BAPTIST ACTIVITIES 2001 288	
27	CHRISTIAN	C101	SECOND BAPTIST ACTIVITIES 2002 303	0201
		· · · · · · · · · · · · · · · · · · ·		

	330		
1	<u>CHRISTIAN</u>	<u> C101</u>	SECOND BAPTIST ACTIVITIES 2002 306
2	<u>CHRISTIAN</u>	C101	SECOND BAPTIST ACTIVITIES 2002 308
3	CHRISTIAN	C101	SECOND BAPTIST ACTIVITIES 2002 315 0201
4	CHRISTIAN	C101	SECOND BAPTIST ACTIVITIES 2002 318
5	CHRISTIAN	C]0]	SECOND BAPTIST ACTIVITIES 2002 319
6	CHRISTIAN	C101	SECOND BAPTIST ACTIVITIES 2002 320
7	CHRISTIAN	<u>C101</u>	SECOND BAPTIST ACTIVITIES 2002 321
8	CHRISTIAN	C101	SECOND BAPTIST ACTIVITIES 2002 322
9	CHRISTIAN	C101	SECOND BAPTIST ACTIVITIES 2002 323
10	CHRISTIAN	C101	SECOND BAPTIST ACTIVITIES 2002 324
11	CHRISTIAN	C[0]	SECOND BAPTIST ACTIVITIES 2002 325
12	CHRISTIAN	C101	SECOND BAPTIST ACTIVITIES 2002 326
13	CHRISTIAN	C101	SECOND BAPTIST ACTIVITIES 2002 327
14	<u>CHRISTIAN</u>	C101	SECOND BAPTIST ACTIVITIES 2002 328
15	<u>CHRISTIAN</u>	C101	SECOND BAPTIST ACTIVITIES 2002 329
16	CHRISTIAN	C101	SECOND BAPTIST ACTIVITIES 2002 330
17	CHRISTIAN	C101	SECOND BAPTIST ACTIVITIES 2002 331
18	CHRISTIAN	C101	SECOND BAPTIST ACTIVITIES 2002 332
19	CHRISTIAN	C101	SECOND BAPTIST ACTIVITIES 2002 333
20	CHRISTIAN	C101	SECOND BAPTIST ACTIVITIES 2002 334
21	CHRISTIAN	C101	SECOND BAPTIST ACTIVITIES 2002 335
22	CHRISTIAN	C101	SECOND BAPTIST ACTIVITIES 2002 336
23	CHRISTIAN	C101	SECOND BAPTIST ACTIVITIES 2002 337
24	CHRISTIAN	C101	SECOND BAPTIST ACTIVITIES 2002 338
25	CHRISTIAN	C101	SECOND BAPTIST ACTIVITIES 2002 339
26	CHRISTIAN	C101	SECOND BAPTIST ACTIVITIES 2002 340
27	CHRISTIAN	C101	SECOND BAPTIST ACTIVITIES 2002 341

1	<u>CHRISTIAN</u>	C101	SECOND BAPTIST ACTIVITIES	2002	342
2	CHRISTIAN	C101	SECOND BAPTIST ACTIVITIES	2002	<u>343</u>
3	CHRISTIAN	C101	SECOND BAPTIST ACTIVITIES	2002	<u> 344</u>
4	CHRISTIAN	C101	SECOND BAPTIST ACTIVITIES	2002	345
5	CHRISTIAN	C101	SECOND BAPTIST ACTIVITIES	2002	<u>346</u>
6	CHRISTIAN	C101	SECOND BAPTIST ACTIVITIES	2002	347
7	CHRISTIAN	C101	SECOND BAPTIST ACTIVITIES	2002	<i>348</i>
8	CHRISTIAN	C102	<u>INDIAN HILLS</u>		
9	CHRISTIAN	C103	FRIENDSHIP HOUSE 1		
10	CHRISTIAN	C104	SQUARE DEAL		
11	CHRISTIAN	C105	SINKING FORK SCHOOL		
12	CHRISTIAN	D101	FRIENDSHIP HOUSE 2		
13	<u>CHRISTIAN</u>	D102	MILLBROOKE SCHOOL		
14	<u>CHRISTIAN</u>	D103	LUTHERAN CHURCH		
15	<u>CHRISTIAN</u>	D104	<u>HERNDON</u>		
16	<u>CHRISTIAN</u>	D105	LAFAYETTE		
17	CHRISTIAN	D106	ROEDERS		
18	CHRISTIAN	E101	HANCOCK-COOPER		
19	<u>CHRISTIAN</u>	E101	HANCOCK-COOPER	2001	315
20	<u>CHRISTIAN</u>	E101	HANCOCK-COOPER	2001	316
21	CHRISTIAN	E101	HANCOCK-COOPER	2001	317
22	<u>CHRISTIAN</u>	E101	HANCOCK-COOPER	2001	318
23	CHRISTIAN	E101	HANCOCK-COOPER	2001	<u>319</u>
24	CHRISTIAN	E101	HANCOCK-COOPER	2001	320
25	CHRISTIAN	E101	HANCOCK-COOPER	2001	321
26	CHRISTIAN	E101		2001	<u> 323</u>
27	CHRISTIAN	E101		2001	<u> 325</u>
41	VIIII VIII VIII VIII VIII VIII VIII VI				

1	<u>CHRISTIAN</u>	E101	HANCOCK-COOPER	2001 326	
2	CHRISTIAN	E101	HANCOCK-COOPER	2001 327	
3	CHRISTIAN	E101	HANCOCK-COOPER	2001 328	
4	<u>CHRISTIAN</u>	E101	HANCOCK-COOPER	2001 329	
5	<u>CHRISTIAN</u>	E101	HANCOCK-COOPER	2005 101	
6	<u>CHRISTIAN</u>	E101	HANCOCK-COOPER	2005 102	0202
7	<u>CHRISTIAN</u>	E101	HANCOCK-COOPER	2005 103	
8	CHRISTIAN	E101	HANCOCK-COOPER	2005 104	
9	CHRISTIAN	E101	HANCOCK-COOPER	2005 105	
10	CHRISTIAN	E101	HANCOCK-COOPER	2005 114	
11	CHRISTIAN	E101	HANCOCK-COOPER	2005 115	
12	CHRISTIAN	E101	HANCOCK-COOPER	2005 116	
13	CHRISTIAN	E102	BAPTIST LIFE CENTER		
14	CHRISTIAN	E102	BAPTIST LIFE CENTER	2001 238	0201
15	<u>CHRISTIAN</u>	E102	BAPTIST LIFE CENTER	2001 239	
16	CHRISTIAN	E102	BAPTIST LIFE CENTER	2001 240	
17	CHRISTIAN	E102	BAPTIST LIFE CENTER	2001 250	
18	<u>CHRISTIAN</u>	E102	BAPTIST LIFE CENTER	2001 252	
19	CHRISTIAN	E102	BAPTIST LIFE CENTER	2001 254	
20	<u>CHRISTIAN</u>	E102	BAPTIST LIFE CENTER	2001 255	
21	<u>CHRISTIAN</u>	E102	BAPTIST LIFE CENTER	2001 256	
22	CHRISTIAN	E102	BAPTIST LIFE CENTER	2001 258	
23	<u>CHRISTIAN</u>	Ei02	BAPTIST LIFE CENTER	2001 259	2
24	CHRISTIAN	E102	BAPTIST LIFE CENTER	2001 260	
25	<u>CHRISTIAN</u>	E102	BAPTIST LIFE CENTER	2001 261	10
26	<u>CHRISTIAN</u>	E102	BAPTIST LIFE CENTER	2001 262	
27	<u>CHRISTIAN</u>	E102	BAPTIST LIFE CENTER	2001 263	

Amy Feldman, Franklin Circuit Clerk

1	<u>CHRISTIAN</u>	E102	BAPTIST LIFE CENTER	2001	264	
2	CHRISTIAN	E102	BAPTIST LIFE CENTER	2001	265	
3	CHRISTIAN	E102	BAPTIST LIFE CENTER	2001	268	
4	CHRISTIAN	E102	BAPTIST LIFE CENTER	2001	269	
5	CHRISTIAN	E102	BAPTIST LIFE CENTER	2001	270	
6	CHRISTIAN	E102	BAPTIST LIFE CENTER	2001	<u> 271</u>	
7	CHRISTIAN	E102	BAPTIST LIFE CENTER	2001	272	
8	CHRISTIAN	E102	BAPTIST LIFE CENTER	2001	<u> 273</u>	
9	CHRISTIAN	E102	BAPTIST LIFE CENTER	2001	<u> 274</u>	
10	<u>CHRISTIAN</u>	E102	BAPTIST LIFE CENTER	2001	283	
11	<u>CHRISTIAN</u>	E102	BAPTIST LIFE CENTER	2001	285	
12	CHRISTIAN	E102	BAPTIST LIFE CENTER	2001	286	
13	<u>CHRISTIAN</u>	E102	BAPTIST LIFE CENTER	2001	289	
14	CHRISTIAN	E103	MORNINGSIDE SCHOOL			
15	CHRISTIAN	F103	ST. ELMO			
16	CHRISTIAN	F103	ST. ELMO	2014	125	
17	CHRISTIAN	F103	ST. ELMO	2014	126	
18	CHRISTIAN	F103	ST. ELMO	2014	127	
19	CHRISTIAN	F103	ST, ELMO	2014	133	0202
20	CHRISTIAN	F103	ST. ELMO	2014	134	
21	<u>CHRISTIAN</u>	F103	ST. ELMO	2014	135	0201
22	CHRISTIAN	F103	ST. ELMO	2014_	136	
23	CHRISTIAN	F103	ST. ELMO	2014	137	
24	<u>CHRISTIAN</u>	F103	ST. ELMO	2014	<u>138</u>	
25	<u>CHRISTIAN</u>	F103	ST. ELMO	2014	<u>139</u>	
26	<u>CHRISTIAN</u>	F103	ST. ELMO	2014	140	
27	CHRISTIAN	F103	ST. ELMO	2014	<u> 141</u>	
			Dago 84 of 292			

Filed

1	<u>CHRISTIAN</u>	F103	ST. ELMO	2014	210	0302
2	CHRISTIAN	F103	ST. ELMO	2014	210	0303
3	CHRISTIAN	F103	ST. ELMO	2014	268	
4	CHRISTIAN	F103	ST. ELMO	2014	269	
5	<u>CHRISTIAN</u>	F103	ST. ELMO	2014	270	
6	<u>CHRISTIAN</u>	F103	ST. ELMO	2014	271B	0202
7	CHRISTIAN	F103	ST. ELMO	2014	272B	
8	CHRISTIAN	F103	ST. ELMO	2014	273	
9	CHRISTIAN	F103	ST. ELMO	2014	274A	
10	CHRISTIAN	F103	ST. ELMO	2014	274B	
11	<u>CHRISTIAN</u>	F103	ST. ELMO	2014	<u> 275</u>	
12	CHRISTIAN	F103	ST. ELMO	2014	<u> 276</u>	
13	CHRISTIAN	F103	ST. ELMO	2014	<u> 281</u>	
14	CHRISTIAN	F103	ST. ELMO	2014	282	
15	<u>CHRISTIAN</u>	F103	ST. ELMO	2014	299	
16	CHRISTIAN	G102	SKYLINE DRIVE			
17	<u>CHRISTIAN</u>	G102	SKYLINE DRIVE	_2005	117	
18	CHRISTIAN	G102	SKYLINE DRIVE	2005	129	
19	CHRISTIAN	G102	SKYLINE DRIVE	2005	<u>130</u>	
20	CHRISTIAN	G102	SKYLINE DRIVE	2005	131	
21	CHRISTIAN	G103	<u>MORRIS</u>			
22	<u>CHRISTIAN</u>	G103	MORRIS	2003	201	0201
23	CHRISTIAN	G103	MORRIS	2003	202	
24	CHRISTIAN	G103	MORRIS	2003	203	
25	<u>CHRISTIAN</u>	G103	MORRIS	2003	204	
26	CHRISTIAN	G103	MORRIS	2003	205	
27	CHRISTIAN	G103	MORRIS	2003	206	

Amy Feldman, Franklin Circuit Clerk

1	<u>CHRISTIAN</u>	G103	MORRIS	2003 207	
2	CHRISTIAN	G103	MORRIS	2003 208	
3	CHRISTIAN	G103	MORRIS	2003 211	
4	<u>CHRISTIAN</u>	G103	MORRIS	2003 212	
5	CHRISTIAN	G103	MORRIS	2003 213	
6	<u>CHRISTIAN</u>	G103	MORRIS	2003 215	
7	<u>CHRISTIAN</u>	G103	MORRIS	2003 301	
8	CHRISTIAN	G103	MORRIS	2003 302	
9	CHRISTIAN	G103	MORRIS	2003 303	0202
10	CHRISTIAN	G103	MORRIS	2003 305A	0202
11	<u>CHRISTIAN</u>	G103	MORRIS	2003 305B	
12	CHRISTIAN	G103	MORRIS	2003 402	
13	CHRISTIAN	G103	MORRIS	2003 403	
14	CHRISTIAN	G103	MORRIS	2012 218	0201
15	CHRISTIAN	G103	MORRIS	2012 230	
16	<u>CHRISTIAN</u>	H101	LAMB'S GARAGE		
17	<u>CHRISTIAN</u>	H101	LAMB'S GARAGE	2009 110	
18	CHRISTIAN	H101	LAMB'S GARAGE	2009 111	
19	CHRISTIAN	H101	LAMB'S GARAGE	2009 112	
20	CHRISTIAN	H101	LAMB'S GARAGE	2009 113	0302
21	CHRISTIAN	H101	LAMB'S GARAGE	2009 113	0303
22	<u>CHRISTIAN</u>	H101	LAMB'S GARAGE	2009 115	
23	CHRISTIAN	H101	LAMB'S GARAGE	2009 116	
24	CHRISTIAN	H101	LAMB'S GARAGE	2009 117	
25	<u>CHRISTIAN</u>	H101	LAMB'S GARAGE	2009 118	
26	CHRISTIAN	H101	LAMB'S GARAGE	2009 152	
27	<u>CHRISTIAN</u>	H101	LAMB'S GARAGE	2012 147	

- 1	-
- 6	-
	-
	00053
	5
	0
	0
- 8	C
- 1	7
- 1	4
- 1	Q
- 4	
. 1	ŀΝ
	9
	00
	0
	$\overline{}$
-	-
- 61	4
- 3	
- 61	1.0
- 11	100
- 0	MA.
- 4	رمها
	10
	BF2C
	$\mathbf{\mathcal{C}}$
	\sim
- 6	ėь.
- 81	00
- 11	100
- 81	9
- 11	CD
- 15	136
	Till
	~
	÷
	`
	-
- 81	100
- 1	d
- 61	
-1	d
- 81	3
- 70	-
	9
	স
	ν,
- 49	<u>.</u>
1	N
- 31	LO
- 11	1
- 1	CN
-6	6
-	67362
	K.
	12
_	⋖
-6	48
- 3	7
-1	4

00384
000089 of 000384
O: HXH

1	CHRISTIAN	<u> H101</u>	LAMB'S GARAGE	2012	164
2	CHRISTIAN	<u> H101 </u>	LAMB'S GARAGE	2012	165
3	CHRISTIAN	H101	LAMB'S GARAGE	2012	166
4	<u>CHRISTIAN</u>	H101	LAMB'S GARAGE	2012	167
5	CHRISTIAN	H101	LAMB'S GARAGE	2012	168
6	CHRISTIAN	H102	WEST CROFTON		
7	CHRISTIAN	H103	EAST CROFTON		
8	CHRISTIAN	H104	PILOT ROCK		
9	CHRISTIAN	H104	PILOT ROCK	2012	169
10	CHRISTIAN	H104	PILOT ROCK	2012	220
11	CHRISTIAN	X001	CAMPBELL MILITARY RES.		
12	<u>CHRISTIAN</u>	X002	CAMPBELL MILITARY RES.		
13	CHRISTIAN	X003	CAMPBELL MILITARY RES.		
14	<u>CHRISTIAN</u>	X004	CAMPBELL MILITARY RES.		
15	CHRISTIAN	X005	CAMPBELL MILITARY RES.		
16	CHRISTIAN	X906	CAMPBELL MILITARY RES.		
17	CHRISTIAN	X 00 7	CAMPBELL MILITARY RES.		
18	CHRISTIAN	X008	CAMPBELL MILITARY RES.		
19	CHRISTIAN	X009	CAMPBELL MILITARY RES.		
20	CHRISTIAN	X910	CAMPBELL MILITARY RES.		
21	CHRISTIAN	X@II	CAMPBELL MILITARY RES.		
22	CHRISTIAN	X012	CAMPBELL MILITARY RES.	•	
23	<u>CHRISTIAN</u>	X021	CAMPBELL MILITARY RES.	No. of Co.	
24	CHRISTIAN	Χθ22	CAMPBELL MILITARY RES.		
25	CHRISTIAN	X623	CAMPBELL MILITARY RES.		
26	CHRISTIAN	X024	CAMPBELL MILITARY RES.		
27	<u>CHRISTIAN</u>	X025	CAMPBELL MILITARY RES.		
			Page 97 of 292		

0201

1	CHRISTIAN	X026	CAMPBELL MILITARY	RES.	
2	CHRISTIAN	X027	CAMPBELL MILITARY	RES.	
3	TRIGG				
4	SECTIO	N 9. KRS 5	.209 IS REPEALED AT	ND REENACTED	TO READ AS
5	FOLLOWS:				
6	The Ninth Rep	resentative D	istrict shall consist of the	following territory:	
7				CEN	VSUS
8	COUNTY	PREC SE	CT NAME	TRACT BL	CK SECT
9	CHRISTIAN				
10	<u>CHRISTIAN</u>	A101	COURTHOUSE		
11	CHRISTIAN	_A101	COURTHOUSE	2001 101	0302
12	<u>CHRISTIAN</u>	A101	COURTHOUSE		0303
13	CHRISTIAN	A101	COURTHOUSE	2001 103	<u>1</u>
14	CHRISTIAN	A101	COURTHOUSE	2001 104	Ĺ
15	<u>CHRISTIAN</u>	A101	COURTHOUSE	2001 105	<u> </u>
16	<u>CHRISTIAN</u>	A101	COURTHOUSE	2001 100	Ĺ
17	CHRISTIAN	A101	COURTHOUSE	2001 107	0201
18	CHRISTIAN	A10I	COURTHOUSE	2001 108	0201
19	<u>CHRISTIAN</u>	A101	COURTHOUSE	2001 109	0201
20	CHRISTIAN	A101	COURTHOUSE	2001 116	2
21	CHRISTIAN	A101	COURTHOUSE	2001 11	L
22	CHRISTIAN	A101	COURTHOUSE	2001 112	2
23	CHRISTIAN	A101	COURTHOUSE	2001 113	3
24	CHRISTIAN	A101	COURTHOUSE	2001 114	4

COURTHOUSE

COURTHOUSE

COURTHOUSE

CHRISTIAN

CHRISTIAN

CHRISTIAN

200I

2001

2001

<u> 201</u>

206

25

26

27

1	CHRISTIAN	A101	COURTHOUSE	2001	207
2	CHRISTIAN	A101	COURTHOUSE	2001	211
3	CHRISTIAN	A101	COURTHOUSE	2001	212
4	<u>CHRISTIAN</u>	A101	COURTHOUSE	2001	213
5	CHRISTIAN	A101	COURTHOUSE	2001	217
6	CHRISTIAN	A101	COURTHOUSE	2001	404
7	CHRISTIAN	A101	COURTHOUSE	2001	405
8	CHRISTIAN	A101	COURTHOUSE	2001	406
9	CHRISTIAN	A101	COURTHOUSE	2001	407
10	CHRISTIAN	A101	COURTHOUSE	2001	408
11	CHRISTIAN	A101	COURTHOUSE	2001	409
12	<u>CHRISTIAN</u>	A101	COURTHOUSE	2001	410
13	<u>CHRISTIAN</u>	A101	COURTHOUSE	2001	411
14	<u>CHRISTIAN</u>	A101	COURTHOUSE	2001	412
15	<u>CHRISTIAN</u>	A101	COURTHOUSE	2001	419
16	<u>CHRISTIAN</u>	A101	COURTHOUSE	2001	427
17	<u>CHRISTIAN</u>	A101	COURTHOUSE	2001	428
18	CHRISTIAN	AlOI	COURTHOUSE	2001	429
19	CHRISTIAN	A101	COURTHOUSE	2001	430
20	<u>CHRISTIAN</u>	A101	COURTHOUSE	2001	431
21	CHRISTIAN	_A101	COURTHOUSE	2001	432
22	CHRISTIAN	Aloi	COURTHOUSE	2001	441
23	CHRISTIAN	A101	COURTHOUSE	2001	_442
24	CHRISTIAN	A101	COURTHOUSE	2001	443
25	<u>CHRISTIAN</u>	AlOI	COURTHOUSE	2001	444
26	CHRISTIAN	A101	COURTHOUSE	2001	445
27	CHRISTIAN		COURTHOUSE	2001	440

Amy Feldman, Franklin Circuit Clerk

1	CHRISTIAN	A101	COURTHOUSE	2001	449	
2	CHRISTIAN	A101	COURTHOUSE	2001	450	
3	CHRISTIAN	A101	COURTHOUSE	2001	<u>451</u>	
4	CHRISTIAN	A101	COURTHOUSE	2001	452	
5	CHRISTIAN	A101	COURTHOUSE	2001	<u>453</u>	
6	CHRISTIAN	A101	COURTHOUSE	2001	<u>454</u>	
7	CHRISTIAN	A101	COURTHOUSE	2003	124A	0502
8	CHRISTIAN	A102	FARMERS LOOSE FLOOR			
9	CHRISTIAN	A103	BELMONT SCHOOL			
10	CHRISTIAN	A104	HOPKINSVILLE SIGN CO.			
11	CHRISTIAN	B101	MIDDLE SCHOOL			
12	<u>CHRISTIAN</u>	B101	MIDDLE SCHOOL	2003	107	0401
13	CHRISTIAN	B101	MIDDLE SCHOOL	2003	107	0404
14	CHRISTIAN	B101	MIDDLE SCHOOL	2003	126	
15	CHRISTIAN	B101	MIDDLE SCHOOL	2003	127	0201
16	CHRISTIAN	B102	ARMORY			
17	CHRISTIAN	B102	ARMORY	2003	104	0201
18	CHRISTIAN	B102	ARMORY	2003	107	0403
19	CHRISTIAN	C101	SECOND BAPTIST ACTIVITIE	<u> </u>		
20	CHRISTIAN	C101	SECOND BAPTIST ACTIVITIE	S 2001	218	
21	<u>CHRISTIAN</u>	C101	SECOND BAPTIST ACTIVITIE	S 2001	222	
22	<u>CHRISTIAN</u>	C101	SECOND BAPTIST ACTIVITIE	S 2001	223	
23	<u>CHRISTIAN</u>	C101	SECOND BAPTIST ACTIVITIE	S 2001	227	
24	<u>CHRISTIAN</u>	C101	SECOND BAPTIST ACTIVITIE	ES 2001	228	
25	<u>CHRISTIAN</u>	C101	SECOND BAPTIST ACTIVITIE	S 2001	231	
26	<u>CHRISTIAN</u>		SECOND BAPTIST ACTIVITIE	ES 2001	232	
27	CHRISTIAN	C101	SECOND BAPTIST ACTIVITIE	ES 2001	247	
			D 00 -6202			

Filed

1	Щ
ě	000
	53FF - 000165 of 000530
	53FF - 0001
	36RF2C
	699-AR11-F1
	48A67362-5797-4699-4811
	48A67362-

	_	
۰	900	l.
	₹	Ť
	~	Ä
	ч	Ľ
	u	β
ū	c	9
-	7	5
	2	5
	•	-
	4	
		7
	_	2
ŕ	C	
	22	
	200	
	000	
	0000	
	20000	
	20000	
	200000	
	200000	
	. 00000	
	- 000000 ·	
	- 000003 T	
	VIT - DOODS	

1	<u>CHRISTIAN</u>	C101	SECOND BAPTIST ACTIVITI	ES 2001	248
2	<u>CHRISTIAN</u>	E101	HANCOCK-COOPER		
3	CHRISTIAN	E101	HANCOCK-COOPER	2001	301
4	<u>CHRISTIAN</u>	E101	HANCOCK-COOPER	2001	302
5	CHRISTIAN	E101	HANCOCK-COOPER	2001	<u> 303</u>
6	<u>CHRISTIAN</u>	E101	HANCOCK-COOPER	2001	304
7	CHRISTIAN	E101	HANCOCK-COOPER	2001	305
8	CHRISTIAN	E101	HANCOCK-COOPER	2001	306
9	<u>CHRISTIAN</u>	E101	HANCOCK-COOPER	2001	307
10	CHRISTIAN	E101	HANCOCK-COOPER	2001	308
11	CHRISTIAN	E101	HANCOCK-COOPER	2001	<u> 309</u>
12	CHRISTIAN	E101	HANCOCK-COOPER	2001	<u>310</u>
13	CHRISTIAN	E101	HANCOCK-COOPER	2001	311
14	<u>CHRISTIAN</u>	E101	HANCOCK-COOPER	2001	<u>312</u>
15	CHRISTIAN	E101	HANCOCK-COOPER	2001	<u>313</u>
16	CHRISTIAN	E101	HANCOCK-COOPER	2001	314
17	<u>CHRISTIAN</u>	E101	HANCOCK-COOPER	2001	322
18	<u>CHRISTIAN</u>	E101	HANCOCK-COOPER	2001	324
19	CHRISTIAN	E101	HANCOCK-COOPER	2001	426
20	CHRISTIAN	E101	HANCOCK-COOPER	2001	456
21	<u>CHRISTIAN</u>	E101	HANCOCK-COOPER	2001	458
22	CHRISTIAN	Elot	HANCOCK-COOPER	2001	459
23	CHRISTIAN	E101	HANCOCK-COOPER	2001	460
24	CHRISTIAN	E101	HANCOCK-COOPER	2001	461
25	<u>CHRISTIAN</u>	E101	HANCOCK-COOPER	2001	462
26	CHRISTIAN	ElOI	HANCOCK-COOPER	2001	463
27	CHRISTIAN	E101	HANCOCK-COOPER	2001	464

22-CI-00047

96 RS BR 1359

1	<u>CHRISTIAN</u>	E101	HANCOCK-COOPER	2001	465	
2	<u>CHRISTIAN</u>	E101	HANCOCK-COOPER	2001	466	
3	CHRISTIAN	E101	HANCOCK-COOPER	2001	467	
4	CHRISTIAN	E101	HANCOCK-COOPER	2001	468	
5	CHRISTIAN	E101	HANCOCK-COOPER	2001	469	
6	CHRISTIAN	E101	HANCOCK-COOPER	2001	470	
7	<u>CHRISTIAN</u>	E101	HANCOCK-COOPER	2001	471	
8	<u>CHRISTIAN</u>	E101	HANCOCK-COOPER	2001	472	
9	<u>CHRISTIAN</u>	E101	HANCOCK-COOPER	2001	<u>473</u>	
10	CHRISTIAN	ElOI	HANCOCK-COOPER	2001	<u>474</u>	
11	CHRISTIAN	E101	HANCOCK-COOPER	2001	<u>475</u>	
12	<u>CHRISTIAN</u>	E101	HANCOCK-COOPER	2001	<u>476</u>	
13	<u>CHRISTIAN</u>	E101	HANCOCK-COOPER	2001	479	
l 4	CHRISTIAN	E101	HANCOCK-COOPER	2001	<u>480</u>	
15	CHRISTIAN	E101	HANCOCK-COOPER	2001	<u>481</u>	
16	CHRISTIAN	E101	HANCOCK-COOPER	2001	482	
17	<u>CHRISTIAN</u>	E101	HANCOCK-COOPER	2001	489	
18	CHRISTIAN	E102	BAPTIST LIFE CENTER			
19	CHRISTIAN	E102	BAPTIST LIFE CENTER	2001	257	
20	CHRISTIAN	E104	HOPKINSVILLE HIGH SCHO	OL.		
21	CHRISTIAN	E105	HOPKINSVILLE HIGH SCH #	2		
22	CHRISTIAN	F101	NORTH PEMBROKE	•		
23	CHRISTIAN	F101	NORTH PEMBROKE	2013	101	
24	CHRISTIAN	F101	NORTH PEMBROKE	2013	102	
25	<u>CHRISTIAN</u>	_F101	NORTH PEMBROKE	2013	103	
26	CHRISTIAN	F101	NORTH PEMBROKE	2013	105A	
27	CHRISTIAN	F101	NORTH PEMBROKE	2013	105B	0202

05/16/2022

- 2	- 1
- 6	6
	36
	ú
	ö
-	ō
- 0	0
- 1	4
- 1	0
- 1	1
- 14	赆
	9
	\equiv
	\simeq
-	\simeq
-11	4
- 11	
- 11	EK.
- 0	III.
100	3
	5
	()
	\approx
18	èε.
- 11	7
	17
- 11	9
- 11	cab
-	7
	w
	÷
	÷
- 85	m
- 11	7
ш	4
- 11	di
- 60	0
-	0
	4
	Ţ
- 61	97
-11	17
- 11	49
- 11	C
- 6	9
	3
	~
	9
-	⋖
-10	00
-1	4
- 1	ı

EXH: 000095 of 000384

1	<u>CHRISTIAN</u>	F101	NORTH PEMBROKE	2013 133A
2	CHRISTIAN	F101	NORTH PEMBROKE	2013 133B
3	CHRISTIAN	F101	NORTH PEMBROKE	2013 134A
4	<u>CHRISTIAN</u>	F101	NORTH PEMBROKE	2013 134B
5	CHRISTIAN	F101	NORTH PEMBROKE	2013 135
6	CHRISTIAN	F101	NORTH PEMBROKE	2013 136
7	CHRISTIAN	F101	NORTH PEMBROKE	2013 137
8	CHRISTIAN	F101	NORTH PEMBROKE	2013 138
9	CHRISTIAN	F101	NORTH PEMBROKE	2013 139
10	CHRISTIAN	F101	NORTH PEMBROKE	2013 140
11	<u>CHRISTIAN</u>	F101_	NORTH PEMBROKE	2013 141
12	CHRISTIAN	F101	NORTH PEMBROKE	2013 142
13	CHRISTIAN	F101	NORTH PEMBROKE	2013 143
14	<u>CHRISTIAN</u>	F101	NORTH PEMBROKE	2013 144
15	<u>CHRISTIAN</u>	F101	NORTH PEMBROKE	2013 145
16	CHRISTIAN	F101	NORTH PEMBROKE	2013 146
17	<u>CHRISTIAN</u>	F101	NORTH PEMBROKE	2013 147
18	CHRISTIAN	F101	NORTH PEMBROKE	2013 148
19	CHRISTIAN	F101	NORTH PEMBROKE	2013 149
20	CHRISTIAN	F101	NORTH PEMBROKE	2013 155
21	CHRISTIAN	F101	NORTH PEMBROKE	<u> 2013 178</u>
22	CHRISTIAN	F101	NORTH PEMBROKE	2013 179A
23	CHRISTIAN	F101	NORTH PEMBROKE	2013 179 B
24	CHRISTIAN	F101	NORTH PEMBROKE	2013 180
25	CHRISTIAN	F102	SOUTH PEMBROKE	
26	CHRISTIAN	F103	ST. ELMO	
27	CHRISTIAN	F103	ST. ELMO	2013 204
21	SMALL		Dans 02 of 292	
			Daga 07 of 797	

1	<u>CHRISTIAN</u>	F103	ST. ELMO	2013	205
2	CHRISTIAN	F103	ST. ELMO	2013	207
3	CHRISTIAN	F103	ST. ELMO	2013	208
4	CHRISTIAN	F103	ST. ELMO	2013	209
5	CHRISTIAN	F103	ST. ELMO	2013	210
6	CHRISTIAN	F103	ST. ELMO	2013	211
7	CHRISTIAN	F103	ST. ELMO	2013	212
8	CHRISTIAN	F103	ST. ELMO	2013	213
9	<u>CHRISTIAN</u>	F103	ST. ELMO	2013	214
10	<u>CHRISTIAN</u>	F103	ST. ELMO	2013	<u>215</u>
11	<u>CHRISTIAN</u>	F103	ST. ELMO	2013	216
12	CHRISTIAN	F103	ST. ELMO	2013	217
13	<u>CHRISTIAN</u>	F103	ST. ELMO	2013	218
14	<u>CHRISTIAN</u>	F103	ST. ELMO	2013	219A
15	CHRISTIAN	F103	ST. ELMO	2013	219B
16	CHRISTIAN	F103	ST. ELMO	2013	220
17	<u>CHRISTIAN</u>	F103	ST. ELMO	2013	221
18	CHRISTIAN	F103	ST. ELMO	2013	222
19	CHRISTIAN	F103	ST. ELMO	2013	223
20	CHRISTIAN	F103	ST. ELMO	2013	224
21	<u>CHRISTIAN</u>	F103	ST. ELMO	2013	225
22	CHRISTIAN	F103	ST. ELMO	2013	226
23	CHRISTIAN	F103_	ST. ELMO	2013	227
24	CHRISTIAN	F103	ST. ELMO	2013	228
25	CHRISTIAN	F103	ST. ELMO	2013	299
26	CHRISTIAN	F103	ST. ELMO	2013	299
27	CHRISTIAN	F103	ST. ELMO	2013	299

05/16/2022

1	CHRISTIAN	F103	ST. ELMO	2013 302 020	L
2	CHRISTIAN	F103	ST. ELMO	2013 305 020	L
3	<u>CHRISTIAN</u>	F103	ST. ELMO	2013 306 0202	2
4	CHRISTIAN	F103	ST. ELMO	2013 307	
5	CHRISTIAN	F103	ST. ELMO	2013 308 020	2
6	CHRISTIAN	F103	ST. ELMO	2013 309	
7	CHRISTIAN	F103	ST. ELMO	2013 310	
8	CHRISTIAN	F103	ST. ELMO	2013 311	
9	CHRISTIAN	F103	ST. ELMO	2013 312	
10	<u>CHRISTIAN</u>	F103	ST. ELMO	2013 313	
11	<u>CHRISTIAN</u>	F103	ST. ELMO	2013 314	
12	CHRISTIAN	F103	ST. ELMO	2013 315	
13	<u>CHRISTIAN</u>	F103	ST. ELMO	2013 316	
14	<u>CHRISTIAN</u>	F103	ST. ELMO	2013 317	
15	<u>CHRISTIAN</u>	F103	ST. ELMO	2013 318	
16	CHRISTIAN	F103	ST. ELMO	2013 319	
17	CHRISTIAN	F103	ST. ELMO	2013 320	
18	CHRISTIAN	F103	ST. ELMO	2013 321	
19	CHRISTIAN	F103	ST. ELMO	2013 322	
20	CHRISTIAN	F103	ST. ELMO	2013 323	
21	CHRISTIAN	F103	ST. ELMO	2013 324	
22	CHRISTIAN	F103	ST. ELMO	2013 325	
23	CHRISTIAN	F103	ST. ELMO	2013 326	
24	CHRISTIAN	F103	ST. ELMO	2013 327	
25	CHRISTIAN	F103	ST. ELMO	2013 328	
26	CHRISTIAN	F103	ST. ELMO	2013 329	
27	<u>CHRISTIAN</u>	F103	ST. ELMO	2013330	

Filed

1	CHRISTIAN	F103	ST. ELMO	2013 331
2	CHRISTIAN	F103	ST. ELMO	2013 332
3	CHRISTIAN	F103	ST. ELMO	2013 333
4	CHRISTIAN	F103	ST. ELMO	2013 334
5	CHRISTIAN	F103	ST. ELMO	2013 335
6	CHRISTIAN	F103	ST. ELMO	2013 336
7	CHRISTIAN	F103	ST. ELMO	2013 399
8	<u>CHRISTIAN</u>	F103	ST. ELMO	2013 399
9	<u>CHRISTIAN</u>	F103	ST. ELMO	2013 399
10	<u>CHRISTIAN</u>	F103	ST. ELMO	2013 399
11	<u>CHRISTIAN</u>	F103	ST. ELMO	2013 399
12	CHRISTIAN	F103	ST. ELMO	2013 401
13	CHRISTIAN	F103	ST. ELMO	2013 402A
14	CHRISTIAN	F103	ST. ELMO	2013 402B
15	<u>CHRISTIAN</u>	F103	ST. ELMO	2013 403
16	<u>CHRISTIAN</u>	F103	ST. ELMO	2013 404
17	CHRISTIAN	F103	ST. ELMO	2013 405
18	CHRISTIAN	F103	ST. ELMO	2013 406
19	CHRISTIAN	F103	ST. ELMO	2013 407A
20	CHRISTIAN	F103	ST. ELMO	2013 407B
21	CHRISTIAN	F103	ST. ELMO	2013 408A
22	CHRISTIAN	F103	ST. ELMO	<u>2013 408B</u>
23	CHRISTIAN	F103	ST. ELMO	2013 409
24	<u>CHRISTIAN</u>	F103	ST. ELMO	2013 501 0201
25	CHRISTIAN	F103	ST. ELMO	2013 502 0201
26	<u>CHRISTIAN</u>	F103	ST. ELMO	2013 503
27	CHRISTIAN	F103	ST. ELMO	2013 504 0302

CHRISTIAN

Filed

F103

ST. ELMO

2013

504-

0303

Ī	
ķ	30
	305
	010
	F
	001
9	7
L	31
	2C5
	SEP
L	136
	7
ſ	A
	-66
	7-46
f	579
E	62-
	673
Ī	48A
ł	F

EXH: 000099 of 000384

2	CHRISTIAN	F103	ST. ELMO	2013	515	0202
3	CHRISTIAN	F103	ST. ELMO	2014	271A	
4	CHRISTIAN	F103	ST. ELMO	2014	272A	
5	CHRISTIAN	F103	ST. ELMO	2014	279A	0201
6	CHRISTIAN	F103	ST. ELMO	2014	279B	
7	CHRISTIAN	F103	ST. FLMO	2014	280 <u>A</u>	
8	CHRISTIAN	F103	ST. ELMO	2014	280B	
9	<u>CHRISTIAN</u>	F104	OAK GROVE			
10	CHRISTIAN	G101	HAMMOND PLAZA			
11	CHRISTIAN	G102	SKYLINE DRIVE			
12	CHRISTIAN	G102	SKYLINE DRIVE	2003	<u>503</u>	
13	<u>CHRISTIAN</u>	G102	SKYLINE DRIVE	2003	504	
14	CHRISTIAN	G102	SKYLINE DRIVE	2003	<u>505</u>	
15	<u>CHRISTIAN</u>	G102	SKYLINE DRIVE	2003	506A	
16	CHRISTIAN	G102	SKYLINE DRIVE	2003	508B	
17	<u>CHRISTIAN</u>	G102	SKYLINE DRIVE	2003	508C	0202
18	CHRISTIAN	G102	SKYLINE DRIVE	2003	509	
19	<u>CHRISTIAN</u>	G102	SKYLINE DRIVE	2003	511 <u>A</u>	
20	CHRISTIAN	G102	SKYLINE DRIVE	2003	<u>513</u> =	
21	CHRISTIAN	G102	SKYLINE DRIVE	2004	<u> 301</u>	
22	CHRISTIAN	G102	SKYLINE DRIVE	2004	302	
23	<u>CHRISTIAN</u>	G102	SKYLINE DRIVE	2004	303	
24	CHRISTIAN	G102	SKYLINE DRIVE	2004	304	
25	<u>CHRISTIAN</u>	G102	SKYLINE DRIVE	2004	<u> 305</u>	
26	CHRISTIAN	G102	SKYLINE DRIVE	2004	<u> 306</u>	
27	CHRISTIAN	G102	SKYLINE DRIVE	2004	<u> 307</u>	

1	<u>CHRISTIAN</u>	G102	SKYLINE DRIVE	2004	<i>308</i>
2	<u>CHRISTIAN</u>	G102	SKYLINE DRIVE	2004	<u> 309</u>
3	<u>CHRISTIAN</u>	G102	SKYLINE DRIVE	2004	<u>310</u>
4	CHRISTIAN	G102	SKYLINE DRIVE	2004	404
5	CHRISTIAN	G102	SKYLINE DRIVE	2004	405
6	CHRISTIAN	G102	SKYLINE DRIVE	2004	406
7	CHRISTIAN	G102	SKYLINE DRIVE	2004	407
8	<u>CHRISTIAN</u>	G102	SKYLINE DRIVE	2004	408
9	<u>CHRISTIAN</u>	G102	SKYLINE DRIVE	2004	409
10	<u>CHRISTIAN</u>	G102	SKYLINE DRIVE	2004	410
11	CHRISTIAN	G102	SKYLINE DRIVE	2004	411
12	CHRISTIAN	G102	SKYLINE DRIVE	2004	412
13	CHRISTIAN	G102	SKYLINE DRIVE	2004	413
14	CHRISTIAN	G102	SKYLINE DRIVE	2004	414
15	CHRISTIAN	G102	SKYLINE DRIVE	2004	415
16	<u>CHRISTIAN</u>	G102	SKYLINE DRIVE	2004	416
17	<u>CHRISTIAN</u>	G102	SKYLINE DRIVE	2004	417
18	<u>CHRISTIAN</u>	G102	SKYLINE DRIVE	2004	418
19	CHRISTIAN	G102	SKYLINE DRIVE	2004	419
20	CHRISTIAN	G103	MORRIS		
21	CHRISTIAN	G103	MORRIS	2003	209
22	CHRISTIAN _	G103	MORRIS	2003	210
23	CHRISTIAN	G103	MORRIS	2003	2]4A
24	CHRISTIAN	G103	MORRIS	2003	<u> 214B</u>
25	CHRISTIAN	G103	MORRIS	2003	404
26	CHRISTIAN _	G103	MORRIS	2003	405
	CHRISTIAN	G103	MORRIS	2003	407
27	CHRISTIAN	<u> </u>	MAYAMAN	None of	

1	CHRISTIAN	G103	MORRIS	2003 40	<u>08</u>
2	CHRISTIAN	G103	MORRIS	2003 40	92
3	<u>CHRISTIAN</u>	G103	MORRIS	2003 41	<u> </u>
4	CHRISTIAN	G103	MORRIS	2003 41	<u>u</u>
5	CHRISTIAN	G103	MORRIS	2003 41	12
6	<u>CHRISTIAN</u>	G103	MORRIS	2003 41	<u>3</u>
7	<u>CHRISTIAN</u>	G103	MORRIS	2003 41	4
8	CHRISTIAN	G103	MORRIS	2003 41	<u> 5</u>
9	CHRISTIAN	G103	MORRIS	2003 41	<u> 6</u>
10	CHRISTIAN	G103	MORRIS	2003 41	<u>'8</u>
11	<u>CHRISTIAN</u>	G103	MORRIS	2003 41	2
12	<u>CHRISTIAN</u>	G103	MORRIS	2003 42	20
13	<u>CHRISTIAN</u>	H101	LAMB'S GARAGE		
14	CHRISTIAN	H101	LAMB'S GARAGE	2001 10	0301
15	CHRISTIAN	H101	LAMB'S GARAGE	2001 10	2
16	CHRISTIAN	H101	LAMB'S GARAGE	2001 10	7 0202
17	CHRISTIAN	H101	LAMB'S GARAGE	2001 10	0202
18	CHRISTIAN	H101	LAMB'S GARAGE	2001 10	9 0202
19	CHRISTIAN	H101	LAMB'S GARAGE	2001 11	5 0202
20	CHRISTIAN	H101	LAMB'S GARAGE	2001 19	2
21	<u>CHRISTIAN</u>	H101	LAMB'S GARAGE	2003 10	21
22	<u>CHRISTIAN</u>	H101	LAMB'S GARAGE	2003 10	<u>)2</u>
23	CHRISTIAN	H101	LAMB'S GARAGE	2003 10	<u>)3</u>
24	CHRISTIAN	H101	LAMB'S GARAGE	2003 10	0202
25	CHRISTIAN	H101	LAMB'S GARAGE	2003 10	<u></u>
26	CHRISTIAN	H101	LAMB'S GARAGE		<u> </u>
27	CHRISTIAN	H101	LAMB'S GARAGE		7 0402
		X^			

1	CHRISTIAN	H101	LAMB'S GARAGE	2003	108	
2	CHRISTIAN	H101	LAMB'S GARAGE	2003	109	
3	CHRISTIAN	H101	LAMB'S GARAGE	2003	110	
4	CHRISTIAN	H101	LAMB'S GARAGE	2003		
5	CHRISTIAN	H101	LAMB'S GARAGE	2003	113	0202
6	<u>CHRISTIAN</u>	H101	LAMB'S GARAGE	2003	<u> 114</u>	
7	<u>CHRISTIAN</u>	H101	LAMB'S GARAGE	2003	<u> 115</u>	
8	CHRISTIAN	H101	LAMB'S GARAGE	2003	116	
9	CHRISTIAN	H101	LAMB'S GARAGE	2003	117	0201
10	CHRISTIAN	H101	LAMB'S GARAGE	2003	120	
11	<u>CHRISTIAN</u>	H101	LAMB'S GARAGE	2003	121	
12	CHRISTIAN	H101	LAMB'S GARAGE	2003	122	
13	<u>CHRISTIAN</u>	H101	LAMB'S GARAGE	2003	123	
14	<u>CHRISTIAN</u>	H101	LAMB'S GARAGE	2003	124A	<u>0503</u>
15	CHRISTIAN	H101	LAMB'S GARAGE	2003	124A	050 <u>5</u>
16	<u>CHRISTIAN</u>	H101	LAMB'S GARAGE	2003	124B	
17	<u>CHRISTIAN</u>	H101	LAMB'S GARAGE	2003	125	
18	CHRISTIAN	H101	LAMB'S GARAGE	2003	127	0202
19	CHRISTIAN	H101	LAMB'S GARAGE	2003	128	
20	<u>CHRISTIAN</u>	H101	LAMB'S GARAGE	2003	130	0201
21	CHRISTIAN	H101	LAMB'S GARAGE	2003	312	0201
22	CHRISTIAN	H101	LAMB'S GARAGE	2003	313	0202
23	CHRISTIAN	H104	PILOT ROCK			
24	CHRISTIAN	H104	PILOT ROCK	2003	201	0202
25	CHRISTIAN	X013	CAMPBELL MILITARY RES.			
26	CHRISTIAN	X014	CAMPBELL MILITARY RES.			
	CHRISTIAN	X015	CAMPBELL MILITARY RES.			
27	CHRISTIAN	AVIJ	Day 100 of 292			
			Da = 1181 af 797			

1	CHRISTIAN	X016	CAMPBELL MILITARY RES.
2	CHRISTIAN	X017	CAMPBELL MILITARY RES.
3	CHRISTIAN	X019	CAMPBELL MILITARY RES.
4	CHRISTIAN	X020	CAMPBELL MILITARY RES.
5	CHRISTIAN	X028	CAMPBELL MILITARY RES.
6	CHRISTIAN	X029	CAMPBELL MILITARY RES.
7	CHRISTIAN	X030	CAMPBELL MILITARY RES.
8	CHRISTIAN	X031	CAMPBELL MILITARY RES.
9	CHRISTIAN	X032	CAMPBELL MILITARY RES.
10	CHRISTIAN	X033	CAMPBELL MILITARY RES.
11	CHRISTIAN	X034	CAMPBELL MILITARY RES.
12	<u>CHRISTIAN</u>	X035	CAMPBELL MILITARY RES.
13	CHRISTIAN	X036	CAMPBELL MILITARY RES.
14	<u>CHRISTIAN</u>	X037	CAMPBELL MILITARY RES.
15	CHRISTIAN	X038	CAMPBELL MILITARY RES.
16	CHRISTIAN	X039	CAMPBELL MILITARY RES.
17	<u>CHRISTIAN</u>	X040	CAMPBELL MILITARY RES.
18	CHRISTIAN	X041	CAMPBELL MILITARY RES.
19	<u>CHRISTIAN</u>	X042	CAMPBELL MILITARY RES.
20	CHRISTIAN	X043	CAMPBELL MILITARY RES.
21	<u>CHRISTIAN</u>	X044	CAMPBELL MILITARY RES.
22	<u>CHRISTIAN</u>	X045	CAMPBELL MILITARY RES.
23	CHRISTIAN	X046	CAMPBELL MILITARY RES.
24	CHRISTIAN	X047	CAMPBELL MILITARY RES.
25	<u>CHRISTIAN</u>	X048	CAMPBELL MILITARY RES.
26	CHRISTIAN	X049	CAMPBELL MILITARY RES.
27	CHRISTIAN	X050	CAMPBELL MILITARY RES.

05/16/2022

05/16/2022

1	<u>CHRISTIAN</u>	X051	CAMPBELL MILITARY RES.
2	<u>CHRISTIAN</u>	X052	CAMPBELL MILITARY RES.
3	CHRISTIAN	X053	CAMPBELL MILITARY RES.
4	<u>CHRISTIAN</u>	X054	CAMPBELL MILITARY RES.
5	<u>CHRISTIAN</u>	X055	CAMPBELL MILITARY RES.
6	CHRISTIAN	X056	CAMPBELL MILITARY RES.
7	<u>CHRISTIAN</u>	X057	CAMPBELL MILITARY RES.
8	<u>CHRISTIAN</u>	X058	CAMPBELL MILITARY RES.
9	<u>CHRISTIAN</u>	X059	CAMPBELL MILITARY RES.
10	CHRISTIAN	X060	CAMPBELL MILITARY RES.
11	CHRISTIAN	X061	CAMPBELL MILITARY RES.
12	CHRISTIAN	X062	CAMPBELL MILITARY RES.
13	CHRISTIAN	X063	CAMPBELL MILITARY RES.
14	CHRISTIAN	X064	CAMPBELL MILITARY RES.
15	CHRISTIAN	X066	CAMPBELL MILITARY RES.
16	CHRISTIAN	X067	CAMPBELL MILITARY RES.
17	CHRISTIAN	X068	CAMPBELL MILITARY RES.
18	CHRISTIAN	X069	CAMPBELL MILITARY RES.
19	CHRISTIAN	X070	CAMPBELL MILITARY RES.
20	<u>CHRISTIAN</u>	X071	CAMPBELL MILITARY RES.
21	CHRISTIAN	X072	CAMPBELL MILITARY RES.
22	<u>CHRISTIAN</u>	X073	CAMPBELL MILITARY RES.
23	CHRISTIAN	X074	CAMPBELL MILITARY RES.
24	<u>CHRISTIAN</u>	X075	CAMPBELL MILITARY RES.
25	<u>CHRISTIAN</u>	X076	CAMPBELL MILITARY RES.
26	<u>CHRISTIAN</u>	X077	CAMPBELL MILITARY RES.
27	<u>CHRISTIAN</u>	X078	CAMPBELL MILITARY RES.

1	CHRISTIAN	X079	CAMPBELL MILITARY RES.
2	CHRISTIAN	X080	CAMPBELL MILITARY RES.
3	CHRISTIAN	X081	CAMPBELL MILITARY RES.
4	CHRISTIAN	X082	CAMPBELL MILITARY RES.
5	CHRISTIAN	X083	CAMPBELL MILITARY RES.
6	<u>CHRISTIAN</u>	X084	CAMPBELL MILITARY RES.
7	<u>CHRISTIAN</u>	X085	CAMPBELL MILITARY RES.
8	CHRISTIAN	X086	CAMPBELL MILITARY RES.
9	CHRISTIAN	X087	CAMPBELL MILITARY RES.
10	CHRISTIAN	X088	CAMPBELL MILITARY RES.
11	<u>CHRISTIAN</u>	X089	CAMPBELL MILITARY RES.
12	<u>CHRISTIAN</u>	X090	CAMPBELL MILITARY RES.
13	<u>CHRISTIAN</u>	X091	CAMPBELL MILITARY RES.
14	SECTION	V 10. KRS 5.2	10 IS REPEALED AND REENACTED TO READ AS
15	FOLLOWS:		
16	The Tenth Rep	resentative Distr	ict shall consist of the following territory:
17			CENSUS
18	COUNTY	PREC SECT	NAME TRACT BLCK SECT
19	<u>HOPKINS</u>		
20	HOPKINS	A101	WHITE PLAINS
21	HOPKINS	A102	NORTONVILLE
22	HOPKINS	A103	MORTONS GAP
23	HOPKINS	A104	ST. CHARLES
24	HOPKINS	A105	NORTONVILLE EAST
25	HOPKINS	A106	WHITE PLAINS SOUTH
26	HOPKINS	B101	CITY HALL EARLINGTON
27	HOPKINS	B102	<u>SCHOOL EARLINGTON</u>

•	MODELLIO	D 100	CITIDAN EADINGTON		
1	<u>HOPKINS</u>	B103	CHURCH EARLINGTON		
2	<u>HOPKINS</u>	B106	DOZIER HTS. #2		
3	<u>HOPKINS</u>	C101	<u>COURT HOUSE</u>		
4	<u>HOPKINS</u>	C102	ELK CREEK		
5	<u>HOPKINS</u>	C102	ELK CREEK	9703	107A
6	<u>HOPKINS</u>	C102	ELK CREEK	9703	108A
7	HOPKINS	C102	ELK CREEK	9703	108B
8	HOPKINS	C102	ELK CREEK	9703	201
9	HOPKINS	C102	ELK CREEK	9703	202
10	HOPKINS	C102	ELK CREEK	9703	203
11	HOPKINS	C102	ELK CREEK	9703	204
12	HOPKINS	C102	ELK CREEK	9703	211A
13	HOPKINS	C102	ELK CREEK	9703	211B
14	HOPKINS	C102	ELK CREEK	9703	212A
15	HOPKINS	C102	ELK CREEK	9703	212B
16	HOPKINS	C102	ELK CREEK	9703	213A
17	<u>HOPKINS</u>		ELK CREEK	9703	213B
18	HOPKINS		ELK CREEK	9703	301
19	HOPKINS	C102	ELK CREEK	9703	302
20	HOPKINS		ELK CREEK	9703	303A
21	HOPKINS	C102	ELK CREEK	9703	303B
22	HOPKINS	C102	ELK CREEK	9703	_304
23	HOPKINS	<u>C102</u>	ELK CREEK	9703	305
24	HOPKINS		ELK CREEK	9703	<u> 306</u>
25	<u>HOPKINS</u>		ELK CREEK	9703	<u> 307</u>
26	HOPKINS	C102	ELK CREEK	9703	308
27	HOPKINS	C102	ELK CREEK	9703	309

1	HOPKINS	C102	ELK CREEK	9703 310A 0402
2	HOPKINS	C102	ELK CREEK	9703 310 B
3	HOPKINS	C102	ELK CREEK	9703 311A
4	HOPKINS	C102	ELK CREEK	9703 311B
5	HOPKINS	C102	ELK CREEK	9703 312A
6	HOPKINS	C102	ELK CREEK	9703 312B
7	HOPKINS	C102	ELK CREEK	9703 313
8	HOPKINS	C102	ELK CREEK	9703 316 0202
9	HOPKINS	C102	ELK CREEK	9703 317 0202
10	HOPKINS	C102	ELK CREEK	9706 101A
11	<u>HOPKINS</u>	C102	ELK CREEK	9706 101B
12	HOPKINS	C102	ELK CREEK	9706 102
13	HOPKINS	C102	ELK CREEK	9706 103A 0302
14	HOPKINS	C102	ELK CREEK	9706 103A 0303
15	HOPKINS	C102	ELK CREEK	9706 103B
16	<u>HOPKINS</u>	C102	ELK CREEK	9706 104
17	HOPKINS	C102	ELK CREEK	9706 111 0202
18	<u>HOPKINS</u>	C102	ELK CREEK	9706 112 0202
19	HOPKINS	C102	ELK CREEK	9706 113 0202
20	<u>HOPKINS</u>	C102	ELK CREEK	9707 111A
21	HOPKINS	C102	ELK CREEK	9707 113A
22	HOPKINS	C102	ELK CREEK	9707 114A
23	HOPKINS	C102	ELK CREEK	9707 114B
24	HOPKINS	C102	ELK CREEK	9707 118A
25	HOPKINS	C102	ELK CREEK	9707119
26	HOPKINS	C102	ELK CREEK	9707120A
27	HOPKINS	C102	ELK CREEK	9707 121A

22-CI-00047

1	HOPKINS	C102	ELK CREEK	9707	122
2	HOPKINS	C102	ELK CREEK	9707	123A
3	HOPKINS	C102	ELK CREEK	9707	123B
4	<u>HOPKINS</u>	C102	ELK CREEK	9707	124A
5	HOPKINS	C102	ELK CREEK	9707	<u> 124B</u>
6	HOPKINS	C102	ELK CREEK	9707	125A
7	<u>HOPKINS</u>	C102	ELK CREEK	9707	125B
8	<u>HOPKINS</u>	C102	ELK CREEK	9707	126
9	HOPKINS	C102	ELK CREEK	9707	127
10	<u>HOPKINS</u>	C102	ELK CREEK	9707	199A
11	HOPKINS	C102	ELK CREEK	9707	199B
12	HOPKINS	C102	ELK CREEK	9707	<u> 199C</u>
13	HOPKINS	C102	ELK CREEK	9707	260
14	HOPKINS	C102	ELK CREEK	9707	261A
15	HOPKINS	C102	ELK CREEK	9707	261B
16	HOPKINS	C103	GRAPEVINE		
17	<u>HOPKINS</u>	C104	POWER HOUSE		
18	HOPKINS	C105	FUGATE		
19	HOPKINS	C105	FUGATE	9706	201
20	HOPKINS	C105	FUGATE	9706	202
21	HOPKINS	C105	FUGATE	9706	203
22	HOPKINS	C105	FUGATE	9706	211
23	<u>HOPKINS</u>	C105	FUGATE	9706	212
24	HOPKINS	C105	FUGATE	9706	213
25	HOPKINS		FUGATE	9706	217
26	HOPKINS	C105	FUGATE	9706_	218
27	HOPKINS	C105	FUGATE	9706	219
*	44.444.14		-		

05/16/2022

96 RS BR 1359

1	HOPKINS	C105	FUGATE	9706 220	
2	HOPKINS	C105	FUGATE	9706 401	0202
3	HOPKINS	C105	FUGATE	9706 402	0202
4	HOPKINS	C105	FUGATE	9706 404	0202
5	HOPKINS	C105	FUGATE	9706 499	0202
6	HOPKINS	C105	FUGATE	9707 334A	
7	<u>HOPKINS</u>	C106	ELK CREEK #2		
8	HOPKINS	C106	ELK CREEK #2	9707 254A	
9	HOPKINS	C106	ELK CREEK #2	9707 254 <u>B</u>	
10	<u>HOPKINS</u>	C106	ELK CREEK #2	9707 254C	
11	HOPKINS	C106	ELK CREEK #2	9707 25 <u>5</u>	
12	<u>HOPKINS</u>	C106	ELK CREEK #2	9707 257A	
13	HOPKINS	C106	ELK CREEK #2	9707 257B	
14	HOPKINS	C106	ELK CREEK #2	9707 258	
15	HOPKINS	C106	ELK CREEK #2	9707 259	
16	HOPKINS	C106	ELK CREEK #2	9707 262	
17	HOPKINS	C106	ELK CREEK #2	9707 263	
18	HOPKINS	C106	ELK CREEK #2	9707 264	
19	HOPKINS	D103	JAMESTOWN		
20	HOPKINS	D104	<u>HIGHLAND</u>	44	
21	HOPKINS	D105	COLLEGE		
22	HOPKINS	D105	COLLEGE	9703 101A	
23	HOPKINS	D105	COLLEGE	9703 109A	
24	HOPKINS	D105	COLLEGE	9703 109B	
25	HOPKINS	D105	COLLEGE	9703 109C	
26	HOPKINS	D105	COLLEGE	9703 110	
		D105	COLLEGE	9703 111	
27	<u>HOPKINS</u>	DIVS	COLLEGE	7194	
	00 OT 000	4 A F /3 C /0 .	0.00 m.k 479-13-44 T.	111 01 1/01 1	

BR135900.100-1359

1	<u>HOPKINS</u>	D105	COLLEGE	9703	_114A	
2	<u>HOPKINS</u>	D105	COLLEGE	9703	114B	
3	HOPKINS	D105	COLLEGE	9703	<u> 114C</u>	
4	HOPKINS	D105	COLLEGE	9703	120A	0201
5	HOPKINS	D105	COLLEGE	9703	<u> 123A</u>	
6	HOPKINS	D105	COLLEGE	9703	123B	
7	HOPKINS	D105	COLLEGE	9703	124	
8	HOPKINS	D105	COLLEGE	9703	125A	
9	HOPKINS	D105	COLLEGE	9703	125B	
10	HOPKINS	D105	COLLEGE	9703	125C	
11	<u>HOPKINS</u>	D105	COLLEGE	9703	125D	
12	<u>HOPKINS</u>	D105	COLLEGE	9703	126A	
13	<u>HOPKINS</u>	D105	COLLEGE	9703	126B	
14	HOPKINS	D105	COLLEGE	9703	<u> 126C</u>	
15	HOPKINS	D105	COLLEGE	9703	127A	
16	HOPKINS	D105	COLLEGE	9703	127B	
17	HOPKINS	D105	COLLEGE	9703	128	0301
18	HOPKINS	D105	COLLEGE	9703	128	0303
19	HOPKINS	D105	COLLEGE	9703	129	0302
20	HOPKINS	D105	COLLEGE	9703	130	0201
21	HOPKINS	D105	COLLEGE	9703	131A	0201
22	HOPKINS	D105	COLLEGE	9703	132A	
23	HOPKINS	D105	COLLEGE	9703	132B	
24	HOPKINS	_D105	COLLEGE	9703	<u> 133</u>	
25	HOPKINS	D105	COLLEGE	9703	134	
26	HOPKINS	D105	COLLEGE	9703	199A	
27	HOPKINS	D105	COLLEGE	9703	199B	
Z I	HUERIUS					

48A67362-5797-4699-AB11-E136BF2C53FF: 000183 of 000530

		****	6011E4E			
1	<u>HOPKINS</u>	D105	COLLEGE	9703	206	0202
2	<u>HOPKINS</u>	D105	COLLEGE	9703	220	0201
3	<u>HOPKINS</u>	D105	COLLEGE	9703	221	
4	<u>HOPKINS</u>	D105	COLLEGE	9703	222	
5	HOPKINS	D105	COLLEGE	9703	223	0201
6	HOPKINS	D106	COLLEGE #2			
7	HOPKINS	E102	DALTON			
8	HOPKINS	E102	DALTON	9702	249	
9	HOPKINS	E102	DALTON	9702	250	
10	HOPKINS	E102	DALTON	9702	<u> 251</u>	
11	HOPKINS	E102	DALTON	9702	252	
12	HOPKINS	E102	DALTON	9702	<u> 253</u>	
13	HOPKINS	E102	DALTON	9710	104	
14	HOPKINS	E102	DALTON	9710	<u> 105</u>	
15	HOPKINS	E102	DALTON	9710	106	
16	HOPKINS	E102	DALTON	9710	107	
17	HOPKINS	E102	DALTON	9710	108	
18	HOPKINS	E102	DALTON	9710	109	
19	<u>HOPKINS</u>	E102	DALTON	9710		
20	HOPKINS	E102	DALTON	9710	<u> 111</u>	
21	HOPKINS	E102	DALTON	9710	112	
22	HOPKINS	E102	DALTON	9710	<u> 113</u>	
23	HOPKINS	E102	DALTON	9710	114	
24	HOPKINS	E102	DALTON	9710	115	
25	HOPKINS	E102	DALTON	9710	116	
26	HOPKINS	E102	DALTON	9710	_117	
27	<u>HOPKINS</u>	E102	DALTON	9710	118	

Filed

1	HOPKINS	E102	DALTON	9710 119	
2	HOPKINS	E102	DALTON	9710 120	
3	HOPKINS	E102	DALTON	9710 121	
4	HOPKINS	E102	DALTON	9710 122	
5	HOPKINS	E102	DALTON	9710 123	
6	HOPKINS	E102	DALTON	9710 124	
7	<u>HOPKINS</u>	E102	DALTON	9710 125	
8	HOPKINS	E102	DALTON	9710 126	
9	HOPKINS	E102	DALTON	9710 127	
10	<u>HOPKINS</u>	E102	DALTON	9710 128	
11	HOPKINS	E102	DALTON	9710 129	
12	HOPKINS	E102	DALTON	9710 130	
13	HOPKINS	E102	DALTON	9710 131	
14	HOPKINS	E102	DALTON	9710 132	
15	HOPKINS	E102	DALTON	9710 133	
16	HOPKINS	E102	DALTON	9710 134	
17	HOPKINS	E102	DALTON	9710 135	
18	HOPKINS	E102	DALTON	9710 136	
19	HOPKINS	E102	DALTON	9710 137	
20	HOPKINS	E102	DALTON	9710 138	
21	HOPKINS	E102	DALTON	9710 139 030	L
22	HOPKINS	E102	DALTON	9710 145 020	2
23	HOPKINS	E102	DALTON	9710 146 020	L
24	HOPKINS	E102	DALTON	9710 147	
25	HOPKINS	E102	DALTON	9710 148	
26	HOPKINS	E102	DALTON	9710 149	
27	HOPKINS	E102	DALTON	9710 150	
41	MVAIMIN				

05/16/2022

Filed

1	HOPKINS	E102	DALTON	9710 151
2	HOPKINS	E102	DALTON	9710 152
3	HOPKINS	E102	DALTON	9710 153
4	HOPKINS	E102	DALTON	9710 154
5	HOPKINS	E102	DALTON	9710 155
6	HOPKINS	E102	DALTON	9710 156
7	HOPKINS	E102	DALTON	9710 157
8	HOPKINS	E102	DALTON	9710 158
9	HOPKINS	E102	DALTON	9710 159
10	HOPKINS	E102	DALTON	9710 160
11	HOPKINS	E102	DALTON	9710 161
12	HOPKINS	E102	DALTON	9710 162
13	HOPKINS	E102	DALTON	<i>9710 163</i>
14	<u>HOPKINS</u>	E102	DALTON	9710 164
15	HOPKINS	E102	DALTON	9710 165
16	HOPKINS	E102	DALTON	9710 166
17	HOPKINS	E102	DALTON	9710 167
18	HOPKINS	E102	DALTON	9710 168
19	HOPKINS	E102	DALTON	9710 169
20	HOPKINS	E102	DALTON	9710 170
21	HOPKINS	E102	DALTON	9710 171
22	HOPKINS	E102	DALTON	9710 <u>172</u>
23	HOPKINS	E102	DALTON	9710 173
24	HOPKINS	E102	DALTON	9710174
25	HOPKINS		DALTON	
26	HOPKINS	E102		9710 176 0202
27			DALTON	
	AA 07.000	45 05020	10.00	F11-01-1:01

1	HOPKINS	E102	DALTON	9710 178	
2	HOPKINS	£102	DALTON	9710 179	0201
3	HOPKINS	E102	DALTON	9710 180	
4	HOPKINS	E102	DALTON	9710 181	
5	HOPKINS	E102	DALTON	9710 182	
6	<u>HOPKINS</u>	E102	DALTON	9710 183	
7	HOPKINS	E102	DALTON	9710 184	
8	HOPKINS	E102	DALTON	9710 185	
9	HOPKINS	E102	DALTON	9710 186	0201
10	HOPKINS	E102	DALTON	9710 196	
11	HOPKINS	E102	DALTON	9710 197	
12	HOPKINS	E102	DALTON	9710 199	
13	HOPKINS	E102	DALTON	9710 199	
14	HOPKINS	E102	DALTON	9710 199	
15	HOPKINS	E102	DALTON	9710 199	
16	HOPKINS	<u>E</u> 102	DALTON	9710 199	
17	HOPKINS	E102	DALTON	9710 199	
18	HOPKINS	E102	DALTON	9710 199	
19	HOPKINS	E102	DALTON	9710 199	
20	HOPKINS	E102	DALTON	9710 199	
21	HOPKINS	E[02	DALTON	9710 199	
22	<u>HOPKINS</u>	E102	DALTON	9710 199	
23	HOPKINS	E102	DALTON	9710 320	
24	HOPKINS	E102	DALTON	9710 321	
25	HOPKINS	E102	DALTON	9710 322	
26	<u>HOPKINS</u>	E102	DALTON	9710 323	
27	HOPKINS	E102	DALTON	9710324	
	_				

48A67362-5797-4699-AB11-E136BF2C53FF: 000187 of 000530

EXH: 000115 of 000384

1	<u>HOPKINS</u>	E102	DALTON	9710 325	
2	<u>HOPKINS</u>	E102	DALTON	9710 326	
3	<u>HOPKINS</u>	E102	DALTON	9710 327	
4	HOPKINS	E102	DALTON	9710 328	
5	<u>HOPKINS</u>	E102	DALTON	9710 329	
6	<u>HOPKINS</u>	E102	DALTON	9710 330	
7	<u>HOPKINS</u>	E102	DALTON	<u>9710 365</u>	
8	HOPKINS	E102 .	DALTON	<u>9710 366</u>	
9	<u>HOPKINS</u>	E103	ARMORY		
10	HOPKINS	E104	MILL		
11	HOPKINS	E104	MILL	9703 501	0201
12	<u>HOPKINS</u>	E104	MILL	9703 502	
13	<u>HOPKINS</u>	E104	MILL	9703 503	0201
14	HOPKINS	E104	MILL	9703 504	
15	HOPKINS	E104	MILL	9703 505	0201
16	<u>HOPKINS</u>	E104	MILL	9703 510	
17	HOPKINS	E104	MILL	9703 511	
18	HOPKINS	E104	MILL	9703 513	
19	HOPKINS	E104	MILL	9703 601	
20	<u>HOPKINS</u>	E104	MILL	9703 610A	
21	<u>HOPKINS</u>	E104	MILL	9703 611A	
22	<u>HOPKINS</u>	E104	MILL	9703 611B	
23	HOPKINS	E104	MILL	9703 612	
24	HOPKINS	E104	MILL	9703 613	
25	HOPKINS	E104	MILL	9703 614	
26	HOPKINS	E104	MILL	9703 615A	
27	HOPKINS	E104	MILL	9703 615B	

BR135900.100-1359

1	HOPKINS	E104	MILL	9704	304	0201
2	HOPKINS	E104	MILL	9704	305	0302
3	HOPKINS	E104	MILL	9704	306	0201
4	<u>HOPKINS</u>	E104	MILL	9704	313	0202
5	HOPKINS	E104	MILL	9704	<u>315</u>	
6	HOPKINS	E104	MILL	9704	<u> 316</u>	
7	HOPKINS	E104	MILL	9705	112B	
8	HOPKINS	E104	MILL	9705	<u>113</u>	
9	<u>HOPKINS</u>	E104	MILL	9705	_114	
10	HOPKINS	E104	MILL	9705	115B	
11	HOPKINS	E104	MILL	9705	206B	0202
12	HOPKINS	E104	MILL	9705	207	0201
13	HOPKINS	E104	MILL	9705	208	0202
14	HOPKINS	E104	MILL	9705	209	0202
15	HOPKINS	E104	MILL	9705	210	0202
16	<u>HOPKINS</u>	E105	<u>MANITOU</u>			
17	HOPKINS	E105	MANITOU	9703	120A	0202
18	HOPKINS	E105	MANITOU	9703	120C	
19	HOPKINS	E105	MANITOU	9703	602A	
20	HOPKINS	E105	MANITOU	9703	602B	
21	HOPKINS	E+0.5	MANITOU	9703	603A	
22	<u>HOPKINS</u>	E105	MANITOU	9703	603B	
23	HOPKINS	E105	MANITOU	9703	604A	
24	<u>HOPKINS</u>	F101	WEST DAWSON			
25	<u>HOPKINS</u>	F102	EAST DAWSON			
26	<u>HOPKINS</u>	F103	SOUTH DAWSON			
27	HOPKINS	F104	CHARLESTON			

48A67362-5797-4699-AB11-E136BF2C53FF: 000189 of 000530

EXH: 000117 of 000384

1	HOPKINS	F105	ILSLEY			
2	HOPKINS	G102	<u>LAKE</u>			
3	HOPKINS	G103	SEMINARY			
4	HOPKINS	G104	GREENHOUSE			
5	HOPKINS	G106	GREENHOUSE # 2			
6	SECTION 1	1. KRS 5.2	11 IS REPEALED AND REP	ENACTE	D TO	READ AS
7	FOLLOWS:					
8	The Eleventh Rep	resentative D	istrict shall consist of the follo	wing ter	ritory:	
9					CENSUS	1000
10	COUNTY	PREC SECT	NAME	TRACT	BLCK	<u>SECT</u>
11	<u>HENDERSON</u>					
12	HENDERSON	_A101	HEBBARDSVILLE-BLUFF CITY			
13	HENDERSON	A102	REED-BEALS			
14	HENDERSON	A107	FRONTIER			
15	HENDERSON	_A108	GRANTWOOD			
16	HENDERSON	A109	BALMORAL.			
17	HENDERSON	A110	BASKET			
18	HENDERSON	AUI	SPOTTSVILLE			
19	HENDERSON	B102	NORTH ROBARDS			
20	HENDERSON	B102	NORTH ROBARDS	0208	218	
21	HENDERSON	B102	NORTH ROBARDS	0208	<u> 219</u>	
22	HENDERSON	B102	NORTH ROBARDS	0208	222	
23	HENDERSON	B103	<u>ANTHOSTON</u>			
24	HENDERSON	B104	NIAGARA.			
25	HENDERSON	B105	ZION			
26	<u>HENDERSON</u>	B106	SOAPER			
27	HENDERSON	B108	<u>HIGHLANDER</u>			
						

05/16/2022

1

 HENDERSON
 C102
 CAIRO

 HENDERSON
 C102
 CAIRO
 0208
 20

 HENDERSON
 C102
 CAIRO
 0208
 20

 HENDERSON
 C102
 CAIRO
 0208
 22

 HENDERSON
 C102
 CAIRO
 0208
 22

 HENDERSON
 C102
 CAIRO
 0208
 22

05/16/2022

2 **HENDERSON** 207 3 **HENDERSON** 208 4 <u>HENDERSON</u> 220 5 **HENDERSON** 221 6 **HENDERSON** C102 CAIRO 0209 410 7 <u>HENDERSON</u> C102 CAIRO 0209 411 0202 8 **HENDERSON** C102 CAIRO 0209 414 9 **HENDERSON** C102 CAIRO 0209 415 10 **HENDERSON** C102 CAIRO 0209 416 11 **HENDERSON** C102 CAIRO 0209 417 12 **HENDERSON** C102 CAIRO 0209 501 13 <u>HENDERSON</u> C102 CAIRO 0209 <u>502</u> 14 **HENDERSON** C102 CAIRO 0209 503 15 **HENDERSON** C103 NORTH CORYDON 16 **HENDERSON** C103 NORTH CORYDON 0209 319 0202 17 **HENDERSON** C103 NORTH CORYDON 0209 322 18 **HENDERSON** C103 <u>NORTH CORYDON</u> 0209 323 19 **HENDERSON** C103 <u>NORTH CORYDON</u> 0209 324 325 20 <u>HENDERSON</u> C103 NORTH CORYDON 0209 21 <u>HENDERSON</u> C103 NORTH CORYDON 0209 334 22 <u>HENDERSON</u> C103 <u>NORTH CORYDON</u> 0209 335 23 **HENDERSON** C103 NORTH CORYDON 0209 336 24 <u>HENDERSON</u> C103 NORTH CORYDON 0209 337 25 **HENDERSON** C103 NORTH CORYDON 0209 338 26 **HENDERSON** C103 NORTH CORYDON 0209 <u> 339</u> NORTH CORYDON 27 **HENDERSON** C103 0209 340A

48A67362-5797-4699-AB11-E136BF2C53FF: 000191 of 000530

1	HENDERSON	C103	NORTH CORYDON	0209 340B
2	HENDERSON	C103_	<u>NORTH CORYDON</u>	0209 341
3	HENDERSON	C103	NORTH CORYDON	0209 344A
4	HENDERSON	C103	NORTH CORYDON	0209 344B
5	HENDERSON	C103	NORTH CORYDON	0209 345
6	HENDERSON	C103	NORTH CORYDON	0209 346
7	HENDERSON	C103	NORTH CORYDON	0209 353
8	HENDERSON	C103	NORTH CORYDON	0209 354 0202
9	<u>HENDERSON</u>	C103	NORTH CORYDON	0209 411 0201
10	HENDERSON	C103	NORTH CORYDON	0209 412
11	<u>HENDERSON</u>	C103	NORTH CORYDON	0209 413
12	HENDERSON	C103	NORTH CORYDON	0209 601
13	<u>HENDERSON</u>	C106	GENEVA	
14	HENDERSON	C106	GENEVA	0209 210
15	HENDERSON	C106	GENEVA	0209 211
16	<u>HENDERSON</u>	C106	GENEVA	0209 241A
17	HENDERSON	C106	GENEVA	0209 241B
18	HENDERSON	C106	GENEVA	0209 242A
19	HENDERSON	C106	GENEVA	0209 <u>242B</u>
20	HENDERSON		GENEVA	0209 243
21	HENDERSON	C106	GENEVA	0209 244
22	HENDERSON	C106	GENEVA	0209 245
23	HENDERSON	C106	GENEVA	0209 246
24	HENDERSON	C106	GENEVA	0209 247
25	HENDERSON	C106	GENEVA	0209 248
26	HENDERSON	C106	GENEVA	0209 249
27	HENDERSON	C106	GENEYA	0209 250

1	HENDERSON	C106	GENEVA	0209	251
2	HENDERSON	C106	GENEVA	0209	252
3	HENDERSON	C106	GENEVA	0209	<u> 253</u>
4	HENDERSON	C106	GENEVA	0209	254
5	HENDERSON	C106	GENEVA	0209	255
6	HENDERSON	C106	GENEVA	0209	256
7	HENDERSON	C106	GENEVA	0209	257
8	HENDERSON	C106	GENEVA	0209	<u> 258</u>
9	HENDERSON	C106	GENEVA	0209	259
10	HENDERSON	C106	GENEVA	0209	260
11	HENDERSON	C106	GENEVA	0209	261
12	HENDERSON	C106	GENEVA	0209	262A
13	<u>HENDERSON</u>	C106	GENEVA	0209	262B
14	HENDERSON	C106	GENEVA	0209	311A
15	HENDERSON	C106	GENEVA	0209	311B
16	HENDERSON	C106	GENEVA	0209	312A
17	<u>HENDERSON</u>	C106	GENEVA	0209	312B
18	HENDERSON	C106	GENEVA	0209	312C
19	HENDERSON	C106	GENEVA	0209	313A
20	HENDERSON	C106	GENEVA	0209	313B
21	HENDERSON	G106	GENEVA	0209	314
22	HENDERSON	C106	GENEVA	0209	315A
23	<u>HENDERSON</u>	C106	GENEVA	0209	315B
24	HENDERSON	C106	GENEVA	0209	315C
25	HENDERSON	C106	GENEVA	0209	316
26	HENDERSON	C106	GENEVA	0209	317
27	HENDERSON	C106	GENEVA	0209	318
			N		

22-CI-00047

1	HENDERSON	<u>C106</u>	GENEVA	0209	319	0201
2	HENDERSON	C106	GENEVA	0209	326	
3	HENDERSON	C106	GENEVA	0209	327	
4	HENDERSON	C106	GENEVA	0209	<i>328</i>	
5	<u>HENDERSON</u>	C106	GENEVA	0209	329	
6	<u>HENDERSON</u>	C106	GENEVA	0209	330	
7	<u>HENDERSON</u>	C106	GENEVA	0209	331A	
8	HENDERSON	C106	GENEVA	0209	331B	
9	HENDERSON	C106	GENEVA	0209	332A	
10	<u>HENDERSON</u>	C106	GENEVA	0209	332B	
11	HENDERSON	C106	GENEVA	0209	<u> 333</u>	
12	<u>HENDERSON</u>	C106	GENEVA	0209	342	
13	HENDERSON	C106	GENEVA	0209	<i>343</i>	
14	HENDERSON	C106	GENEVA	0209	<u> 399</u>	
15	HENDERSON	C107	WEAVERTON			
16	HENDERSON	C108	FAIR			
17	HENDERSON	D101	<u>HARRIS</u>			
18	HENDERSON	D102	BELLS			
19	HENDERSON	D103	AUDUBON HEIGHTS			
20	HENDERSON	D104	SOUTH AUDURON			
21	HENDERSON	D165	NORTH AUDUBON			
22	HENDERSON	D106	<u>KAVANAUGH</u>			
23	HENDERSON	D107	DELKER			
24	HENDERSON	D108	ALVES			
25	HENDERSON	E101	<u>YOUNG</u>			
26	HENDERSON	E103	HART			
27	HENDERSON	E104	<u>KOCKRITZ</u>			
			82			

HENDERSON E105 KIMMEL 1 HENDERSON E106 **NEWCOMB** E107 **RICHARDSON** HENDERSON 3 BENGATE HENDERSON E108 KRS 5.212 IS REPEALED AND REENACTED TO READ AS SECTION 12. 5 FOLLOWS: 6 The Twelfth Representative District shall consist of the following territory: 7 ---CENSUS---8 TRACT BLCK PREC SECT NAME 9 CALDWELL 10 **CRITTENDEN** 11 **LIVINGSTON** 12 LYON 13 SECTION 13. KRS 5.213 IS REPEALED AND REENACTED TO READ AS 14 **FOLLOWS:** 15 The Thirteenth Representative District shall consist of the following territory: 16 ---CENSUS---17 TRACT BLCK SECT PREC SECT NAME COUNTY 18 **DAVIESS** 19 OWENSBORO #1 A101 DAVIESS 20 0013 0201 OWENSBORO #1 214A A101 **DAVIESS** 21 214B 0301 OWENSBORO #1 0013 A101. 22 **DAVIESS** 214C 0201 0013 OWENSBORO #1 A101 DAVIESS 23 OWENSBORO #1 0013 A101 **DAVIESS** 24 0013 0201 OWENSBORO #1 AIOL DAVIESS 25 OWENSBORO #2 A102 DAVIESS 26 **OWENSBORO #3** A103 DAVIESS 27

1	DAVIESS	A104	OWENSBORO #4		
2	DAVIESS	A104	OWENSBORO #4	0002 104	
3	DAVIESS	A104	OWENSBORO #4	0002 109	
4	DAVIESS	A104	OWENSBORO #4	0002 110	
5	DAVIESS	A104	OWENSBORO #4	0002 111	
6	DAVIESS	A104	OWENSBORO #4	0002 112	
7	DAVIESS	A104	OWENSBORO #4	0002 199	0202
8	DAVIESS	A104	OWENSBORO #4	0002 401	
9	DAVIESS	A104	OWENSBORO #4	0002 402	
10	DAVIESS	A104	OWENSBORO #4	0002 403	
11	DAVIESS	A104	OWENSBORO #4	0002 404	
12	DAVIESS	A104	OWENSBORO #4	0002 407	
13	DAVIESS	A104	OWENSBORO #4	0002 408	
14	DAVIESS	A104	OWENSBORO #4	0002 409	
15	DAVIESS	A104	OWENSBORO #4	0002 410	
16	DAVIESS	A104	OWENSBORO #4	0002 411	
17	DAVIESS	A104	OWENSBORO #4	0002 412	
18	DAVIESS	A104	OWENSBORO #4	0003 101	
19	DAVIESS	A104	OWENSBORO #4	0003 104	
20	DAVIESS	A104	OWENSBORO #4	0003 105	
21	DAVIESS	A104	OWENSBORO #4	0003 106	
22	DAVIESS	A104	OWENSBORO #4	0003 107	
23	DAVIESS	A104	OWENSBORO #4	0003 108	
24	DAVIESS	A104	OWENSBORO #4	0003 109	
25	DAVIESS	A104	OWENSBORO #4	0003 110	
26	DAVIESS	A104	OWENSBORO #4	0003 199	
27	DAVIESS	A104	OWENSBORO #4	0003 199	

1	DAVIESS	A104	OWENSBORO #4	0003	201
2	DAVIESS	A104	OWENSBORO #4	0003	202
3	DAVIESS	A104	OWENSBORO #4	0003	203
4	DAVIESS	A104	OWENSBORO #4	0003	204
5	DAVIESS	A104	OWENSBORO #4	0003	205
6	DAVIESS	A104	OWENSBORO #4	0003	206
7	DAVIESS	A104	OWENSBORO #4	0003	207
8	DAVIESS	A104	OWENSBORO #4	0003	208
9	DAVIESS	A104	OWENSBORO #4	0003	299
10	DAVIESS	A104	OWENSBORO #4	0003	299
11	DAVIESS	A104	OWENSBORO #4	0003	<u> 301</u>
12	DAVIESS	A104	OWENSBORO #4	0003	<u> 302</u>
13	DAVIESS	A104	OWENSBORO #4	0003	303
14	DAVIESS	A104	OWENSBORO #4	0003	304
15	DAVIESS	A104	OWENSBORO #4	0003	<u> 305</u>
16	DAVIESS	A104	OWENSBORO #4	0003	<u> 306</u>
17	DAVIESS	A104	OWENSBORO #4	0003	<u>307</u>
18	DAVIESS	A104	OWENSBORO #4	0003	308
19	DAVIESS	A104	OWENSBORO #4	0003	309
20	DAVIESS	A104	OWENSBORO #4	0003	310
21	DAVIESS	A104	OWENSBORO #4	0003	311
22	DAVIESS	A104	OWENSBORO #4	0003	312
23	DAVIESS	A104	OWENSBORO #4	_0003	<u>313</u>
24	DAVIESS	A104	OWENSBORO #4	0003	314
25	DAVIESS	A104	OWENSBORO #4	0003	399
		A104	OWENSBORO #4	0003	401
26	DAVIESS		OWENSBORO #4	0003_	402
27	<u>DAVIESS</u>	A104			-
			Dana 100 A6 290		

		000000
		30
	4	220
		. 30
	ĺ	Legion
!		TA SOUTION
1	Î	A DA A
		COOK
1	ľ	1201
1		V01000
		VOV

EXH: 000125 of 000384

I	DAVIESS	A104	OWENSBORO #4	0003	403
2	DAVIESS	A104	OWENSBORO #4	0003	404
3	DAVIESS	A104	OWENSBORO #4	0003	405
4	DAVIESS	A104	OWENSBORO #4	0003	406
5	DAVIESS	A104	OWENSBORO #4	0003	407
6	DAVIESS	A104	OWENSBORO #4	0003	408
7	DAVIESS	A104	OWENSBORO #4	0003	409
8	DAVIESS	A104	OWENSBORO #4	0003	501
9	DAVIESS	A104	OWENSBORO #4	0003	502
10	DAVIESS	A104	OWENSBORO #4	0003	503
11	DAVIESS	A104	OWENSBORO #4	0003	504
12	DAVIESS	A104	OWENSBORO #4	0003	505
13	DAVIESS	A104	OWENSBORO #4	0003	506
14	DAVIESS	A104	OWENSBORO #4	0003	601
15	DAVIESS	A104	OWENSBORO #4	0003	602
16	DAVIESS	A104	OWENSBORO #4	0003	603
17	DAVIESS	A104	OWENSBORO #4	0003	604
18	DAVIESS	A104	OWENSBORO #4	0003	605
19	DAVIESS	A104	OWENSBORO #4	0003	606
20	DAVIESS	A104	OWENSBORO #4	0003	607
21	DAVIESS	A104	OWENSBORO #4	0003	608
22	DAVIESS	A105	OWENSBORO #5		
23	DAVIESS	A107	OWENSBORO #7	10.71	
24	DAVIESS	A107	OWENSBORO #7	0003	703
25	DAVIESS	A107	OWENSBORO #7	0003	704
26	DAVIESS	A107	OWENSBORO #7	0003	705
27	DAVIESS	A107	OWENSBORO #7	0003	_706

Amy Feldman, Franklin Circuit Clerk

1	DAVIESS	A107	OWENSBORO #7		0003	707	
2	DAVIESS	A107	OWENSBORO #7		0003	<u>708</u>	
3	DAVIESS	A107	OWENSBORO #7		0003	709	
4	DAVIESS	A107	OWENSBORO #7		0003	710	
5	DAVIESS	A108	OWENSBORO #8				
6	DAVIESS	A109	OWENSBORO #9				
7	DAVIESS	A110	OWENSBORO #10				
8	DAVIESS	AIII 🏴	OWENSBORO #11				
9	DAVIESS	A112	OWENSBORO #12				
10	DAVIESS	A113	OWENSBORO #13				
11	DAVIESS	A114	OWENSBORO #14				
12	DAVIESS	A115	OWENSBORO #15				
13	DAVIESS	A116	OWENSBORO #16				
14	DAVIESS	A116	OWENSBORO #16		0006	_517B	0403
15	DAVIESS	A116	OWENSBORO #16	<u> </u>	0006	519	0202
16	DAVIESS	A116	OWENSBORO #16	1	0012	404	
17	DAVIESS	A116	OWENSBORO #16		0012	405	
18	DAVIESS	A116	OWENSBORO #16		0012	406	
19	DAVIESS	All6	OWENSBORO #16		0012	407A	0201
20	DAVIESS	A116	OWENSBORO #16		0012	407B	
21	DAVIESS	A116	OWENSBORO #16		0012	408A	
22	DAVIESS	A116	OWENSBORO #16		0012	409A	
23	DAVIESS	A116	OWENSBORO #16	-	0012	410A	
24	DAVIESS	A116	OWENSBORO #16	¥	0012	410B	0201
25	DAVIESS	A116	OWENSBORO #16		0012	411	0202
26	DAVIESS	A116	OWENSBORO #16		0012		
		A116	OWENSBORO #16		0012	_	0201
27	<u>DAVIESS</u>		VIII III III III III III III III III II	-			

1	DAVIESS	A120	OWENSBORO #20			
2	DAVIESS	A120	OWENSBORO #20	0009	403A	
3	DAVIESS	A120	OWENSBORO #20	0009	403B	0202
4	DAVIESS	A121	OWENSBORO #21			
5	DAVIESS	A122	OWENSBORO #22			
6	DAVIESS	A123	OWENSBORO #23			
7	DAVIESS	A124	OWENSBORO #24			
8	DAVIESS	A125	OWENSBORO #25			
9	DAVIESS	A126	OWENSBORO #26			
10	DAVIESS	A127	OWENSBORO #27			
11	DAVIESS	A128	OWENSBORO #28			
12	DAVIESS	A129	OWENSBORO #29			
13	DAVIESS	A130	OWENSBORO #30			
14	DAVIESS	A131	OWENSBORO #31			
15	DAVIESS	A133	OWENSBORO #33			
16	DAVIESS	A134	OWENSBORO #34			
17	DAVIESS	A135	OWENSBORO #35			
18	DAVIESS	A136	OWENSBORO #36			
19	DAVIESS	A137	OWENSBORO #37			
20	DAVIESS	A138	OWENSBORO #38			
21	DAVIESS	A138	OWENSBORO #38	0010	301A	0301
22	DAVIESS	A138	OWENSBORO #38	0010	313	0201
23	DAVIESS	A138	OWENSBORO #38	0010	<u> 315</u>	
24	DAVIESS	A138	OWENSBORO #38	0010	316	
25	DAVIESS	A138	OWENSBORO #38	0010	<u>317</u>	
26	DAVIESS	A138	OWENSBORO #38	0010	318A	0301
27	DAVIESS	A139	OWENSBORO #39			

1	DAVIESS	A139	OWENSBORO #39	0011 402
2	DAVIESS	A139	OWENSBORO #39	0011 403
3	DAVIESS	A139	OWENSBORO #39	0011 404
4	DAVIESS	A139	OWENSBORO #39	0011 405
5	DAVIESS	A139	OWENSBORO #39	0011 406
6	DAVIESS	A139	OWENSBORO #39	0011 407
7	DAVIESS	A139	OWENSBORO #39	0011 408
8	DAVIESS	A139	OWENSBORO #39	0011 409
9	DAVIESS	A139	OWENSBORO #39	0011 410
10	DAVIESS	A139	OWENSBORO #39	0011 411
11	DAVIESS	A139	OWENSBORO #39	0011 412A 0201
12	DAVIESS	A139	OWENSBORO #39	0012 407A 0202
13	DAVIESS	A139	OWENSBORO #39	0012 411 0201
14	DAVIESS	A139	OWENSBORO #39	0012 415 0202
15	DAVIESS	A140	OWENSBORO #40	
16	DAVIESS	A141	OWENSBORO #41	
17	DAVIESS	A141	OWENSBORO #41	0009 210A
18	DAVIESS	A141	OWENSBORO #41	0009 301A 0301
19	DAVIESS	A141	OWENSBORO #41	0009 418 0201
20	DAVIESS	A141	OWENSBORO #41	0009 501A
21	DAVIESS	<u> </u>	OWENSBORO #41	0009 503A 0201
22	DAVIESS	AI4I	OWENSBORO #41	0009 504A 0201
23	DAVIESS	A141	OWENSBORO #41	001702 103A
24	DAVIESS	A141	OWENSBORO #41	001702 103B 0201
25	DAVIESS	A141	OWENSBORO #41	001702 104A 0201
26	DAVIESS	A141	OWENSBORO #41	001702 104D 0202
27	DAVIESS	A141	OWENSBORO #41	001702 106A
_,				

1	DAVIESS	A141	OWENSBORO #41	001702 106B	0301
2	DAVIESS	A141	OWENSBORO #41	001702 106B	0303
3	DAVIESS	A141	OWENSBORO #41	001702 201B	0201
4	DAVIESS	A141	OWENSBORO #41		0202
5	DAVIESS	A141	OWENSBORO #41	001702 503A	
6	DAVIESS	A142	OWENSBORO #42		
7	DAVIESS	A143	FORTY THREE		
8	DAVIESS	A143	FORTY THREE	0011 412A	0202
9	DAVIESS	A143	FORTY THREE	0011 412B	0201
10	DAVIESS	A144 0201	FORTY FOUR		
11	DAVIESS	A144 0202	FORTY FOUR		
12	DAVIESS	A145	FORTY FIVE		
13	DAVIESS	A148 0201	FORTY EIGHT		
14	DAVIESS	A148 0202	FORTY EIGHT		
15	DAVIESS	A148 0202	FORTY EIGHT	0009 417A	0303
16	DAVIESS	A148 0202	FORTY EIGHT	0009 418	0202
17	DAVIESS	A148 0202	FORTY EIGHT	0009 501B	
18	DAVIESS	A148 0202	FORTY EIGHT	0009 503A	0202
19	DAVIESS	A148 0202	FORTY EIGHT	0009 503B	
20	DAVIESS	A148 0202	FORTY EIGHT	0009 503C	
21	DAVIESS	A148 0202	FORTY EIGHT	0009 503D	
22	DAVIESS	A148 0202	FORTY EIGHT	0009 504A	0202
23	DAVIESS	A148 0202	FORTY EIGHT	0009 504B	
24	DAVIESS	B101 0301	SOUTHTOWN	253	
25	DAVIESS	B101 0301	SOUTHTOWN	0006 301A	0301
26	DAVIESS	B101 0301	SOUTHTOWN	0006 301B	0201
27	DAVIESS	B101 0301	SOUTHTOWN	0006 305B	0201

1	DAVIESS	B101 0301 SOUTHTOWN	0006	517B	0401
2	DAVIESS	B101 0301 SOUTHTOWN	0006	519	0201
3	DAVIESS	B101 0301 SOUTHTOWN	0012	408B	
4	DAVIESS	B101 0301 SOUTHTOWN	0012	409B	
5	DAVIESS	B101 0301 SOUTHTOWN	0012	410B	0202
6	DAVIESS	B101 0302 SOUTHTOWN			
7	DAVIESS	B101 0302 SOUTHTOWN	0010	222A	0301
8	DAVIESS	B101 0302 SOUTHTOWN	0010	222B	0401
9	DAVIESS	B101 0302 SOUTHTOWN	0010	225A	
10	DAVIESS	B101 0302 SOUTHTOWN	0010	225B	
11	DAVIESS	B101 0302 SOUTHTOWN	0010	318A	0302
12	DAVIESS	B101 0302 SOUTHTOWN	0010	318A	0303
13	DAVIESS	B101 0302 SOUTHTOWN	0010	318B	
14	DAVIESS	B101 0302 SOUTHTOWN	0010	318C	
15	DAVIESS	B101 0302 SOUTHTOWN	0011	412B	0202
16	DAVIESS	B102 0201 NORTHTOWN			
17	DAVIESS	B102 0201 NORTHTOWN	0001	201A	0201
18	DAVIESS	B102 0201 NORTHTOWN	0001	201B	
19	DAVIESS	B102 0201 NORTHTOWN	0001	202B	
20	DAVIESS	B102 0201 NORTHTOWN	0001	203	
21	DAVIESS	B102 0201 NORTHTOWN	0001	215B	
22	DAVIESS	B102 0201 NORTHTOWN	0001	215C	
23	DAVIESS	B102 0201 NORTHTOWN	0001	216	
24	DAVIESS	B102 0201 NORTHTOWN	0001	217A	0201
25	DAVIESS	B102 0201 NORTHTOWN	0001	217B	
26	DAVIESS	B102 0201 NORTHTOWN	0001	_218B	
27	DAVIESS	B102 0201 NORTHTOWN	0006	201B	0301

	100
Ц	0
	f 000530
	40
	0
	0
- 49	_
- 11	ч
- 41	44
ш	q
- 84	ന
- 44	00020
	\sim
	~
	0
	0
- 49	ō
- 0	9
- 0	- 1
- 11	111
- 11	9
- 11	ш
- 96	~
	ìá
	44
	u
	0
- 6	щ,
- 1	m
- 41	77
	ų
- 8	ന
- 6	-
	m
	I-E136B#2C53EE
	÷
	`
	$\overline{\Sigma}$
- 41	m
- 11	7
- 11	ч
- 0)7-46 99-AB 11-E136BF2(
- 8	01
- 8	ය
	(0
	=
	Ŋ
	ĸ.
	드
- 69	Θ.
- 14	Ν
- 8	id
	2-5
- 11	S
- 10	10
- 10	**
	60
	~
	(0
	7
-	-
- 41	18A673 62-579 7
- 6	덕
- (1)	-
- 11	- 1
- 41	

	•	
м	ю	
	÷	
в	Ξ	
þ	Ξ	
R	Ξ	
ķ		
Ļ		
ļ		
	12.1000	
	LVIU · HX I	

1	DAVIESS	B102 0201	NORTHTOWN	0006	202B	<u>0201</u>
2	DAVIESS	B102 0201	NORTHTOWN	0006	204A	0201
3	DAVIESS	B102 0201	NORTHTOWN	0006	<u> 204C</u>	
4	DAVIESS	B102 0201	NORTHTOWN	0006	206A	0402
5	DAVIESS	B102 0201	NORTHTOWN	0006	206 <u>B</u>	
6	DAVIESS	B102 0201	<u>NORTHTOWN</u>	0006	299	
7	DAVIESS	B102 0201	NORTHTOWN	0013	214B	0302
8	DAVIESS	B102 0201	NORTHTOWN	0013	221A	0202
9	DAVIESS	B102 0201	NORTHTOWN	0013	221B	
10	DAVIESS	B102 0201	NORTHTOWN	0013	222	
11	DAVIESS	B102 0201	NORTHTOWN	0013	407B	
12	DAVIESS	B102 0202	<u>NORTHTOWN</u>			
13	DAVIESS	HIOL	<u>FIELDS</u>			
14	DAVIESS	H101	FIELDS	0009	_415B	
15	DAVIESS	H101	FIELDS	0009	417A	0302
16	DAVIESS	H101	FIELDS	0009	417B	0202
17	DAVIESS	H101	FIELDS	0009	502	
18	DAVIESS	H101	FIELDS	0009	504C	
19	DAVIESS	H101	FIELDS	0009	505A	
20	DAVIESS	H101	FIELDS	0009	505B	0202
21	DAVIESS	H101	FIELDS	0009	505C	0201
22	DAVIESS	H101	FIELDS	0009	507	
23	DAVIESS	H101	FIELDS	0010	201A	0202
24	DAVIESS	H101	FIELDS	0010	201C	
25	DAVIESS	H101	FIELDS	0010	222A	0303
26	DAVIESS	H101	FIELDS	0010	222B	0403
		H101	FIELDS	0010	301A	0303
27	DAVIESS	HI W				7242
			Da = 4 100 + 6 200			

Amy Feldman, Franklin Circuit Clerk

1	DAVIESS	H101	FIELDS	0010	301B	
2	DAVIESS	H101	FIELDS	0010	302B	
3	DAVIESS	Z001	<u>NORTHTOWN</u>			
4	DAVIESS	Z001	NORTHTOWN	0013	214D	0201
5	DAVIESS	Z002	<u>NORTHTOWN</u>			
6	DAVIESS	Z003	<u>NORTHTOWN</u>			
7	DAVIESS	Z004	<u>NORTHTOWN</u>			
8	DAVIESS	Z005	<u>SOUTHTOWN</u>			
9	DAVIESS	Z006	SOUTHTOWN			
10	DAVIESS	Z007	<u>SOUTHTOWN</u>			
11	DAVIESS	Z008	<u>SOUTHTOWN</u>			
12	DAVIESS	<u>Z012</u>	<u>SOUTHTOWN</u>			
13	DAVIESS	Z013	<u>SOUTHTOWN</u>			
14	DAVIESS	Z013	SOUTHTOWN	0008	408	0202
15	DAVIESS	Z013	SOUTHTOWN	0008	410	0202
16	<u>DAVIESS</u>	Z013	SOUTHTOWN	0008	413A	0302
17	DAVIESS	Z013	SOUTHTOWN	_0008	413A	0303
18	DAVIESS	Z013	SOUTHTOWN	0008	413C	
19	<u>DAVIESS</u>	Z013	SOUTHTOWN	0009	401A	0202
20	DAVIESS	Z013	SOUTHTOWN	0009	401B	0202
21	DAVIESS	Z013	SOUTHTOWN	0009	402A	0502
22	DAVIESS	2013	SOUTHTOWN	0009	402A	<u>0505</u>
23	DAVIESS	Z013	SOUTHTOWN	0009	402B	0201
24	DAVIESS	<u>Z013</u>	SOUTHTOWN	0009	403B	0201
25	DAVIESS	Z013	SOUTHTOWN	0009	404A	0201
26	DAVIESS	Z013	SOUTHTOWN	0009	404B	
27	DAVIESS	Z013	SOUTHTOWN	0009	_404C_	0201

1	DAVIESS	<u>Z013</u>	SOUTHTOWN	0009	405A	<u>0503</u>
2	DAVIESS	<u>Z013</u>	<u>SOUTHTOWN</u>	0009	405A	<u>0505</u>
3	DAVIESS	Z013	SOUTHTOWN	0009	405B	0201
4	DAVIESS	Z013	SOUTHTOWN	0009	405C	
5	DAVIESS	Z013	SOUTHTOWN	0009	406A	0202
6	DAVIESS	Z013	SOUTHTOWN	0009	_406B	
7	DAVIESS	Z013	SOUTHTOWN	0009	407B	0201
8	DAVIESS	Z013	SOUTHTOWN	0009	407C	0303
9	DAVIESS	Z013	SOUTHTOWN	0009	416	0202
10	DAVIESS	Z014	<u>SOUTHTOWN</u>			
11	DAVIESS	Z015	FIELDS			
12	DAVIESS	Z016	FIELDS			
13	SECTIO	N 14. KRS	5.214 IS REPEALED AN	D REENACT	ED TO	READ AS
14	FOLLOWS:					
15		th Representat	tive District shall consist of	the following	territor	v:
15 16		ih Representai	tive District shall consist of	•	territor	
		·	tive District shall consist of	•	_	5 000
16	The Fourteens	·	•	•	-CENSUS	5 000
16 17	The Fourteens	·	•	•	-CENSUS	5 000
16 17 18	The Fourteens	PREC SE	CT_NAME	•	-CENSUS	SECT
16 17 18 19	COUNTY DAVIESS DAVIESS	PREC SE	CT_NAME OWENSBORO#4	TRACT	-CENSUS	SECT
16 17 18 19 20	COUNTY DAVIESS DAVIESS DAVIESS	PREC SE	CT_NAME OWENSBORO#4 OWENSBORO#4		-CENSUS BLCK	SECT
16 17 18 19 20 21	COUNTY DAVIESS DAVIESS DAVIESS DAVIESS	A104 A104 A104	CT_NAME OWENSBORO#4 OWENSBORO#4 OWENSBORO#4		-CENSUS BLCK 101A	SECT 0201
16 17 18 19 20 21	COUNTY DAVIESS DAVIESS DAVIESS DAVIESS DAVIESS	A104 A104 A104 A104	CT_NAME OWENSBORO#4 OWENSBORO#4 OWENSBORO#4 OWENSBORO#4	0004 0004	CENSUS BLCK 101A 1111 199A	SECT 0201
16 17 18 19 20 21 22 23	COUNTY DAVIESS DAVIESS DAVIESS DAVIESS DAVIESS DAVIESS	A104 A104 A104 A104 A104	CT_NAME OWENSBORO #4 OWENSBORO #4 OWENSBORO #4 OWENSBORO #4 OWENSBORO #4	0004 0004 0004 0004	CENSUS BLCK 101A 1111 199A 199B	SECT 0201
16 17 18 19 20 21 22 23 24	COUNTY DAVIESS DAVIESS DAVIESS DAVIESS DAVIESS DAVIESS DAVIESS	A104 A104 A104 A104 A104 A104	OWENSBORO #4 OWENSBORO #4 OWENSBORO #4 OWENSBORO #4 OWENSBORO #4 OWENSBORO #4	0004 0004 0004 0004	-CENSUS -BLCK	SECT 0201 0301
16 17 18 19 20 21 22 23 24 25	COUNTY DAVIESS	A104 A104 A104 A104 A104 A104 A104 A104	OWENSBORO #4 OWENSBORO #4 OWENSBORO #4 OWENSBORO #4 OWENSBORO #4 OWENSBORO #4 OWENSBORO #4	0004 0004 0004 0004 0004	-CENSUS -BLCK	SECT 0201

Amy Feldman, Franklin Circuit Clerk

1	DAVIESS	A107	OWENSBORO #7		
2	DAVIESS	A107	OWENSBORO #7	0003	701
3	DAVIESS	A107	OWENSBORO #7	0003	702
4	DAVIESS	A107	OWENSBORO #7	0003	711
5	DAVIESS	A107	OWENSBORO #7	0004	406
6	DAVIESS	A107	OWENSBORO #7	0004	407
7	DAVIESS	A107	OWENSBORO #7	0004	408
8	DAVIESS	A107	OWENSBORO #7	0004	409
9	<u>DAVIESS</u>	A107	OWENSBORO #7	0004	410
10	DAVIESS	A107	OWENSBORO #7	0004	411
11	DAVIESS	A107	OWENSBORO #7	0004	412
12	DAVIESS	A107	OWENSBORO #7	0004	413
13	DAVIESS	A107	OWENSBORO #7	0004	414
14	DAVIESS	A107	OWENSBORO #7	0004	415
15	DAVIESS	A107	OWENSBORO #7	0004	416
16	DAVIESS	A107	OWENSBORO #7	0004	417
17	DAVIESS	A107	OWENSBORO #7	0004	418
18	DAVIESS	A107	OWENSBORO #7	0004	419
19	DAVIESS	A107	OWENSBORO #7	0004	420
20	DAVIESS	A107	OWENSBORO #7	0004	421
21	DAVIESS	A107	OWENSBORO #7	0004	422
22	DAVIESS	_A107	OWENSBORO #7	0004	423
23	DAVIESS	A117	OWENSBORO #17	7.46	
24	DAVIESS	A118	OWENSBORO #18		
25	DAVIESS	A119	OWENSBORO #19		
26	DAVIESS	A120	OWENSBORO #20		
27	DAVIESS	A120	OWENSBORO #20	0004	201
<u> </u>	VATIESS		Daniel 122 of 282	=	(4)

Filed

1	DAVIESS	A120	OWENSBORO #20	0004	202
2	DAVIESS	A120	OWENSBORO #20	0004	203
3	DAVIESS	A120	OWENSBORO #20	0004	204
4	DAVIESS	A120	OWENSBORO #20	0004	205
5	DAVIESS	A120	OWENSBORO #20	0004	206
6	DAVIESS	A120	OWENSBORO #20	0004	207
7	DAVIESS	A120	OWENSBORO #20	0004	208
8	DAVIESS	A120	OWENSBORO #20	0004	209
9	DAVIESS	A120	OWENSBORO #20	0004	210
10	DAVIESS	A120	OWENSBORO #20	0004	211
11	DAVIESS	A120	OWENSBORO #20	0004	212
12	DAVIESS	A120	OWENSBORO #20	0004	213
13	DAVIESS	A120	OWENSBORO #20	0004	214
14	DAVIESS	A120	OWENSBORO #20	0004	215
15	DAVIESS	A120	OWENSBORO #20	0004	216
16	DAVIESS	A120	OWENSBORO #20	0004	217
17	DAVIESS	A120	OWENSBORO #20	0004	218
18	DAVIESS	A120	OWENSBORO #20	0004	219
19	DAVIESS	A120	OWENSBORO #20	0004	220
20	DAVIESS	A120	OWENSBORO #20	0004	816
21	DAVIESS	A120	OWENSBORO #20	0004	<u>817</u>
22	DAVIESS	A120	OWENSBORO #20	0004	818
23	DAVIESS	A120	OWENSBORO #20	0004	819
24	DAVIESS	A120	OWENSBORO #20	0004	824
25	<u>DAVIESS</u>	A120	OWENSBORO #20	0004	825
26	DAVIESS	A120	OWENSBORO #20	0004	828
27	DAVIESS	A120	OWENSBORO #20	0004	829
			12		

1	DAVIESS	A120	OWENSBORO #20	0009	103	
2	DAVIESS	A120	OWENSBORO #20	0009	104A	0201
3	DAVIESS	A120	OWENSBORO #20	0009	104B	0301
4	DAVIESS	A120	OWENSBORO #20	0009	104B	0303
5	DAVIESS	A120	OWENSBORO #20	0009	301B	
6	DAVIESS	A120	OWENSBORO #20	0009	301C	0302
7	DAVIESS	A120	OWENSBORO #20	0009	302A	0402
8	DAVIESS	A120	OWENSBORO #20	0009	302B	0202
9	DAVIESS	A120 _	OWENSBORO #20	0009	303A	0202
10	DAVIESS	A120	OWENSBORO #20	0009	304A	
11	DAVIESS	A120	OWENSBORO #20	0009	<u> 305</u>	
12	DAVIESS	_A120	OWENSBORO #20	0009	<u> 306</u>	
13	DAVIESS	A132	OWENSBORO #32			
14	DAVIESS	A141	OWENSBORO #41			
15	DAVIESS	A141	OWENSBORO #41	001702	108A	
16	DAVIESS	A146	FORTY SIX			
17	DAVIESS	A148 0202	FORTY EIGHT			
18	DAVIESS	A148 0202	FORTY EIGHT	0009	301C	0303
19	DAVIESS	F101	SOUTH WHITESVILLE			
20	DAVIESS	F103	HABIT			
21	DAVIESS	F104	NORTH WHITESVILLE			
22	DAVIESS	G101	KNOTTSVILLE			
23	DAVIESS	G102	MACEO			
24	DAVIESS	G103	YELVINGTON			
25	DAVIESS	H101	FIELDS			
26	DAVIESS	H101	FIELDS	001702	103B	0202
27	DAVIESS	H101	FIELDS	001702	104A	0202
			, to			

05/16/2022

48A67382-5797-4699-AB11-E136BF2C53FF: 000209 of 000530

EXH: 000137 of 000384

1	DAVIESS	H101	FIELDS	001702 104D	0201
2	DAVIESS	H101	FIELDS	001702 104E	
3	DAVIESS	H101	FIELDS	001702 105	
4	DAVIESS	H101	FIELDS	001702 106B	0302
5	DAVIESS	H101_	FIELDS	001702 107	
6	DAVIESS	H101	FIELDS	001702 108B	
7	DAVIESS	H101	FIELDS	001702 109B	
8	DAVIESS	H101	FIELDS	001702 502A	0201
9	DAVIESS	H101	FIELDS	001702 502B	
10	DAVIESS	H101	FIELDS	001702 503B	
11	DAVIESS	<u> </u>	FIELDS	001702 504	
12	DAVIESS	H101	FIELDS	001702 505	
13	DAVIESS	H101	FIELDS	001702 506	
14	DAVIESS	H101	FIELDS	001702 508	
15	DAVIESS	H101	FIELDS	001702 511B	
16	DAVIESS	H101	FIELDS	001702 512	
17	DAVIESS	H102 0301	NORTH SEVEN HILLS		
18	DAVIESS	H102 0302	NORTH SEVEN HILLS		
19	DAVIESS	H102 0303	NORTH SEVEN HILLS	ž	
20	DAVIESS	H103	<u>PHILPOT</u>		
21	DAVIESS	H104	LOCKHART	-	
22	<u>DAVIESS</u>	H105	TOLLGATE		
23	DAVIESS	H106 0201	RIVERVIEW	3+4-	
24	DAVIESS	H106 0202	<u>RIVERVIEW</u>		
25	DAVIESS	H107	ENSOR		
26	DAVIESS	H108 0601	SOUTH SEVEN HILLS		
27	DAVIESS	H108 0602	SOUTH SEVEN HILLS		

05/16/2022 Amy Feldman, Franklin Circuit Clerk

DAVIESS 1 H108 0603 SOUTH SEVEN HILLS

- 2 **DAVIESS** H108 0604 SOUTH SEVEN HILLS
- H108 0605 SOUTH SEVEN HILLS 3 **DAVIESS**
- H108 0606 4 DAVIESS SOUTH SEVEN HILLS
- H109 THOROBRED EAST 5 DAVIESS
- **SOUTHTOWN Z013 DAVIESS** 6
- 7 DAVIESS Z013 SOUTHTOWN 0009 301C 0301
- Z013 **SOUTHTOWN** 0009 302A 8 **DAVIESS** 0401
- Z013 **SOUTHTOWN** 0009 302A 0403 9 **DAVIESS**
- 0009 10 DAVIESS Z013 **SOUTHTOWN** 302A 0404
- 0009 **DAVIESS** Z013 **SOUTHTOWN** 302B 0201 11
- 0009 303A 0201 Z013 **SOUTHTOWN** 12 **DAVIESS**
- 0009 303B **Z013 SOUTHTOWN** 13 **DAVIESS**
- 0009 303C 14 **DAVIESS Z013 SOUTHTOWN**
- 0009 **Z013 SOUTHTOWN** 304B 15 **DAVIESS**
- 0009 401C SOUTHTOWN **Z013** 16 DAVIESS
- DAVIESS Z017 **FIELDS** 17
- **Z018 FIELDS** 18 **DAVIESS**
- 19 **HANCOCK**
- SECTION 15. KRS 5.215 IS REPEALED AND REENACTED TO READ AS 20
- FOLLOWS: 21
- The Fifteenth Representative District shall consist of the following territory: 22
- ---CENSUS---23
- TRACT BLCK SECT PREC SECT NAME 24 COUNTY
- 25 **CHRISTIAN**
- NORTH PEMBROKE F101 26 **CHRISTIAN**
- NORTH PEMBROKE 2012 257 F101 27 **CHRISTIAN**

1	<u>CHRISTIAN</u>	F101	NORTH PEMBROKE	2012	258	
2	CHRISTIAN	F101	NORTH PEMBROKE	2012	259	
3	CHRISTIAN	F101	NORTH PEMBROKE	2012	260	
4	CHRISTIAN	F101	NORTH PEMBROKE	2012	269	
5	CHRISTIAN	F101	NORTH PEMBROKE	2012	<u> 270</u>	
6	<u>CHRISTIAN</u>	F101	NORTH PEMBROKE	2012	271	
7	CHRISTIAN	G103	MORRIS			
8	<u>CHRISTIAN</u>	G103	MORRIS	2003	309A	
9	CHRISTIAN	G103	MORRIS	2003	309B	
10	CHRISTIAN	G103	MORRIS	2003	<u>310</u>	
11	CHRISTIAN	G103	MORRIS	2003	311	
12	<u>CHRISTIAN</u>	G103	MORRIS	2003	<u> 315</u>	
13	CHRISTIAN	G103	MORRIS	2003	401A	
14	CHRISTIAN	G103	MORRIS	2003	401B	
15	<u>CHRISTIAN</u>	G103	MORRIS	2003	406	
16	CHRISTIAN	G103	MORRIS	2003	417	
17	<u>CHRISTIAN</u>	G103	MORRIS	2003	501	
18	CHRISTIAN	G103	MORRIS	2003	502A	0202
19	CHRISTIAN	G103	MORRIS	2003	502B	
20	<u>CHRISTIAN</u>	G103	MORRIS	2003	511B	
21	CHRISTIAN	G103	MORRIS	2003	514	
22	CHRISTIAN	G103	MORRIS	2012	221	
23	CHRISTIAN	G103	MORRIS	2012	222	0201
24	CHRISTIAN	G103	MORRIS	2012	229A	
25	CHRISTIAN	G103	MORRIS	2012	229B	0201
26	CHRISTIAN	G103	MORRIS	2012	231	0202
27	CHRISTIAN	G103	MORRIS	2012	262	0201
-•						

Filed

48A67362-5797-4699-AB11-E136BF2C53FF: 000211 of 000530

1	CHRISTIAN	G103	MORRIS	2012 264	
2	CHRISTIAN	G103	MORRIS	2012 265	
3	<u>CHRISTIAN</u>	G103	MORRIS	2012 266	
4	<u>CHRISTIAN</u>	G103	MORRIS	2012 267	
5	<u>CHRISTIAN</u>	G103	MORRIS	2012 268	
6	<u>CHRISTIAN</u>	G103	MORRIS	2013 104	
7	CHRISTIAN	G103	MORRIS	2013 105B	0201
8	<u>CHRISTIAN</u>	G103	MORRIS	2013 106	
9	CHRISTIAN	G103	MORRIS	2013 107	
10	CHRISTIAN	G103	MORRIS	2013 108	
11	<u>CHRISTIAN</u>	G103	MORRIS	2013 109	
12	<u>CHRISTIAN</u>	G103	MORRIS	2013 199	
13	CHRISTIAN	H101	LAMB'S GARAGE		
14	<u>CHRISTIAN</u>	H101	LAMB'S GARAGE	2009 101	
15	CHRISTIAN	H101	LAMB'S GARAGE	2009 102	
16	CHRISTIAN	_H101	LAMB'S GARAGE	2009 104	
17	CHRISTIAN	H101	LAMB'S GARAGE	2009105	
18	CHRISTIAN	H101	LAMB'S GARAGE	2009 106	
19	CHRISTIAN	H101	LAMB'S GARAGE	2009 107	
20	CHRISTIAN	H101	LAMB'S GARAGE	2009 108	
21	CHRISTIAN	H101	LAMB'S GARAGE	2009 109	
		H101	LAMB'S GARAGE	2009 199	
22	CHRISTIAN				0201
23	<u>CHRISTIAN</u>	H101	LAMB'S GARAGE	2011 170	_0201
24	<u>CHRISTIAN</u>	H101	LAMB'S GARAGE	2011 171	0201
25	<u>CHRISTIAN</u>	<u> H101</u>	LAMB'S GARAGE	2011 172	
26	CHRISTIAN	<u>H101</u>	LAMB'S GARAGE	2011 173	0201
27	CHRISTIAN	H101	LAMB'S GARAGE	2011 174	

05/16/2022

22-CI-00047 05/16/2022

1	<u>CHRISTIAN</u>	<u> H101</u>	LAMB'S GARAGE	<u> 2011 175</u>	
2	CHRISTIAN	H101	LAMB'S GARAGE	2011 182	
3	CHRISTIAN	H101	LAMB'S GARAGE	2011 183	
4	<u>CHRISTIAN</u>	_H101_	LAMB'S GARAGE	2011 184	
5	CHRISTIAN	H101	LAMB'S GARAGE	2011 185	
6	CHRISTIAN	H101	LAMB'S GARAGE	2011 186	
7	CHRISTIAN	H101	LAMB'S GARAGE	2011 187	
8	CHRISTIAN	HIOI	LAMB'S GARAGE	<u> 2011 188</u>	
9	CHRISTIAN	H101	LAMB'S GARAGE	2011 189 02	<u>01</u>
10	CHRISTIAN	H101	LAMB'S GARAGE	2011 190	
11	CHRISTIAN	H101	LAMB'S GARAGE	2011 191	
12	CHRISTIAN	H101	LAMB'S GARAGE	2011 192	
13	<u>CHRISTIAN</u>	H101	LAMB'S GARAGE	2011 193	
14	CHRISTIAN	H101	LAMB'S GARAGE	2011 194 02	<u>01</u>
15	CHRISTIAN	H101	LAMB'S GARAGE	2012 144	
16	CHRISTIAN	H101	LAMB'S GARAGE	2012 145	
17	CHRISTIAN	H101	LAMB'S GARAGE	2012 146	
18	CHRISTIAN	H101	LAMB'S GARAGE	2012 148	
19	CHRISTIAN	H101	LAMB'S GARAGE	2012 149	
20	CHRISTIAN	H101	LAMB'S GARAGE	2012 150	
21	CHRISTIAN	H101	LAMB'S GARAGE	2012 151	
22	<u>CHRISTIAN</u>	H101	LAMB'S GARAGE	2012 152	
23	CHRISTIAN	H101	LAMB'S GARAGE	2012 153	
24	CHRISTIAN	H101	LAMB'S GARAGE	2012 154	
25	CHRISTIAN	H101	LAMB'S GARAGE	2012 155	
26	CHRISTIAN	H101	LAMB'S GARAGE	2012 156	
27	CHRISTIAN	H101	LAMB'S GARAGE	2012 157	
_,					

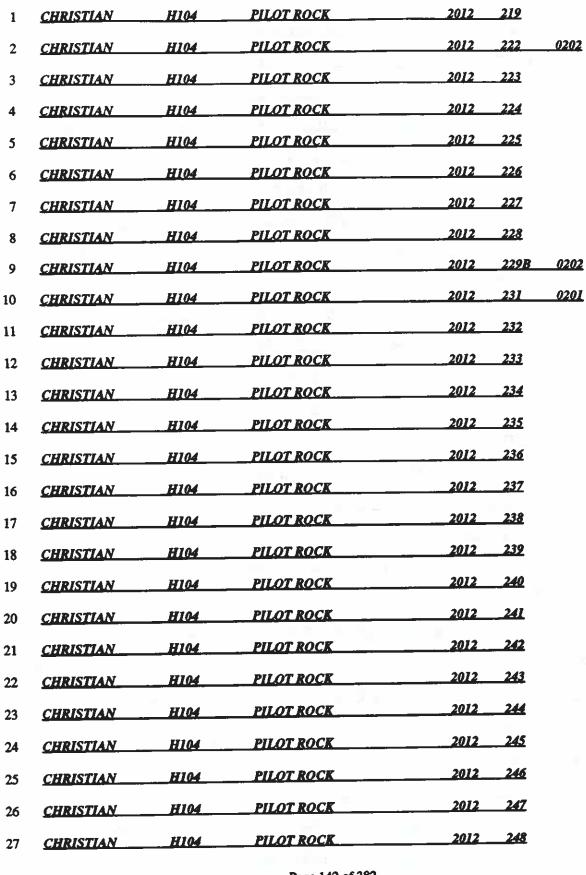
1	CHRISTIAN	<u> #101</u>	LAMB'S GARAGE	2012 158	
2	CHRISTIAN	H101	LAMB'S GARAGE	2012 159	
3	CHRISTIAN	H101	LAMB'S GARAGE	2012 160	
4	CHRISTIAN	H101	LAMB'S GARAGE	2012 161	
5	CHRISTIAN	H101	LAMB'S GARAGE	2012 162	
6	CHRISTIAN	H101	LAMB'S GARAGE	2012 163	
7	CHRISTIAN	H101	LAMB'S GARAGE	2012 199	
8	CHRISTIAN	H104	PILOT ROCK		
9	CHRISTIAN	H104	PILOT ROCK	2012 111	0201
10	<u>CHRISTIAN</u>	H104	PILOT ROCK	2012 115	0201
11	CHRISTIAN	H104	PILOT ROCK	2012 119	0201
12	CHRISTIAN	H104	PILOT ROCK	2012 120	0201
13	<u>CHRISTIAN</u>	H104	PILOT ROCK	2012 125	
14	CHRISTIAN	H104	PILOT ROCK	2012126	
15	CHRISTIAN	H104	PILOT ROCK	2012 127	
16	CHRISTIAN	H104	PILOT ROCK	2012 128	
17	CHRISTIAN	H104	PILOT ROCK	2012 129	
18	<u>CHRISTIAN</u>	H104	PILOT ROCK	2012 130	0301
19	CHRISTIAN	H104	PILOT ROCK	2012 131	
20	CHRISTIAN	H104	PILOT ROCK	2012 132	
21	<u>CHRISTIAN</u>	H104	PILOT ROCK	2012 133	0202
22	CHRISTIAN	H104	PILOT ROCK	2012 134	0202
23	CHRISTIAN	H104	PILOT ROCK	2012 139	0202
24	CHRISTIAN	H104	PILOT ROCK	2012 143	
25	CHRISTIAN	H104	PILOT ROCK	2012 170	
26	CHRISTIAN	H104	PILOT ROCK	2012 171	
27	CHRISTIAN	H104	PILOT ROCK	2012172	

05/16/2022

96 RS BR 1359

48A67362-5797-4699-AB11-E136BF2C53FF: 000215 of 000530

1	<u>CHRISTIAN</u>	H104	PILOT ROCK	2012 173
2	CHRISTIAN	H104	PILOT ROCK	2012 174
3	CHRISTIAN	H104	PILOT ROCK	<u> 2012 175</u>
4	CHRISTIAN	H104	PILOT ROCK	2012 176
5	CHRISTIAN	H104	PILOT ROCK	2012 177
6	CHRISTIAN	H104	PILOT ROCK	2012 178
7	CHRISTIAN	H104	PILOT ROCK	2012 179
8	CHRISTIAN	H104	PILOT ROCK	2012 180
9	CHRISTIAN	H104	PILOT ROCK	2012 199
10	CHRISTIAN	<u>H104</u>	PILOT ROCK	2012 201
11	CHRISTIAN	H104	PILOT ROCK	2012 202
12	<u>CHRISTIAN</u>	H104	PILOT ROCK	2012 203
13	CHRISTIAN	H104	PILOT ROCK	2012 204
14	<u>CHRISTIAN</u>	H104	PILOT ROCK	2012 205
15	CHRISTIAN	H104	PILOT ROCK	2012 206
16	CHRISTIAN	H104	PILOT ROCK	2012 207
17	CHRISTIAN	H104	PILOT ROCK	2012 208
18	CHRISTIAN	H104	PILOT ROCK	2012 209
19	CHRISTIAN	H104	PILOT ROCK	2012
20	CHRISTIAN	H104	PILOT ROCK	2012 211
21	CHRISTIAN	H104	PILOT ROCK	2012 212
22	CHRISTIAN	H104	PILOT ROCK	2012213
23	CHRISTIAN	H104	PILOT ROCK	2012 214
24	<u>CHRISTIAN</u>	H104	PILOT ROCK	2012 215
25	CHRISTIAN	H104	PILOT ROCK	2012 216
26	CHRISTIAN	H104	PILOT ROCK	2012 217
27	<u>CHRISTIAN</u>	H104	PILOT ROCK	2012 218 0202



05/16/2022

Filed

48A67362-5797-4699-AB11-E136BF2C53FF: 000217 of 000530

1	CHRISTIAN	H104	PILOT ROCK	2012 249	
2	CHRISTIAN	H104	PILOT ROCK	2012 250	
3	CHRISTIAN	H104	PILOT ROCK	2012 251	
4	CHRISTIAN	H104	PILOT ROCK	2012 252	
5	CHRISTIAN	H104	PILOT ROCK	2012 253	
6	CHRISTIAN	H104	PILOT ROCK	2012 254	
7	CHRISTIAN	H104	PILOT ROCK	2012 255	
8	<u>CHRISTIAN</u>	H104	PILOT ROCK	2012 256	
9	CHRISTIAN	H104	PILOT ROCK	2012 261	
10	CHRISTIAN	H104	PILOT ROCK	2012 262 020	2
11	CHRISTIAN	H104	PILOT ROCK	2012 263	
12	CHRISTIAN	H104	PILOT ROCK	2012 272	
13	CHRISTIAN	H104	PILOT ROCK	2012 273	
14	CHRISTIAN	H104	PILOT ROCK	2012 299	
15	CHRISTIAN	H105	LACY SCHOOL		
16	CHRISTIAN	H106	APEX		
17	MUHLENBERG				
18	SECTION	16. KRS	5.216 IS REPEALED A	ND REENACTED TO REA	D AS
19	FOLLOWS:				
20	The Sixteenth R	epresentativ	e District shall consist of	the following territory:	
21		*		CENSUS	
22	COUNTY	PREC SE	CT_NAME	TRACT BLCK SEC	I
23	BUTTLER				
24	DAVIESS				
25	DAVIESS	E102	PLEASANT RIDGE		
26	DAVIESS	E103	UTICA		
2-7	DATHESS	F144	1446015777		

<u>OHIO</u>

2	SECTION 17	KRS 5.2	17 IS REPEALED AND	REENACTE	ED TO	READ AS
3	FOLLOWS:					
4	The Seventeenth Re	presentativ	e District shall consist of t	he following	territor	<u>v:</u>
5				***	CENSUS	
6	COUNTY	PREC SECT	NAME	TRACT	BLCK	SECT
7	<u>LOGAN</u>					
8	<u>TODD</u>					
9	SECTION 18.	KRS 5.2	18 IS REPEALED AND	REENACTE	ED TO	READ AS
10	FOLLOWS:					
11	The Eighteenth Rep	resentative	District shall consist of th	e following	territory	<u>:</u>
12					<u>CENSUS</u>	<u></u>
13	COUNTY	PREC SECT	NAME	TRACT	BLCK	SECT
14	ALLEN					
15	<u>SIMPSON</u>					
16	<u>WARREN</u>					
17	WARREN	0107	MOTLEY			
18	WARREN	D107	MOTLEY	0115	243	0202
19	WARREN	D107	MOTLEY	0115	244	
20	WARREN	D107	MOTLEY	0115	346	
21	WARREN	D 107	MOTLEY	0115	<u>347</u>	
22	WARREN	D107	MOTLEY	0115	<u>348</u>	
23	WARREN	D107	MOTLEY	0115	<u>349</u>	
24	WARREN	D107	MOTLEY	0115	350	0202
25	WARREN	D109	ALVATON			
26	WARREN	D109	ALVATON	0115	101	
27	WARREN	D109	ALVATON	0115	102	
Filed	22-CI-00047 BR135900.100-1359	05/16/202	Page 144 of 382 Amy Feldman, Fra	nklin Circuit	Clerk	

48A67362-5797-4699-AB11-E136BF2C53FF: 000219 of 000530

1	WARREN	D109	ALVATON	0115 103	
2	WARREN	D109	ALVATON	0115 104	
3	WARREN	D109	ALVATON	<u>0115 105</u>	
4	WARREN	D109	ALVATON	0115 106	
5	WARREN_	D109	ALVATON	0115 107	
6	WARREN	D109	ALVATON	0115 110	
7	WARREN	D109	ALVATON	0115 111	
8	WARREN	D109	ALVATON	0115 112	
9	WARREN	D109	ALVATON	0115 113	
10	WARREN	D109	ALVATON	0115 114	
11	WARREN	D109	ALVATON	0115 115	
12	WARREN	D109	ALVATON	0115 145	
13	WARREN	D109	ALVATON	0115 232	
14	WARREN	D109	ALVATON	0115 234	
15	WARREN	D109	ALVATON	0115 23 <u>5</u>	
16	WARREN	D109	ALVATON	0115 236	
17	WARREN	D109	ALVATON	0115 237	
18	WARREN	D109	ALVATON	0115 238	
19	WARREN	D109	ALVATON	0115 239	
20	WARREN	D109	ALVATON	0115 240	
21	WARREN	D109	ALVATON	0115 241	
22	WARREN	D109	ALVATON	0115 242	
23	WARREN	D109	ALVATON	0115 243 026	1
24	WARREN	D109	ALVATON	0115 245	
25	WARREN	D109	ALVATON	0115 246	
26	WARREN	D109	ALVATON	0115 247	
27	WARREN	D109	ALVATON	0115 248	

BR135900.100-1359

Filed

1	WARREN	D109	ALVATON	0115 249	2
2	WARREN	D109	ALVATON	0115 250	2
3	WARREN	D109	ALVATON	0115 25	L
4	WARREN	D109	ALVATON	0115 350	0201
5	WARREN	D109	ALVATON	0115 35	L
6	WARREN	D109	ALVATON	0119 30	Z
7	WARREN	D110	DRAKE		
8	WARREN	F101	WOODBURN		
9	WARREN	F102	PLANO		
10	WARREN	F102	PLANO	0119 214	£
11	WARREN	F102	PLANO	0119 215	<u> </u>
12	WARREN	F102	PLANO	0119 216	í
13	WARREN	F102	PLANO	0119 217	0303
14	WARREN	F102	PLANO	0119 218	0202
15	WARREN	F102	PLANO	0119 30	L
16	WARREN	F102	PLANO	0119 302	2
17	WARREN	F102	PLANO	0119 303	E
18	WARREN	F102	PLANO	0119 304	£
19	WARREN	F102	PLANO	0119 305	i
20	WARREN	F102	PLANO	0119 300	<u> </u>
21	WARREN	F102	PLANO	0119 308	2
22	WARREN	F102	PLANO	0119 30	2
23	WARREN	F102	PLANO	0119 310	2
24	WARREN	F102	PLANO	0119 31	L
25	WARREN	F102	PLANO	0119 31	2
26	WARREN	F102	PLANO	0119 31.	ž
27	WARREN	F102	PLANO	0119 31-	e e
٠.					

22-CI-00047

48A67362-5797-4699-AB11-E136BF2C53FF: 000221 of 000530

96 RS BR 1359

1	WARREN	F102	PLANO	0119 315	
2	WARREN	F102	PLANO	0119 316	
3	WARREN	F102	PLANO	0119 317	
4	WARREN	F102	PLANO	0119 318	
5	WARREN	F102	PLANO	0119 319	
6	WARREN	F102	PLANO	0119 320	
7	WARREN	F102	PLANO	0119 321	
8	WARREN	F102	PLANO	0119 322	
9	WARREN	F102	PLANO	0119 323	
10	WARREN	F104	ROCKFIELD		
11	WARREN	F104	ROCKFIELD	0119 102	0201
12	WARREN	F104	ROCKFIELD	0119 103	0201
13	WARREN	F104	ROCKFIELD	0119 109	0201
14	WARREN	F104	ROCKFIELD	0119 110	
15	WARREN	F104	ROCKFIELD	0119 111	0201
16	WARREN	F104	ROCKFIELD	0119 112	
17	WARREN	F104	ROCKFIELD	0119 114	0302
18	WARREN	F104	ROCKFIELD	0119 199B	
19	WARREN	F105	RICHPOND		
20	WARREN	F105	RICHPOND	0119 101	
21	WARREN	F105	RICHPOND	0119 102	0202
22	WARREN	F105	RICHPOND	0119 103	0202
23	WARREN	F105	RICHPOND	0119 114	0303
24	WARREN	F105	RICHPOND	0119 115C	0202
25	WARREN	F105	RICHPOND	0119 207	
26	WARREN	F105	RICHPOND	0119 208	
27	WARREN	F105	RICHPOND	0119 210	

1	WARREN	F105	RICHPOND	0119	211B	0202
2	WARREN	F105	RICHPOND	0119	212	
3	WARREN	F105	RICHPOND	0119	217	0302
4	WARREN	F105	RICHPOND	0119	228B	0202
5	WARREN	F105	RICHPOND	0119_	229	0202
6	SECTION	N 19. KRS	5.219 IS REPEALED AND	REENACT	ED TO	READ AS
7	FOLLOWS:					
8	The Nineteenth	Representati	ve District shall consist of th	he following	<u>territor</u>	<u>y:</u>
9				••	-CENSU	<u>S</u>
10	COUNTY	PREC SEC	CT_NAME	TRACT	BLCK	SECT
11	<u>WARREN</u>					
12	WARREN	A101	WHAYNE SUPPLY			
13	WARREN	A102	BROADWAY			
14	WARREN	A103	MUNICIPAL PARK			
15	<u>WARREN</u>	A104	POTTER GRAY			
16	WARREN	A106	T. C. CHERRY			
17	WARREN	A107	BRIARWOOD			
18	WARREN	A108	SHIVE KIEL			
19	WARREN	A109	GREENWOOD			
20	WARREN	A110	<u> FASTWOOD</u>			
21	WARREN	ATII	AIRPORT			
22	WARREN	B101	B.G. TOWERS			
23	WARREN	B103	HILLVIEW			
24	WARREN	<u>B108</u>	OCTAGON CASTLE			
25	WARREN	<u>B108</u>	OCTAGON CASTLE	0103	502	0201
26	WARREN	B108	OCTAGON CASTLE	0103	503	
27	WARREN	B108	OCTAGON CASTLE	0103	504	

22-CI-00047

1	WARREN	B108	OCTAGON CASTLE	0103	<u>505</u>	
2	WARREN	B108	OCTAGON CASTLE	0103	<u>506</u>	
3	WARREN	B108	OCTAGON CASTLE	0103	507	
4	WARREN	B108	OCTAGON CASTLE	0112	303A	
5	WARREN	B108	OCTAGON CASTLE	0112	304A	
6	WARREN	B108	OCTAGON CASTLE	0112	309	
7	WARREN	C101	CARVER HARRIS I			
8	WARREN	C102	CARVER HARRIS II			
9	WARREN	C103	MILLERS II			
10	WARREN	C104	MCNEIL.			
11	WARREN	C105	CABELL			
12	WARREN	C106	CRESTMOOR			
13	WARREN	C107	HUNTING CREEK			
14	WARREN	D108	MT. VICTOR I			
15	WARREN	D108	MT. VICTOR I	0107	101B	
16	WARREN	D108	MT. VICTOR I	0114	302C	
17	WARREN	DI08	MT. VICTOR I	0114	309B	
18	WARREN	D108	MT. VICTOR I	0114	318B	
19	WARREN	D108	MT. VICTOR I	0114	<u> 319</u>	
20	WARREN	D108	MT. VICTOR I	0114	320A	
21	WARREN	D108	MT. VICTOR I	0114	320B	
22	WARREN	D108	MT. VICTOR I	0114	415B . 0	<u>101</u>
23	WARREN	D108	MT. VICTOR I	0114	415C	
24	WARREN	D108	MT. VICTOR I	0114	416C	
25	WARREN	D108	MT. VICTOR I	0114	<u>416D</u>	
26	WARREN	D112	RIVERVIEW			
27	WARREN	F106	WATTS MILL I			

Amy Feldman, Franklin Circuit Clerk

1	WARREN	F106	WATTS MILL I	0107	224	0202
2	WARREN	F106	WATTS MILL I	0107	227	0202
3	WARREN	F106	WATTS MILL I	0107	228	0201
4	WARREN	F106	WATTS MILL I	0107	301A	0201
5	WARREN	F106	WATTS MILL I	0107	301B	
6	WARREN	F106	WATTS MILL I	0107	304A	
7	WARREN	F106	WATTS MILL I	0107	304B	
8	WARREN	F106	WATTS MILL I	0107	305	
9	<u>WARREN</u>	F106	WATTS MILL I	0107	306	0201
10	WARREN	F106	WATTS MILL I	0107	307	0201
11	WARREN	F106	WATTS MILL I	0107	308	
12	WARREN	F106	WATTS MILL I	0107	<u> 309</u>	
13	WARREN	F106	WATTS MILL I	0107	310A	0201
14	WARREN	F106	WATTS MILL I	0107	310B	<u>0201</u>
15	WARREN	F106	WATTS MILL I	0107	311	
16	WARREN	F106	WATTS MILL I	0107_	312	0201
17	WARREN	F106	WATTS MILL I	0107_	<u>313</u>	
18	WARREN	F106	WATTS MILL I	0107	314	
19	WARREN	F106	WATTS MILL I	0107	315	
	WARREN	F106	WATTS MILL I	0108	203B	
20		F106	WATTS MILL I	0108	301	0201
21	WARREN	F106	WATTS MILL I	0108	303A	0202
22	WARREN		WATTS MILL #2			
23	<u>WARREN</u>	F108				
24	WARREN	F109	MT. VICTOR II	0107	310B	0202
25	WARREN	F109	MT. VICTOR II			0202
26	WARREN	F109	MT. VICTOR II	0107_	312	_
27	WARREN	F109	MT. VICTOR II	0108_	301	0202

1	WARREN	F109	MT. VICTOR II	0100	406 B	
				0108	<u>405B</u>	
2	WARREN	F109	MT. VICTOR II	0108	_406B	
3	WARREN	F109	MT. VICTOR II	0108	407A	0201
4	WARREN	F109	MT. VICTOR II	0108	<u>407B</u>	
5	WARREN	F109	MT. VICTOR II	0108	409B	0201
6	WARREN	F109	MT. VICTOR II	0108	411A	
7	WARREN	F109	MT. VICTOR II	0108	<u>411B</u>	
8	WARREN	F109	MT. VICTOR II	0108	412	
9	WARREN	_F109	MT. VICTOR II	0108	<u>413</u>	
10	WARREN	F109	MT. VICTOR II	0108	414	
11	WARREN	F110	MILLERS I			
12	SECTION 2	20. KRS 5.2	220 IS REPEALED AND REI	ENACT	ED TO I	READ AS
13	FOLLOWS:					
14	The Twentieth Re	presentative .	District shall consist of the foll	lowing t	erritory:	
14 15	The Twentieth Re	presentative	District shall consist of the foll	-	erritory: -CENSUS	
	The Twentieth Re	presentative PREC SECT	· · ·		•	
15			· · ·		CENSUS	
15 16	COUNTY		· · ·		CENSUS	
15 16 17	<u>COUNTY</u> <u>WARREN</u>	PREC SECT	NAME		CENSUS	
15 16 17 18	COUNTY WARREN WARREN	PREC SECT	NAME IITH ST. FIRE STA.		CENSUS	
15 16 17 18 19	COUNTY WARREN WARREN WARREN	PREC SECT	NAME LITH ST. FIRE STA. CHURCH ST.		CENSUS	
15 16 17 18 19 20	COUNTY WARREN WARREN WARREN WARREN	PREC SECT B102 B104 B105	NAME IITH ST. FIRE STA. CHURCH ST. DELAFIELD II		CENSUS	
15 16 17 18 19 20 21	COUNTY WARREN WARREN WARREN WARREN WARREN	PREC SECT B102 B104 B105 B106	NAME IITH ST. FIRE STA. CHURCH ST. DELAFIELD II REELS		CENSUS	
15 16 17 18 19 20 21 22	COUNTY WARREN WARREN WARREN WARREN WARREN WARREN	PREC SECT B102 B104 B105 B106 B107	IITH ST. FIRE STA. CHURCH ST. DELAFIELD II REELS GREENMEADOWS		CENSUS	
15 16 17 18 19 20 21 22 23	COUNTY WARREN WARREN WARREN WARREN WARREN WARREN WARREN WARREN	PREC SECT B102 B104 B105 B106 B107 B108	IITH ST. FIRE STA. CHURCH ST. DELAFIELD II REELS GREENMEADOWS OCTAGON CASTLE	TRACT	BLCK	SECT
15 16 17 18 19 20 21 22 23 24	COUNTY WARREN WARREN WARREN WARREN WARREN WARREN WARREN WARREN WARREN	PREC SECT B102 B104 B105 B106 B107 B108 B108	IITH ST. FIRE STA. CHURCH ST. DELAFIELD II REELS GREENMEADOWS OCTAGON CASTLE	TRACT	BLCK 308	SECT
15 16 17 18 19 20 21 22 23 24 25	COUNTY WARREN	PREC SECT B102 B104 B105 B106 B107 B108 B108 D101	IITH ST. FIRE STA. CHURCH ST. DELAFIELD II REELS GREENMEADOWS OCTAGON CASTLE OCTAGON CASTLE SMITHS GROVE	TRACT	BLCK 308	SECT

EXH: 000153 of 000384

Filed

1	WARREN	D101	SMITHS GROVE	0116 104	
2	WARREN	D101	SMITHS GROVE	0116 105	
3	WARREN	D101	SMITHS GROVE	0116 106A	
4	WARREN	D101	SMITHS GROVE	0116106B	
5	WARREN	D101	SMITHS GROVE	0116 107	
6	WARREN	D101	SMITHS GROVE	0116 108	
7	WARREN	D101	SMITHS GROVE	0116 109	
8	WARREN	D101	SMITHS GROVE	0116 110	
9	WARREN	D101	SMITHS GROVE	0116111	
10	WARREN	D101	SMITHS GROVE	0116 122B	0202
11	WARREN	D101	SMITHS GROVE	0116 124A	
12	WARREN	D101	SMITHS GROVE	0116 124B	
13	WARREN	D101	SMITHS GROVE	0116 125	
14	WARREN	D101	SMITHS GROVE	0116 126	
15	WARREN	D101	SMITHS GROVE	0116 127	
16	WARREN	D101	SMITHS GROVE	0116 128	
17	WARREN	D101	SMITHS GROVE	0116 129	
18	WARREN	D101	SMITHS GROVE	0116 130	
19	WARREN	D101	SMITHS GROVE	0116 131	
20	WARREN	D101	SMITHS GROVE	0116 132A	
21	WARREN	Dtol	SMITHS GROVE	0116 136A	
22	WARREN	D101	SMITHS GROVE	0116 137	
23	<u>WARREN</u>	D101	SMITHS GROVE	0116 138	
24	WARREN	D101	SMITHS GROVE	0116 139	
25	<u>WARRE</u> N	D101	SMITHS GROVE	0116 140	
26	WARREN	D101	SMITHS GROVE	0116 141	
27	WARREN	D101	SMITHS GROVE	0116 142	
			- 440 4000		

Filed

1	WARREN	D101	SMITHS GROVE	0116	143
2	WARREN	D101	SMITHS GROVE	0116	144
3	WARREN	D101	SMITHS GROVE	0116	145
4	WARREN	D101	SMITHS GROVE	0116	146
5	WARREN	D101	SMITHS GROVE	0116	147
6	WARREN	D101	SMITHS GROVE	0116	148
7	WARREN	D101	SMITHS GROVE	0116	149
8	WARREN	D101	SMITHS GROVE	0116	150
9	WARREN	D101	SMITHS GROVE	0116	151
10	WARREN	D101	SMITHS GROVE	0116	152
11	WARREN	D101	SMITHS GROVE	0116	<u> 153</u>
12	WARREN	D101	SMITHS GROVE	0116	<u> 154</u>
13	WARREN	D101	SMITHS GROVE	0116	155
14	WARREN	D101	SMITHS GROVE	0116	<u>156</u>
15	WARREN	D101	SMITHS GROVE	0116	209
16	WARREN	D101	SMITHS GROVE	0116	210
17	WARREN	D101	SMITHS GROVE	0116	211
18	WARREN	D101	SMITHS GROVE	0116	212
19	WARREN	D101	SMITHS GROVE	0116	213
20	WARREN	D101	SMITHS GROVE	0116	214
21	WARREN	D101	SMITHS GROVE	0116	223/
22	WARREN	D101_	SMITHS GROVE	0116	2230
23	WARREN	D101	SMITHS GROVE	0116	224
24	WARREN	D101	SMITHS GROVE	0116	224
25	WARREN	D101	SMITHS GROVE	0116	225
26	WARREN	D101	SMITHS GROVE	0116	226
27	WARREN	D101	SMITHS GROVE	0116	<u> 227</u>



1	WARREN	D101	SMITHS GROVE	0116	228	
2	WARREN	D101	SMITHS GROVE	0116	229	
3	WARREN	D101	SMITHS GROVE	0116	<u> 230</u>	
4	WARREN	D101	SMITHS GROVE	0116	231A	
5	<u>WARREN</u>	D101	SMITHS GROVE	0116	231B	0202
6	WARREN	D101	SMITHS GROVE	0116	232	0202
7	WARREN	D101	SMITHS GROVE	0116	241	0202
8	WARREN	D101	SMITHS GROVE	0116	<u>401</u>	
9	WARREN	D101	SMITHS GROVE	0116	402	
10	WARREN	D101	SMITHS GROVE	0116	403	0202
11	WARREN	D101	SMITHS GROVE	0116	405	0202
12	WARREN	D101	SMITHS GROVE	0116	406	
13	WARREN	D101	SMITHS GROVE	0116	<u>407</u>	
14	WARREN	D101	SMITHS GROVE	0116	408	
15	WARREN	D101	SMITHS GROVE	0116	409	0202
16	WARREN	<u> D101</u>	SMITHS GROVE	0116	417	0303
17	WARREN	D101	SMITHS GROVE	0116	419	0202
18	WARREN	D101	SMITHS GROVE	0116	420	0201
19	WARREN	D101	SMITHS GROVE	0116	422	0202
20	WARREN	D101	SMITHS GROVE	0116	511A	
21	WARREN	D101	SMITHS GROVE	0116	511B	
22	WARREN	D101	SMITHS GROVE	0116	511D	
23	WARREN	D103	<u>HYDRO</u>			
24	WARREN	D103	HYDRO	0115	343	
25	WARREN	D103	HYDRO	0115	<u> 344</u>	
26	WARREN	D103	HYDRO	0116	317	0202
27	WARREN	D103	HYDRO	0116	318	

1	WARREN	D103	HYDRO	0116 320	
2	WARREN	D103	HYDRO	0116 321	
3	WARREN	D103	HYDRO	0116 335	0202
4	WARREN	D103	HYDRO	0116 338	040 <u>3</u>
5	WARREN	D103	HYDRO	0116 415	<u>0201</u>
6	WARREN	D103	HYDRO	0116 417	0302
7	WARREN	D103	HYDRO	0116 420	0202
8	WARREN	D103	HYDRO	0116 421	
9	WARREN	D103	HYDRO	0116 422	0201
10	WARREN	D103	HYDRO	0116 423	
11	WARREN	D103	HYDRO	0116 424	
12	WARREN	D103	HYDRO	0116 425	
13	WARREN	D103	HYDRO	0116 426	
14	WARREN	D103	HYDRO	0116 427	
15	WARREN	D103	HYDRO	0116 428	
16	WARREN	D103	HYDRO	0116 429	
17	WARREN	D103	HYDRO	0116 430	
18	WARREN	D103	HYDRO	0116 431	
19	WARREN	D103	HYDRO	0116 432	
20	WARREN	D103	HYDRO	0116 433	
21	WARREN	D103	HYDRO	0116 434	
22	WARREN	D103	HYDRO	0116 435	
23	WARREN	D103	HYDRO	0116 436	
24	WARREN	D103	HYDRO	0116 437	
25	<u>WARREN</u>	D103	HYDRO	0116 438	
26	WARREN	D103	HYDRO	0116 571	
27	WARREN	D103	HYDRO	· · · · · · · · · · · · · · · · · · ·	
					

1	WARREN	D104	OAKLAND			
2	WARREN	D105	COLLET			
3	WARREN	D106	WARREN EAST MIDDLE SCH			
4	WARREN	D107	MOTLEY			
5	WARREN	D107	MOTLEY	0115	201	
6	WARREN	D107	MOTLEY	0115	202	
7	WARREN	D107	MOTLEY	0115	203	
8	WARREN	D107	MOTLEY	0115	204	
9	WARREN	D107	MOTLEY	0115	205	
10	WARREN	D107	MOTLEY	0115	206	
11	WARREN	D107	MOTLEY	0115	207	
12	WARREN	D107	MOTLEY	0115	208	
13	WARREN	D107	MOTLEY	0115_	209	
14	WARREN	D107	MOTLEY	0115	210	
15	WARREN	D107	MOTLEY	0115	211	
16	WARREN	D107	MOTLEY	0115	212	
17	WARREN	D107	MOTLEY	0115	213	0201
18	WARREN	D107	MOTLEY	0115	214	
19	WARREN	D107	MOTLEY	0115	<u> 215</u>	
20	WARREN	D107	MOTLEY	0115	216	
21	WARREN	D107	MOTLEY	0115	<u> 217</u>	
22	WARREN	D107	MOTLEY	0115	218	
23	WARREN	D107	MOTLEY	0115	219	0201
24	WARREN	D107	MOTLEY	0115	220	
25	WARREN	D107	MOTLEY	0115	221	0202
26	WARREN	D107	MOTLEY	0115	224	0202
27	WARREN	D107	MOTLEY	0115	225	
	-					

1	WARREN	D107	MOTLEY	0115 226	0202
2	WARREN	D107	MOTLEY	0115 227	0201
3	WARREN	D107	MOTLEY	0115 228	
4	WARREN	D107	MOTLEY	0115 229	
5	WARREN	D107	MOTLEY	0115 230	
6	WARREN	D107	MOTLEY	0115 231	0201
7	WARREN	D107	MOTLEY	0115 301	0202
8	WARREN	D107	MOTLEY	0115 302	
9	WARREN	D107	MOTLEY	0115 303	
10	WARREN	D107	MOTLEY	0115 304	
11	WARREN	D107	MOTLEY	0115 323	
12	WARREN	D107	MOTLEY	0115324	
13	WARREN	D107	MOTLEY	0115 325	
14	WARREN	D107	MOTLEY	0115 326	
15	WARREN	D107	MOTLEY	0115 327	
16	WARREN	D107	MOTLEY	0115 328	
17	WARREN	D107	MOTLEY	0115 329	
18	WARREN	D107	MOTLEY	0115 330	
19	WARREN	D107	MOTLEY	0115 331	
20	WARREN	D107	MOTLEY	0115 332	
21	WARREN	D107	MOTLEY	0115 333	
22	WARREN	D107	MOTLEY	0115 334	
23	WARREN	D107	MOTLEY	0115 335	
24	WARREN	D107	MOTLEY	01I5 336	
25	WARREN	D107	MOTLEY	0115 337	
26	WARREN	D107	MOTLEY	0115 338	
27	WARREN	•	MOTLEY		
	** ***	VIII 0.573.675		T 111 CL 1: CT	

Filed

96 RS BR 1359

1	WARREN	D107	MOTLEY	0115 340
2	WARREN	D107	MOTLEY	0115 341
3	WARREN	D107	MOTLEY	0115 342
4	WARREN	D107	MOTLEY	0115 345
5	WARREN	D107	MOTLEY	0115 352
6	WARREN	D107	MOTLEY	0115 353
7	WARREN	D107	MOTLEY	0115 354
8	WARREN	D107	MOTLEY	0115 355
9	WARREN	D107	MOTLEY	0115 356
10	WARREN	D107	MOTLEY	0115 357
11	WARREN	D107	MOTLEY	0115 358
12	WARREN	D107	MOTLEY	0115 359
13	WARREN	D108	MT. VICTOR I	
14	WARREN	D108	MT. VICTOR I	0114 101B
15	WARREN	D108	MT. VICTOR I	0114 301B
16	WARREN	D108	MT. VICTOR I	0114 401
17	WARREN	D108	MT. VICTOR I	0114 402
18	WARREN	D108	MT. VICTOR I	0114 403
19	WARREN	D108	MT. VICTOR I	0114 404
20	WARREN	D108	MT. VICTOR I	0114 405
21	WARREN	D108	MT. VICTOR I	0114 406
22	WARREN	D108	MT. VICTOR I	0114 407
23	WARREN	D108	MT. VICTOR I	0114 408
24	WARREN	D108	MT. VICTOR I	0114 409
25	WARREN	D108	MT. VICTOR I	0114 410
26	WARREN	D108	MT. VICTOR I	0114 411
27	WARREN	D108	MT. VICTOR L	0114 412B

1	WARREN	D108	MT. VICTOR I	0]]4 4]3B
2	WARREN	D108	MT. VICTOR I	0114 414
3	WARREN	D108	MT. VICTOR I	0114 417
4	WARREN	D108	MT. VICTOR I	0114 418
5	WARREN	D108	MT. VICTOR I	0114 419
6	WARREN	D108	MT. VICTOR I	0115 301 02 <u>01</u>
7	WARREN	D108	MT. VICTOR 1	0115 305
8	WARREN	D108	MT. VICTOR I	0115 306
9	WARREN	D108	MT. VICTOR I	0115 307
10	WARREN	D108	MT. VICTOR I	0115 308
11	WARREN	D108	MT. VICTOR I	0115 309
12	WARREN	D108	MT. VICTOR I	0115 310
13	WARREN	D108	MT. VICTOR I	0115 311
14	WARREN	D108	MT. VICTOR I	0115 312
15	WARREN	D108	MT. VICTOR I	0115 313
16	WARREN	D108	MT. VICTOR I	0115 314
17	WARREN	D108	MT. VICTOR I	0115 315
18	WARREN	D108	MT. VICTOR I	0115 316
19	WARREN	D108	MT. VICTOR I	0115 317
20	WARREN	D108	MT. VICTOR I	0115 318
21	WARREN	D108	MT. VICTOR I	0115 319
22	WARREN	D108	MT. VICTOR I	0115 320
23	WARREN	D108	MT. YICTOR I	0115 321
24	WARREN	D108	MT. VICTOR I	0115 322
25	WARREN	D109	ALVATON	
26	WARREN	D109	ALVATON	0108 422
27	WARREN	D109	ALVATON	0115 213 0202

Filed

1	WARREN	D109	ALVATON	0115 219	0202
2	WARREN	D109	ALVATON	0115 221	0201
3	WARREN	D109	ALVATON	0115 222	
4	WARREN	D109	ALVATON	0115 223	
5	WARREN	D109	ALVATON	0115 224	0201
6	WARREN	D109	ALVATON	0115 226	0201
7	WARREN	D109	ALVATON	0115 227	0202
8	WARREN	D109	ALVATON	0115 231	0202
9	WARREN	D109	ALVATON	0115 233	
10	WARREN	D111	NORTHGATE		
11	WARREN	E101	<u>DELAFIELD I</u>		
12	WARREN	E102	SANDHILL		
13	WARREN	E103	RICHARDSVILLE		
14	WARREN	E104	DAVENPORT		
15	WARREN	E105	RIVERSIDE		
16	WARREN	E106	PLUM SPRINGS I		
17	WARREN	E107	CEDAR GROVE I		
18	WARREN	E108	CEDAR GROVE II		
19	WARREN	E109	PLUM SPRINGS II		
20	WARREN	F102	PLANO		
21	WARREN	F102	PLANO	0108 312	0202
22	WARREN	F102	PLANO	0108 313	
23	WARREN	F102	PLANO	0108 314	0201
24	WARREN	F102	PLANO	0108 409	0201
25	WARREN	F102	PLANO	0108 415	0302
26	WARREN	F102	PLANO	0108 416	0202
27	WARREN	F102	PLANO	0108 420	0202
			D 1/0 -5290	8,48	

22-CI-00047

96 RS BR 1359

1	<u>WARREN</u>	F102	PLANO	0108 421	
2	WARREN	F102	PLANO	0108 426	0201
3	WARREN	F102	PLANO	0108 427	
4	WARREN	F102	PLANO	0108 428	
5	WARREN	F102	PLANO	0108 429	
6	WARREN	F102	PLANO	0108 430	
7	WARREN	F102	PLANO	0108 431	
8	WARREN	F102	PLANO	0108 432	
9	WARREN	F102	PLANO	0108 499	
10	WARREN	F102	PLANO	0108 499	
11	WARREN	F103	<u>BROWNING</u>		
12	WARREN	F104	ROCKFIELD		
13	WARREN	F104	ROCKFIELD	0110 503B	
14	WARREN	F104	ROCKFIELD	0111 118B	
15	<u>WARREN</u>	F104	ROCKFIELD	0111 119	
16	WARREN	F104	ROCKFIELD	0111 120	
17	WARREN	F104	ROCKFIELD	0111 121	
18	WARREN	F104	ROCKFIELD	0111 122	
19	WARREN	F104	ROCKFIELD	0111 129	
20	WARREN	F104	ROCKFIELD	0111 130	
21	WARREN	F104	ROCKFIELD	0111 131	
22	WARREN	F104	ROCKFIELD	0111 134	
23	WARREN	F104	ROCKFIELD	0111 135	
24	WARREN	F104	ROCKFIELD	0111 202	0302
25	WARREN	F104	ROCKFIELD	0111 203	_
26	WARREN	F104	ROCKFIELD	0111 204	
27	WARREN	F104	ROCKFIELD	0111 205	

1	WARREN	F104	ROCKFIELD	0111	206B	
2	WARREN	F104	ROCKFIELD	0111	207B	0201
3	WARREN	F104	ROCKFIELD	0111	208	
4	WARREN	F104	ROCKFIELD	0111	209	
5	WARREN	F104	ROCKFIELD	0111	210	
6	WARREN	F104	ROCKFIELD	0111	211	
7	WARREN	F104	ROCKFIELD	0111	212	0202
8	WARREN	F104	ROCKFIELD	0111	217	0202
9	WARREN	F104	ROCKFIELD	0111	218	
10	WARREN	F104	ROCKFIELD	0111	<u> 301</u>	
11	WARREN	F104	ROCKFIELD	0111_	302	
12	WARREN	F104	ROCKFIELD	0111	<u> 303</u>	
13	WARREN	F104	ROCKFIELD	0111	<u> 304</u>	
14	WARREN	F104	ROCKFIELD	0111	<u> 305</u>	
15	WARREN	F104	ROCKFIELD	0111	<u> 306</u>	
16	WARREN	F104	ROCKFIELD	0111	307	
17	WARREN	F104	ROCKFIELD	0111	308	
18	WARREN	F104	ROCKFIELD	0111	309	
19	WARREN	F104	ROCKFIELD	0111	310	0201
20	WARREN	F104	ROCKFIELD	0118	573	0202
21	WARREN	F104	ROCKFIELD	0118	574	0201
22	WARREN	F104	ROCKFIELD	0118	575	0202
23	WARREN	F104	ROCKFIELD	0118	578	0202
24	WARREN	F104	ROCKFIELD	0118	579	
25	WARREN	F104	ROCKFIELD	0118	_580	
26	WARREN	F104	ROCKFIELD	0118	<u>581</u>	
27	WARREN	F104_	ROCKFIELD	0118	582	

- 1	
1	
4	of 000530
	ic
	è
	Č
1	C
- 1	4
1	
. 4	000237
	0
	Ċ
	\subseteq
- 6	9
-1	
-1	-AR11-F136RF2C58FF
- E	<u>~</u>
	ic
	C
	5
- 2	ш
-1	ď
1	S
- 8	c
-	쥬
	п
	$\overline{}$
_	×
-1	ä
	7
н	g
- %	0
	Ā
	Ľ
	6
-0	N
-1	LG
1	2
-(C
-	5
	1
	7
6	ď
-1	48A67362-5797-4699-
- 1	

EXH: 000165 of 000384

1	WARREN	F104	ROCKFIELD	0118 583
2	WARREN	F104	ROCKFIELD	0118 584
3	WARREN	F104	ROCKFIELD	0118 585
4	WARREN	F104	ROCKFIELD	0118 586
5	WARREN	F104	ROCKFIELD	0118 587
6	WARREN	F104	ROCKFIELD	0119 104
7	WARREN	F104	ROCKFIELD	0119 105
8	WARREN	F104	ROCKFIELD	0119 106
9	WARREN	F104	ROCKFIELD	0119 107
10	WARREN	F104	ROCKFIELD	0119 108
11	WARREN	F105	RICHPOND	
12	WARREN	F105	RICHPOND	0108 302 0201
13	WARREN	F105	RICHPOND	0108 303B 0201
14	WARREN	F105	RICHPOND	0108304B
15	WARREN	F105	RICHPOND	0108 30 <u>5</u>
16	WARREN	F105	RICHPOND	0108 306
17	WARREN	F105	RICHPOND	0108 307
18	WARREN	F105	RICHPOND	0108 308
19	WARREN	F105	RICHPOND	0108 309
20	WARREN	F105	RICHPOND	0108 310
21	WARREN	F105	RICHPOND	0111 212 0201
22	WARREN	F105	RICHPOND	0111 21 <u>3</u>
23	WARREN	F105	RICHPOND	0111 214
24	WARREN	F105	RICHPOND	0111 215
25	WARREN	F105	RICHPOND	0111 216
26	WARREN	F105	RICHPOND	0111 217 0201
27	WARREN	F105	RICHPOND	0111 219

22-CI-00047

1	WARREN	F105	RICHPOND	0111 220	
2	WARREN	F105	RICHPOND	0]]] 22]	
3	WARREN	F105	RICHPOND	0111 310	0202
4	WARREN	F105	RICHPOND	0111 311	
5	WARREN	F105	RICHPOND	0111312	
6	WARREN	F105	RICHPOND	0111 313	
7	WARREN	F105	RICHPOND	0111 314	
8	WARREN	F105	RICHPOND	0119 201	0201
9	WARREN	F105	RICHPOND	0119 202	
10	WARREN	F105	RICHPOND	0119 203	
11	WARREN	F105	RICHPOND	0119 204	
12	WARREN	F105	RICHPOND	0119 205	
13	WARREN	F105	RICHPOND	0119 206	
14	WARREN	F105	RICHPOND	0119 209	
15	WARREN	F105	RICHPOND	0119 213	0201
16	WARREN	F106	WATTS MILL I		
17	WARREN	F106	WATTS MILL I	0108 302	0202
18	WARREN	F106	WATTS MILL I	0108 303B	0202
19	WARREN	F106	WATTS MILL I	0108 311	
20	WARREN	F106	WATTS MILL I	0108 312	0201
21	WARREN	F106	WATTS MILL I	0108 314	0202
22	WARREN	F106	WATTS MILL I	0108 315	
23	WARREN	F106	WATTS MILL I	0108 415	0301
24	WARREN	F106	WATTS MILL I	0108 416	0201
25	WARREN	F106	WATTS MILL I	0119 201	0202
26	WARREN	F106	WATTS MILL I	0119 213	0202
27	WARREN	F107	HADLEY I		

22-CI-00047

1	WARREN F109 MT. VICTOR II					
2	WARREN F109 MT. VICTOR II 0108 401					
3	WARREN F109 MT. VICTOR II 0108 402B					
4	WARREN F109 MT. VICTOR II 0108 408B					
5	WARREN F109 MT. VICTOR II 0108 409D 0202					
6	WARREN F109 MT. VICTOR II 0108 410					
7	WARREN F109 MT. VICTOR II 0108 415 0303					
8	WARREN F109 MT. VICTOR II 0108 417B					
5	WARREN F169 MT. VICTOR II 0108 418					
10	WARREN F109 MT. VICTOR II 0108 419					
11	WARREN F109 MT. VICTOR II 0108 420 0201					
12	WARREN F109 MT. VICTOR II 0108 423					
13	WARREN F109 MT. VICTOR II 0108 424					
14	WARREN F109 MT. VICTOR II 0108 425					
15	WARREN F109 MT. VICTOR II 0108 426 0202					
16	WARREN FIII HADLEY II					
17	SECTION 21. KRS 5.221 IS REPEALED AND REENACTED TO READ A	S				
18	FOLLOWS:					
19	The Twenty-first Representative District shall consist of the following territory:					
20	CENSUS					
21	COUNTY PREC SECT NAME TRACT BLCK SECT					
22	EDMONSON					
23	<u>GREEN</u>					
24	HART					
25	SECTION 22. KRS 5.222 IS REPEALED AND REENACTED TO READ A	S				
26	FOLLOWS:					
27	The Twenty-second Representative District shall consist of the following territory:					


---CENSUS---

•					
2	COUNTY	PREC SECT	NAME	TRACT	BLCK SECT
3	<u>CLINTON</u>				
4	CUMBERLAND				
5	<u>METCALFE</u>				
6	<u>MONROE</u>				
7	SECTION	23. KRS 5.2	23 IS REPEALED AN	D REENACTE	ED TO READ AS
8	FOLLOWS:				
9	The Twenty-this	rd Representati	ve District shall consist	of the followin	<u>territory:</u>
10				4.40	CENSUS
11	COUNTY	PREC SECT	NAME	TRACT	BLCK SECT
12	BARREN				
13	WARREN				
14	WARREN	D101	SMITHS GROVE		
15	WARREN	D101	SMITHS GROVE	0116	<u>132B</u>
16	WARREN	D101	SMITHS GROVE	0116	133
17	WARREN	D101	SMITHS GROVE	0116	134
18	WARREN	D101	SMITHS GROVE	0116	<u>135</u>
19	WARREN	D101	SMITHS GROVE	0116	<u>136B</u>
20	WARREN	D101	SMITHS GROVE	0116	201
21	WARREN	D101	SMITHS GROVE	0116	202
22	WARREN	D101	SMITHS GROVE	0116	203
23	WARREN	D101	SMITHS GROVE	0116	204
24	WARREN	D101	SMITHS GROVE	0116	205
25	WARREN	D101	SMITHS GROVE	0116	206
26	WARREN	D101	SMITHS GROVE	0116	207
27	WARREN	D101	SMITHS GROVE	0116	208
			Page 166 of 382		

05/16/2022

1	WARREN	D101	SMITHS GROVE	0116 214R
2	WARREN	D101	SMITHS GROVE	0116 215
3	WARREN	D101	SMITHS GROVE	0116 216
4	WARREN	D101	SMITHS GROVE	0116 217
5	WARREN	D101	SMITHS GROVE	0116 218
6	WARREN	D101	SMITHS GROVE	0116 219
7	WARREN	D101	SMITHS GROVE	0116 220
8	WARREN	D101	SMITHS GROVE	0116 221
9	WARREN	D101	SMITHS GROVE	0116 222
10	WARREN	D101	SMITHS GROVE	0116 223B
11	WARREN	D101	SMITHS GROVE	0116 501
12	WARREN	D101	SMITHS GROVE	0116 502
13	WARREN	D101	SMITHS GROVE	0116 503
14	WARREN	D101	SMITHS GROVE	0116 504
15	WARREN	D101	SMITHS GROVE	0116 505
16	WARREN	D101	SMITHS GROVE	0116 506
17	WARREN	D101	SMITHS GROVE	0116 507
18	WARREN	D101	SMITHS GROVE	0116 508
19	WARREN	D101	SMITHS GROVE	0116 509
20	WARREN	D101	SMITHS GROVE	0116 510
21	WARREN	D181	SMITHS GROVE	0116 511C
22	WARREN	D101	SMITHS GROVE	0116 512
23	WARREN	D101	SMITHS GROVE	0116 513
24	WARREN	D101	SMITHS GROVE	0116 514
25	WARREN	D101	SMITHS GROVE	0116 51 <u>5</u>
26	WARREN	D101	SMITHS GROVE	0116 516
27	WARREN	D101	SMITHS GROVE	0116 517

22-CI-00047



05/16/2022

96 RS BR 1359

1	WARREN	D103	HYDRO	0116 532	<u>0202</u>
2	WARREN	D103	HYDRO	0116 533	0201
3	WARREN	D103	HYDRO	0116 542	
4	WARREN	D103	HYDRO	0116 543	
5	WARREN	D103	HYDRO	0116 544	
6	WARREN	D103	HYDRO	0116 545	
7	WARREN	D103	HYDRO	0116 546	
8	WARREN	D103	<u>HYDRO</u>	0116 547	
9	WARREN	D103	HYDRO	0116 548	
10	WARREN	D103	<u>HYDRO</u>	0116 549	
11	WARREN	D103	HYDRO	0116 550	
12	WARREN	D103	HYDRO	0116 551	
13	WARREN	D103	HYDRO	0116 552	
14	WARREN	D103	HYDRO	0116 553	
15	WARREN	D103	HYDRO	0116 554	
16	WARREN	D103	HYDRO	0116 555	
17	WARREN	D103	HYDRO	0116 556	
18	WARREN	D103	HYDRO	0116 557	
19	WARREN	D103	<u>HYDRO</u>	0116 558	
20	WARREN	D103	HYDRO	0116 559	
21	WARREN	D103	HYDRO	0116 560	
22	WARREN	D103	HYDRO	0116 561	
23	WARREN	D103	HYDRO	0116 562	
24	WARREN	D103	HYDRO	0116 563	
25	WARREN	D103	HYDRO	0116 564	
26	WARREN	D103	HYDRO	0116 565	
27	WARREN	D103	HYDRO	0116 566	

1	WARREN D103 HYDRO	0116 567
2	WARREN DIO3 HYDRO	0116 568
3	WARREN D103 HYDRO	0116 569
4	WARREN D103 HYDRO	0116 570
5	SECTION 24. KRS 5.224 IS REPEAL	ED AND REENACTED TO READ AS
6	FOLLOWS:	
7	The Twenty-fourth Representative District shall	l consist of the following territory:
8		CENSUS
9	COUNTY PREC SECT NAME	TRACT BLCK SECT
10	LARUE	
11	<u>MARION</u>	
12	<u>WASHINGTON</u>	
13	SECTION 25. KRS 5.225 IS REPEAL	ED AND REENACTED TO READ AS
14	FOLLOWS:	
14 15	FOLLOWS: The Twenty-fifth Representative District shall of	consist of the following territory:
_	All All	consist of the following territory:CENSUS
15	All All	
15 16	The Twenty-fifth Representative District shall o	CENSUS
15 16 17	The Twenty-fifth Representative District shall of the County PREC SECT NAME.	CENSUS
15 16 17 18	The Twenty-fifth Representative District shall of the County PREC SECT NAME BRECKINRIDGE	CENSUS TRACT BLCK SECT
15 16 17 18	The Twenty-fifth Representative District shall of the County PREC SECT NAME BRECKINRIDGE GRAYSON	CENSUS TRACT BLCK SECT
15 16 17 18 19 20	The Twenty-fifth Representative District shall of COUNTY PREC. SECT. NAME. BRECKINRIDGE GRAYSON SECTION 26. KRS 5.226 IS REPEAL.	TRACT BLCK SECT ED AND REENACTED TO READ AS
15 16 17 18 19 20 21	The Twenty-fifth Representative District shall a COUNTY PREC SECT NAME BRECKINRIDGE GRAYSON SECTION 26. KRS 5.226 IS REPEAL FOLLOWS:	TRACT BLCK SECT ED AND REENACTED TO READ AS
15 16 17 18 19 20 21 22	The Twenty-fifth Representative District shall a COUNTY PREC SECT NAME BRECKINRIDGE GRAYSON SECTION 26. KRS 5.226 IS REPEAL FOLLOWS:	TRACT BLCK SECT ED AND REENACTED TO READ AS consist of the following territory:
15 16 17 18 19 20 21 22 23	The Twenty-fifth Representative District shall of COUNTY PREC SECT NAME. BRECKINRIDGE GRAYSON SECTION 26. KRS 5.226 IS REPEAL FOLLOWS: The Twenty-sixth Representative District shall	TRACT BLCK SECT ED AND REENACTED TO READ AS consist of the following territory:
15 16 17 18 19 20 21 22 23 24	The Twenty-fifth Representative District shall of COUNTY PREC SECT NAME BRECKINRIDGE GRAYSON SECTION 26. KRS 5.226 IS REPEAL FOLLOWS: The Twenty-sixth Representative District shall COUNTY PREC SECT NAME	TRACT BLCK SECT ED AND REENACTED TO READ AS consist of the following territory:
15 16 17 18 19 20 21 22 23 24 25	The Twenty-fifth Representative District shall of COUNTY PREC. SECT. NAME. BRECKINRIDGE GRAYSON SECTION 26. KRS 5.226 IS REPEAL FOLLOWS: The Twenty-sixth Representative District shall COUNTY PREC. SECT. NAME. HARDIN	TRACT BLCK SECT ED AND REENACTED TO READ AS consist of the following territory:CENSUS TRACT BLCK SECT

1	HARDIN	X031	FORT KNOX MILITARY RES.
2	<u>HARDIN</u>	X032	FORT KNOX MILITARY RES.
3	HARDIN	X033	FORT KNOX MILITARY RES.
4	HARDIN	X045	FORT KNOX MILITARY RES.
5	<u>HARDIN</u>	X046	FORT KNOX MILITARY RES.
6	HARDIN	X047	FORT KNOX MILITARY RES
7	<u>HARDIN</u>	X048	FORT KNOX MILITARY RES.
8	HARDIN	X049	FORT KNOX MILITARY RES.
9	HARDIN	X050	FORT KNOX MILITARY RES.
10	HARDIN	X051	FORT KNOX MILITARY RES.
11	HARDIN	X052	FORT KNOX MILITARY RES.
12	HARDIN	X053	FORT KNOX MILITARY RES.
13	HARDIN	X054	FORT KNOX MILITARY RES.
14	HARDIN	X056	FORT KNOX MILITARY RES.
15	HARDIN	X057	FORT KNOX MILITARY RES.
16	HARDIN	X058	FORT KNOX MILITARY RES.
17	HARDIN	X059	FORT KNOX MILITARY RES.
18	HARDIN	X060	FORT KNOX MILITARY RES.
19	HARDIN	X073	FORT KNOX MILITARY RES.
20	HARDIN	X074	FORT KNOX MILITARY RES.
21	HARDIN	X875	FORT KNOX MILITARY RES.
22	HARDIN	X076	FORT KNOX MILITARY RES.
23	HARDIN	X077	FORT KNOX MILITARY RES.
24	HARDIN	X078	FORT KNOX MILITARY RES.
25	HARDIN	X079	FORT KNOX MILITARY RES.
26	HARDIN	X080	FORT KNOX MILITARY RES.
27			FORT KNOX MILITARY RES

Amy Feldman, Franklin Circuit Clerk

,		1	
(ò	Ċ	
1	2		
1	è		
(
٠	;		
	•		
1	١		
	5		

1	HARDIN	X082	FORT KNOX MILITARY RES.
2	<u>HARDIN</u>	X083	FORT KNOX MILITARY RES.
3	HARDIN	X084	FORT KNOX MILITARY RES.
4	HARDIN	_X090	FORT KNOX MILITARY RES.
5	<u>HARDIN</u>	X091	FORT KNOX MILITARY RES.
6	<u>HARDIN</u>	X092	FORT KNOX MILITARY RES.
7	HARDIN	X093	FORT KNOX MILITARY RES.
8	HARDIN	X094	FORT KNOX MILITARY RES.
9	HARDIN	X095	FORT KNOX MILITARY RES.
10	HARDIN	X096	FORT KNOX MILITARY RES.
11	<u>HARDIN</u>	X097	FORT KNOX MILITARY RES.
12	HARDIN	X098	FORT KNOX MILITARY RES.
13	HARDIN	X099	FORT KNOX MILITARY RES.
14	HARDIN	X100	FORT KNOX MILITARY RES.
15	HARDIN	X101	FORT KNOX MILITARY RES.
16	HARDIN	X102	FORT KNOX MILITARY RES.
17	HARDIN	X103	FORT KNOX MILITARY RES.
18	HARDIN	X104	FORT KNOX MILITARY RES.
19	HARDIN	X105	FORT KNOX MILITARY RES.
20	HARDIN	X106	FORT KNOX MILITARY RES.
21	HARDIN	<u> </u>	FORT KNOX MILITARY RES.
22	HARDIN	X108	FORT KNOX MILITARY RES.
23	HARDIN	X109	FORT KNOX MILITARY RES.
24	HARDIN	X110	FORT KNOX MILITARY RES.
25	HARDIN	XIII	FORT KNOX MILITARY RES.
26	HARDIN	X112	FORT KNOX MILITARY RES.
27	<u>HARDIN</u>	X113	FORT KNOX MILITARY RES.

1	HARDIN.	X114	FORT KNOX MILITARY RES.

- 2 HARDIN X115 FORT KNOX MILITARY RES.
- 3 **HARDIN** X116 <u>FORT KNOX MILITARY RES.</u>
- 4 HARDIN X117 FORT KNOX MILITARY RES.
- 5 **MEADE**
- SECTION 27. KRS 5.227 IS REPEALED AND REENACTED TO READ AS 6
- **FOLLOWS:** 7
- 8 The Twenty-seventh Representative District shall consist of the following territory:
- 9
- COUNTY PREC SECT NAME TRACT BLCK SECT 10
- **HARDIN** 11
- C101 **EASTVIEW** 12 HARDIN
- C103 **MEETING CREEK** 13 **HARDIN**
- 14 HARDIN C106 HOWEVALLY
- C107 **VERTREES** 15 HARDIN
- HARDIN D102 RINEYVILLE 16
- E101 17 **HARDIN** <u>VINE GROVE WEST</u>
- E102 **VINE GROVE EAST** 18 **HARDIN**
- E103 RADCLIFF S.W. 19 **HARDIN**
- 20 HARDIN E104 0201
- **YATES** 21 **HARDIN** E104 0202
- F101 RADCLIFF NORTH 22 HARDIN
- 23 HARDIN F102 RADCLIFF WEST
- 24 **HARDIN** F103 RADCLIFF N.W.
- 25 HARDIN F104 0201 RADCLIFF EAST
- F104 0202 RADCLIFF EAST 26 HARDIN
- 27 HARDIN G101 RADCLIFF SOUTH

Filed

48A67362-5797-4699-AB11-E136BF2C53FF: 000247 of 000530

Amy Feldman, Franklin Circuit Clerk

1	HARDIN	G102	RADCLIFF S.E.
2	HARDIN	G103 0401	LONGVIEW
3	HARDIN	G103 0402	<u>LONGVIEW</u>
4	HARDIN	G103 0403	LONGVIEW
5	HARDIN	G103 0404	LONGVIEW
6	HARDIN	X001	FORT KNOX MILITARY RES.
7	<u>HARDIN</u>	X002	FORT KNOX MILITARY RES.
8	<u>HARDIN</u>	X003	FORT KNOX MILITARY RES.
9	HARDIN	X004	FORT KNOX MILITARY RES.
10	HARDIN	X005	FORT KNOX MILITARY RES.
11	HARDIN	X006	FORT KNOX MILITARY RES.
12	HARDIN	X007	FORT KNOX MILITARY RES.
13	HARDIN	X008	FORT KNOX MILITARY RES.
14	HARDIN	X009	FORT KNOX MILITARY RES.
15	HARDIN	X010	FORT KNOX MILITARY RES.
16	<u>HARDIN</u>	X011	FORT KNOX MILITARY RES.
17	HARDIN	X012	FORT KNOX MILITARY RES.
18	<u>HARDIN</u>	X013	FORT KNOX MILITARY RES.
19	HARDIN	X014	FORT KNOX MILITARY RES.
20	HARDIN	X015	FORT KNOX MILITARY RES.
21	<u>HARDIN</u>	X016	FORT KNOX MILITARY RES.
22	HARDIN	X017	FORT KNOX MILITARY RES.
23	<u>HARDIN</u>	X020	FORT KNOX MILITARY RES.
24	HARDIN	X022	FORT KNOX MILITARY RES.
25	HARDIN	X023	FORT KNOX MILITARY RES.
26	HARDIN	X024	FORT KNOX MILITARY RES.
27	HARDIN	X025	FORT KNOX MILITARY RES.

1	HARDIN	X026	FORT KNOX MILITARY RES.
2	HARDIN	X027	FORT KNOX MILITARY RES.
3	HARDIN	X028	FORT KNOX MILITARY RES.
4	HARDIN	X029	FORT KNOX MILITARY RES.
5	HARDIN	X034	FORT KNOX MILITARY RES.
6	HARDIN	X035	FORT KNOX MILITARY RES.
7	HARDIN	X036	FORT KNOX MILITARY RES.
8	HARDIN	X037	FORT KNOX MILITARY RES.
9	HARDIN	X038	FORT KNOX MILITARY RES.
10	HARDIN	X039	FORT KNOX MILITARY RES.
11	HARDIN	X040	FORT KNOX MILITARY RES.
12	HARDIN	X041	FORT KNOX MILITARY RES.
13	HARDIN	X042	FORT KNOX MILITARY RES.
14	HARDIN	X043	FORT KNOX MILITARY RES.
15	HARDIN	X044	FORT KNOX MILITARY RES.
16	HARDIN	X055	FORT KNOX MILITARY RES.
17	HARDIN	X061	FORT KNOX MILITARY RES.
18	HARDIN	X062	FORT KNOX MILITARY RES.
19	HARDIN	X063	FORT KNOX MILITARY RES.
20	HARDIN	X064	FORT KNOX MILITARY RES.
21	<u>HARDIN</u>	X065	FORT KNOX MILITARY RES.
22	HARDIN	X066	FORT KNOX MILITARY RES.
23	HARDIN	X067	FORT KNOX MILITARY RES.
24	<u>HARDIN</u>	X068	FORT KNOX MILITARY RES.
25	HARDIN	X069	FORT KNOX MILITARY RES.
26	HARDIN	X070	FORT KNOX MILITARY RES.
27	HARDIN	X071	FORT KNOX MILITARY RES.

1	HARDIN	X072	FORT KNOX MILITARY	RES.	
2	HARDIN	X085	FORT KNOX MILITARY	RES.	
3	HARDIN	X086	FORT KNOX MILITARY	RES.	
4	HARDIN	X087	FORT KNOX MILITARY	RES.	
5	HARDIN	X088	FORT KNOX MILITARY	RES.	
6	HARDIN	X089	FORT KNOX MILITARY	RES.	
7	SECTION	N 28. KRS	5.228 IS REPEALED AN	D REENACTED TO READ AS	
8	FOLLOWS:				
9	The Twenty-eig	ghth Represei	ntative District shall consis	t of the following territory:	
10				CENSUS	
11	COUNTY	PREC SE	CT_NAME	TRACT BLCK SECT	
12	<u>HARDIN</u>				
13	HARDIN	A101	VALLEY CREEK		
14	HARDIN	A102	E-TOWN EAST		
15	HARDIN	A103	E-TOWN WEST		
16	<u>HA</u> RDIN	A105	MEMORIAL		
17	HARDIN	A106	CHELF		
18	<u>HARDIN</u>	B101	GLENDALE		
19	HARDIN	B102	SONORA		
20	UAPDIN	R103	SOUTH DIXIE		

HARDIN B103 20 **UPTON HARDIN** B104 21

<u>HARDIN</u> 22 LONG GROVE <u>HARDIN</u> C102 23

B105

WHITE MILLS HARDIN C104 24

C105 CECLLIA **HARDIN** 25

D101 0201 <u>HELM</u> 26 HARDIN

D101 0202 HELM 27 HARDIN

VANMETER

Filed

_				
1	HARDIN	D103	HELMWOOD HGTS.	
2	HARDIN	D104	<u>FREEMAN</u>	
3	HARDIN	D105	<u>HIGHLANDS</u>	
4	HARDIN	D106	_OAKLAWN	
5	HARDIN	H101	COLESBURG	
6	HARDIN	H102	TUNNEL HILL	
7	HARDIN	H103	CITY PARK	
8	HARDIN	H104	<u>MANTLE</u>	
9	HARDIN	H105	CENTRAL	
10	HARDIN	H107	E-TOWN NORTH	
11	HARDIN	H108	LINCOLN TRAIL	
12	SECTION	29. KRS 5.2	229 IS REPEALED AND RE	ENACTED TO READ AS
13	FOLLOWS:			
14	The Twenty-nint	h Representati	ive District shall consist of the	following territory
		-		TOWN WEEK THAT IT
15		•		CENSUS
15 16	COUNTY	PREC SECT	·	
	COUNTY JEFFERSON	-	·	CENSUS
16		-	·	CENSUS
16 17	<u>IEFFERSON</u>	PREC SECT	_NAME	CENSUS
16 17 18	<u>IEFFERSON</u> <u>IEFFERSON</u>	PREC SECT	NAME PRECINCT 117 29 DISTRICT PRECINCT 119 29 DISTRICT	CENSUS
16 17 18 19 20	JEFFERSON JEFFERSON	PREC SECT BUI7 BUI9	NAME PRECINCT 117 29 DISTRICT PRECINCT 119 29 DISTRICT PRECINCT 120 29 DISTRICT	CENSUS
16 17 18 19 20 21	JEFFERSON JEFFERSON JEFFERSON JEFFERSON	PREC SECT B117 B119 B120 B121	PRECINCT 117 29 DISTRICT PRECINCT 119 29 DISTRICT PRECINCT 120 29 DISTRICT PRECINCT 121 29 DISTRICT	CENSUS
16 17 18 19 20 21	JEFFERSON JEFFERSON JEFFERSON JEFFERSON JEFFERSON	PREC SECT B117 B119 B120 B121 C119	PRECINCT 117 29 DISTRICT PRECINCT 119 29 DISTRICT PRECINCT 120 29 DISTRICT PRECINCT 121 29 DISTRICT PRECINCT 121 29 DISTRICT PRECINCT 119 30 DISTRICT	CENSUS
16 17 18 19 20 21 22 23	JEFFERSON JEFFERSON JEFFERSON JEFFERSON JEFFERSON JEFFERSON	PREC SECT B117 B119 B120 B121 C119 C120	PRECINCT 117 29 DISTRICT PRECINCT 119 29 DISTRICT PRECINCT 120 29 DISTRICT PRECINCT 121 29 DISTRICT PRECINCT 119 30 DISTRICT PRECINCT 119 30 DISTRICT	CENSUS TRACT BLCK SECT
16 17 18 19 20 21 22 23 24	JEFFERSON JEFFERSON JEFFERSON JEFFERSON JEFFERSON JEFFERSON JEFFERSON JEFFERSON	PREC SECT B117 B119 B120 B121 C119 C120 C120	PRECINCT 117 29 DISTRICT PRECINCT 119 29 DISTRICT PRECINCT 120 29 DISTRICT PRECINCT 121 29 DISTRICT PRECINCT 119 30 DISTRICT PRECINCT 120 30 DISTRICT PRECINCT 120 30 DISTRICT	TRACT BLCK SECT
16 17 18 19 20 21 22 23 24 25	JEFFERSON JEFFERSON JEFFERSON JEFFERSON JEFFERSON JEFFERSON JEFFERSON JEFFERSON JEFFERSON	B117 B119 B120 B121 C119 C120 C120	PRECINCT 117 29 DISTRICT PRECINCT 119 29 DISTRICT PRECINCT 120 29 DISTRICT PRECINCT 121 29 DISTRICT PRECINCT 121 29 DISTRICT PRECINCT 119 30 DISTRICT PRECINCT 120 30 DISTRICT PRECINCT 120 30 DISTRICT PRECINCT 120 30 DISTRICT	CENSUS TRACT_BLCK_SECT 011703_101 011703_106
16 17 18 19 20 21 22 23 24	JEFFERSON JEFFERSON JEFFERSON JEFFERSON JEFFERSON JEFFERSON JEFFERSON JEFFERSON	PREC SECT B117 B119 B120 B121 C119 C120 C120	PRECINCT 117 29 DISTRICT PRECINCT 119 29 DISTRICT PRECINCT 120 29 DISTRICT PRECINCT 121 29 DISTRICT PRECINCT 119 30 DISTRICT PRECINCT 120 30 DISTRICT PRECINCT 120 30 DISTRICT	TRACT BLCK SECT

1	<u>IEFFERSON</u>	C120	PRECINCT 120 30 DISTRICT 011703 206
2	<u>JEFFERSON</u>	C120	PRECINCT 120 30 DISTRICT 011703 207
3	IEFFERSON	C120	PRECINCT 120 30 DISTRICT 011703 212
4	<u>JEFFERSON</u>	1126	PRECINCT 126 37 DISTRICT
5	<u>JEFFERSON</u>	1126	PRECINCT 126 37 DISTRICT 012003 302 0202
6	<u>IEFFERSON</u>	1126	PRECINCT 126 37 DISTRICT 012003 309
7	JEFFERSON	J123	PRECINCT 123 38 DISTRICT
8	<u>JEFFERSON</u>	J123	PRECINCT 123 38 DISTRICT 012003 216
9	<u>JEFFERSON</u>	J123	PRECINCT 123 38 DISTRICT 012003 217
10	JEFFERSON	J123	PRECINCT 123 38 DISTRICT 012003 218
11	<u>IEFFERSON</u>	J123	PRECINCT 123 38 DISTRICT 012003 219
12	<u>JEFFERSON</u>	J123	PRECINCT 123 38 DISTRICT 012003 220
13	<u>JEFFERSON</u>	J123	PRECINCT 123 38 DISTRICT 012003 302 0201
14	<u>JEFFERSON</u>	J124	PRECINCT 124 38 DISTRICT
15	<u>IEFFERSON</u>	P102	PRECINCT 102 45 DISTRICT
16	<u> JEFFERSON</u>	P102	PRECINCT 102 45 DISTRICT 011904 101
17	JEFFERSON	P102	PRECINCT 102 45 DISTRICT 011904 102
18	JEFFERSON	P102	PRECINCT 102 45 DISTRICT 011904 103
19	<u> JEFFERSON</u>	P102	PRECINCT 102 45 DISTRICT 011904 104
20	<u>IEFFERSON</u>	P102	PRECINCT 102 45 DISTRICT 011904 105
21	JEFFERSON	P102	PRECINCT 102 45 DISTRICT 011904 106
22	JEFFERSON	P102	PRECINCT 102 45 DISTRICT 011904 107
23	JEFFERSON	P102	PRECINCT 102 45 DISTRICT 011904 108
24	JEFFERSON	P102	PRECINCT 102 45 DISTRICT 011904 109
25	JEFFERSON	P102	PRECINCT 102 45 DISTRICT 011904 110
26	JEFFERSON	P102	PRECINCT 102 45 DISTRICT 011904 113
	JEFFERSON	P102	PRECINCT 102 45 DISTRICT 011904 114
27	<u> JEFFERSUN</u>	1102	

1	<u>IEFFERSON</u>	P102	PRECINCT 102 45 DISTRICT 011904 116
2	<u>JEFFERSON</u>	P102	PRECINCT 102 45 DISTRICT 011904 117
3	<u>JEFFERSON</u>	P102	PRECINCT 102 45 DISTRICT 011904 118
4	<u>JEFFERSON</u>	P102	PRECINCT 102 45 DISTRICT 011904 119
5	<u>JEFFERSON</u>	P102	PRECINCT 102 45 DISTRICT 011904 121
6	<u>JEFFERSON</u>	P103	PRECINCT 103 45 DISTRICT
7	<u>JEFFERSON</u>	P103	PRECINCT 103 45 DISTRICT 011905 201
8	<u>IEFFERSON</u>	P103	PRECINCT 103 45 DISTRICT 011905 202
9	<u> JEFFERSON</u>	P103	PRECINCT 103 45 DISTRICT 011905 209
10	JEFFERSON	P103	PRECINCT 103 45 DISTRICT 011905 210
11	<u> JEFFERSON</u>	P103	PRECINCT 103 45 DISTRICT 011905 211
12	<u> JEFFERSON</u>	P103	PRECINCT 103 45 DISTRICT 011905 212
13	<u>JEFFERSON</u>	P103	PRECINCT 103 45 DISTRICT 011905 213
14	JEFFERSON	P103	PRECINCT 103 45 DISTRICT 011905 215
15	<u>IEFFERSON</u>	P103	PRECINCT 103 45 DISTRICT 011905 216
16	<u>IEFFERSON</u>	P103	PRECINCT 103 45 DISTRICT 011905 217
17	IEFFERSON	P103	PRECINCT 103 45 DISTRICT 011905 218
18	<u>JEFFERSON</u>	P103	PRECINCT 103 45 DISTRICT 011905 219
19	<u> JEFFERSON</u>	P103	PRECINCT 103 45 DISTRICT 011905 220
20	IEFFERSON	P103	PRECINCT 103 45 DISTRICT 011905 221
21	JEFFERSON	P103	PRECINCT 103 45 DISTRICT 011905 222
22	JEFFERSON	P103	PRECINCT 103 45 DISTRICT 011905 223
23	<u>IEFFERSON</u>	P103	PRECINCT 103 45 DISTRICT 011905 224
24	<u>IEFFERSON</u>	P106	PRECINCT 106 45 DISTRICT
25	<u>IEFFERSON</u>	P106	PRECINCT 106 45 DISTRICT 011901 101A
26	<u> JEFFERSON</u>	P106	PRECINCT 106 45 DISTRICT 011901 104
27	IEFFERSON	P107	PRECINCT 107 45 DISTRICT

1	<u>JEFFERSON</u>	P107	PRECINCT 107 45 DISTRICT 011901 105
2	<u>JEFFERSON</u>	P107	PRECINCT 107 45 DISTRICT 011901 106
3	<u>JEFFERSON</u>	P107	PRECINCT 107 45 DISTRICT 011901 107
4	<u>JEF FERSON</u>	P107	PRECINCT 107 45 DISTRICT 011901 108A
5	<u>JEF FERSON</u>	P107	PRECINCT 107 45 DISTRICT 011901 108B
6	JEFFERSON	P107	PRECINCT 107 45 DISTRICT 011901 109
7	<u>JEFFERSON</u>	P107	PRECINCT 107 45 DISTRICT 011901 110A
8	JEFFERSON	P107	PRECINCT 107 45 DISTRICT 011901 110C
9	<u>JEFFERSON</u>	P107	PRECINCT 107 45 DISTRICT 011901 110D
10	<u>JEFFERSON</u>	P107	PRECINCT 107 45 DISTRICT 011901 112
11	<u>JEFFERSON</u>	P107	PRECINCT 107 45 DISTRICT 011901 113
12	<u>JEFFERSON</u>	P107	PRECINCT 107 45 DISTRICT 011901 114
13	<u>JEFFERSON</u>	P107	PRECINCT 107 45 DISTRICT 011901 115
14	<u> JEFFERSON</u>	P107	PRECINCT 107 45 DISTRICT 011901 117
15	<u> JEFFERSON</u>	P107	PRECINCT 107 45 DISTRICT 012001 901
16	<u>JEFFERSON</u>	P107	PRECINCT 107 45 DISTRICT 012001 902
17	<u>JEFFERSON</u>	P108	PRECINCT 108 45 DISTRICT
18	JEFFERSON	P108	PRECINCT 108 45 DISTRICT 011905 305
19	<u> JEFFERSON</u>	P108	PRECINCT 108 45 DISTRICT 011905 306
20	<u>IEFFERSON</u>	P108	PRECINCT 108 45 DISTRICT 011905 307
21	<u>IEFFERSON</u>	P108	PRECINCT 108 45 DISTRICT 011905 328
22	<u>IEFFERSON</u>	P108	PRECINCT 108 45 DISTRICT 011905 331
23	<u> JEFFERSON</u>	P109	PRECINCT 109 45 DISTRICT
24	<i>IEFFERSON</i>	P110	PRECINCT 110 45 DISTRICT
25	JEFFERSON	P110	PRECINCT 110 45 DISTRICT 012001 915
26	JEFFERSON	P110	PRECINCT 110 45 DISTRICT 012001 916
-	JEFFERSON	P110	
27	JEFFERSUN	1114	

96 RS BR 1359

1	<u>IEFFERSON</u>	P110	PRECINCT 110 45 DISTRICT 012001 919A
2	<u> JEFFERSON</u>	P110	PRECINCT 110 45 DISTRICT 012001 919B
3	<u>JEFFERSON</u>	PIIO	PRECINCT 110 45 DISTRICT 012001 919C
4	<u>JEFFERSON</u>	P110	PRECINCT 110 45 DISTRICT 012001 919D
5	<u>IEFFERSON</u>	P110	PRECINCT 110 45 DISTRICT 012001 920
6	<u>IEFFERSON</u>	P110	PRECINCT 110 45 DISTRICT 012001 921A
7	<u>IEFFERSON</u>	P110	PRECINCT 110 45 DISTRICT 012001 921B
8	<u>IEFFERSON</u>	P110	PRECINCT 110 45 DISTRICT 012001 921C
9	<u>IEFFERSON</u>	P110	PRECINCT 110 45 DISTRICT 012001 922A
10	<u>IEFFERSON</u>	P110	PRECINCT 110 45 DISTRICT 012001 922B
11	<u>IEFFERSON</u>	P110	PRECINCT 110 45 DISTRICT 012001 922C
12	<u> JEFFERSON</u>	P110	PRECINCT 110 45 DISTRICT 012001 923
13	<u>JEFFERSON</u>	P110	PRECINCT 110 45 DISTRICT 012003 307
14	<u> JEFFERSON</u>	P110	PRECINCT 110 45 DISTRICT 012003 308
15	<u> JEFFERSON</u>	P110	PRECINCT 110 45 DISTRICT 012003 310
16	<u>JEFFERSON</u>	P110	PRECINCT 110 45 DISTRICT 012003 311
17	<u>JEFFERSON</u>	P110	PRECINCT 110 45 DISTRICT 012003 312
18	<u>JEFFERSON</u>	P110	PRECINCT 110 45 DISTRICT 012003 313
19	<u>JEFFERSON</u>	PIIO	PRECINCT 110 45 DISTRICT 012003 399
20	<u> JEFFERSON</u>	P111	PRECINCT 111 45 DISTRICT
21	<u>JEFFERSON</u>	<u> </u>	PRECINCT 111 45 DISTRICT 012001 903
22	JEFFERSON	PIII	PRECINCT 111 45 DISTRICT 012001 904
23	<u>IEFFERSON</u>	PIII	PRECINCT 111 45 DISTRICT 012001 905
24	<u>JEFFERSON</u>	P111	PRECINCT 111 45 DISTRICT 012001 906
25	<u>JEFFERSON</u>	P111	PRECINCT 111 45 DISTRICT 012001 908 0202
26	<u>JEFFERSON</u>	PIII	PRECINCT 111 45 DISTRICT 012001 909
27	<u>JEFFERSON</u>	P111	PRECINCT 111 45 DISTRICT 012001 910

05/16/2022

1	<u>JEFFERSON</u>	P111	PRECINCT 111 45 DISTRICT 012001 911 0201
2	<u>JEFFERSON</u>		PRECINCT 111 45 DISTRICT 012001 912
3	<u>JEFFERSON</u>	PIII	PRECINCT 111 45 DISTRICT 012001 913
4	<u> JEFFERSON</u>	P111	PRECINCT 111 45 DISTRICT 012001 914
5	<u>JEFFERSON</u>	P111	PRECINCT 111 45 DISTRICT 012001 917
6	<u>JEFFERSON</u>	PIII	PRECINCT 111 45 DISTRICT 012001 918 0202
7	<u> JEFFERSON</u>	P111	PRECINCT 111 45 DISTRICT 012001 925
8	<u>JEFFERSON</u>	<u> </u>	PRECINCT 111 45 DISTRICT 012001 926
9	<u>IEFFERSON</u>	P111	PRECINCT 111 45 DISTRICT 012001 927
10	<u>JEFFERSON</u>	P111	PRECINCT 111 45 DISTRICT 012001 999
11	<u>IEFFERSON</u>	P111	PRECINCT 111 45 DISTRICT 012001 999
12	<u>IEFFERSON</u>	P112	PRECINCT 112 45 DISTRICT
13	<u>IEFFERSON</u>	P113	PRECINCT 113 45 DISTRICT
14	<u>IEFFERSON</u>	P114	PRECINCT 114 45 DISTRICT
15	<u>JEFFERSON</u>	<u>P115</u>	PRECINCT 115 45 DISTRICT
16	<u>IEFFERSON</u>	P116	PRECINCT 116 45 DISTRICT
17	<u>IEFFERSON</u>	Q106	PRECINCT 106 46 DISTRICT
18	<u>JEFFERSON</u>	Q110	PRECINCT 110 46 DISTRICT
19	JEFFERSON	0120	PRECINCT 120 46 DISTRICT
20	<u>JEFFERSON</u>	0120	PRECINCT 120 46 DISTRICT 011703 210
21	<u>JEFFERSON</u>	0120	PRECINCT 120 46 DISTRICT 011703 211
22	<u>IEFFERSON</u>	0120	PRECINCT 120 46 DISTRICT 011703 311
23	<u>IEFFERSON</u>	<u> </u>	PRECINCT 120 46 DISTRICT 011703 401
24	<u> JEFFERSON</u>	0120	PRECINCT 120 46 DISTRICT 011703 402
25	<u> JEFFERSON</u>	0120	PRECINCT 120 46 DISTRICT 011703 403
26	<u>IEFFERSON</u>	0120	PRECINCT 120 46 DISTRICT 011703 405
27	<u> JEFFERSON</u>	0120	PRECINCT 120 46 DISTRICT 011703 410

48A67362-5797-4699-AB11-E136BF2C53FF: 000257 of 000530

EXH: 000185 of 000384

1	<u>IEFFERSON</u>	Q120	PRECINCT 120 46 DISTRICT	<u>011703 411</u>
2	<u>IEFFERSON</u>	Q120	PRECINCT 120 46 DISTRICT	011703 412
3	<u>JEFFERSON</u>	Q120	PRECINCT 120 46 DISTRICT	<u>011703 413</u>
4	<u>JEFFERSON</u>	Q120	PRECINCT 120 46 DISTRICT	011703 418
5	<u>JEFFERSON</u>	Q120	PRECINCT 120 46 DISTRICT	011703 419
6	<u>JEFFERSON</u>	<u>Q</u> 120	PRECINCT 120 46 DISTRICT	<u>011703 420</u>
7	<u>JEFFERSON</u>	Q120	PRECINCT 120 46 DISTRICT	011703 421
8	<u>IEFFERSON</u>	<u>0120</u>	PRECINCT 120 46 DISTRICT	011703 422
9	<u>IEFFERSON</u>	<u>Q120</u>	PRECINCT 120 46 DISTRICT	011703 499
10	<u>JEFFERSON</u>	0120	PRECINCT 120 46 DISTRICT	011703 499
11	SECTION :	30. KRS 5.2	30 IS REPEALED AND RE	ENACTED TO READ AS
12	FOLLOWS:			
13	The Thirtieth Re	presentative D	istrict shall consist of the foll	owing territory:
14				···CENSUS
14 15	COUNTY	PREC SECT	NAME	CENSUS TRACT_BLCKSECT
	COUNTY JEFFERSON	PREC SECT	NAME	
15		PREC SECT	NAME PRECINCT 101 30 DISTRICT	
15 16	<u>IEFFERSON</u>			
15 16 17	<u>JEFFERSON</u> <u>JEFFERSON</u>	C101	PRECINCT 101 30 DISTRICT	
15 16 17 18	JEFFERSON JEFFERSON	C101	PRECINCT 101 30 DISTRICT PRECINCT 102 30 DISTRICT	
15 16 17 18 19	IEFFERSON IEFFERSON IEFFERSON	C101 C102 C103	PRECINCT 101 30 DISTRICT PRECINCT 102 30 DISTRICT PRECINCT 103 30 DISTRICT	
15 16 17 18 19 20	JEFFERSON JEFFERSON JEFFERSON JEFFERSON	C101 C102 C103 C104	PRECINCT 101 30 DISTRICT PRECINCT 102 30 DISTRICT PRECINCT 103 30 DISTRICT PRECINCT 104 30 DISTRICT	
15 16 17 18 19 20 21	IEFFERSON JEFFERSON JEFFERSON JEFFERSON JEFFERSON	C101 C102 C103 C104 C105	PRECINCT 101 30 DISTRICT PRECINCT 102 30 DISTRICT PRECINCT 103 30 DISTRICT PRECINCT 104 30 DISTRICT PRECINCT 105 30 DISTRICT	
15 16 17 18 19 20 21 22	IEFFERSON IEFFERSON IEFFERSON IEFFERSON IEFFERSON IEFFERSON	C101 C102 C103 C104 C105	PRECINCT 101 30 DISTRICT PRECINCT 102 30 DISTRICT PRECINCT 103 30 DISTRICT PRECINCT 104 30 DISTRICT PRECINCT 105 30 DISTRICT PRECINCT 106 30 DISTRICT	
15 16 17 18 19 20 21 22 23	JEFFERSON JEFFERSON JEFFERSON JEFFERSON JEFFERSON JEFFERSON JEFFERSON	C101 C102 C103 C104 C105 C106 C108	PRECINCT 101 30 DISTRICT PRECINCT 102 30 DISTRICT PRECINCT 103 30 DISTRICT PRECINCT 104 30 DISTRICT PRECINCT 105 30 DISTRICT PRECINCT 106 30 DISTRICT PRECINCT 106 30 DISTRICT	
15 16 17 18 19 20 21 22 23 24	IEFFERSON JEFFERSON JEFFERSON JEFFERSON JEFFERSON JEFFERSON JEFFERSON JEFFERSON	C101 C102 C103 C104 C105 C106 C108 C109	PRECINCT 101 30 DISTRICT PRECINCT 102 30 DISTRICT PRECINCT 103 30 DISTRICT PRECINCT 104 30 DISTRICT PRECINCT 105 30 DISTRICT PRECINCT 106 30 DISTRICT PRECINCT 108 30 DISTRICT PRECINCT 108 30 DISTRICT PRECINCT 109 30 DISTRICT	

1	<u> JEFFERSON</u>	C115	PRECINCT 115 30 DISTRICT	
2	<u>JEFFERSON</u>	E132	PRECINCT 132 32 DISTRICT	
3	<u>IEFFERSON</u>	E134	PRECINCT 134 32 DISTRICT	
4	<u>IEFFERSON</u>	F123	PRECINCT 123 33 DISTRICT	
5	<u>JEFFERSON</u>	F124	PRECINCT 124 33 DISTRICT	
6	<u>IEFFERSON</u>	G127	PRECINCT 127 34 DISTRICT	
7	<u>IEFFERSON</u>	G128	PRECINCT 128 34 DISTRICT	
8	<u>IEFFERSON</u>	G130	PRECINCT 130 34 DISTRICT	
9	<u>IEFFERSON</u>	G132	PRECINCT 132 34 DISTRICT	
10	<u>IEFFERSON</u>	<u>G133</u>	PRECINCT 133 34 DISTRICT	
11	<u>IEFFERSON</u>	<u>G134</u>	PRECINCT 134 34 DISTRICT	
12	<u>JEFFERSON</u>	G136	PRECINCT 136 34 DISTRICT	
13	<u>JEFFERSON</u>	G137	PRECINCT 137 34 DISTRICT	
14	SECTION	N 31. KRS :	5.231 IS REPEALED AND REENA	CTED TO READ AS
			J.251 10 1021 21 22 1 2 1 2 1 2 1 2 1 2 1 2	
15	FOLLOWS:			
15 16			ive District shall consist of the followi	
16		t Representati	ive District shall consist of the followi	ng territory:
16 17	The Thirty-firs	t Representati	ive District shall consist of the followi	ng territory:CENSUS
16 17 18	The Thirty-firs	t Representati	ive District shall consist of the followi	ng territory:CENSUS
16 17 18 19	The Thirty-firs	t Representati	ive District shall consist of the followi	ng territory:CENSUS
16 17 18 19 20 21	The Thirty-firs COUNTY JEFFERSON JEFFERSON	t Representati	ive District shall consist of the following CT NAME TRA PRECINCT 101 31 DISTRICT	ng territory:CENSUS CT_BLCK_SECT
16 17 18 19 20 21 22	COUNTY JEFFERSON JEFFERSON JEFFERSON JEFFERSON	PREC SEC	ive District shall consist of the following CT NAME TRA PRECINCT 101 31 DISTRICT PRECINCT 102 31 DISTRICT	ng territory:CENSUS CT BLCK SECT
16 17 18 19 20 21 22 23	The Thirty-firs COUNTY JEFFERSON JEFFERSON JEFFERSON JEFFERSON	PREC SEC	TRA PRECINCT 102 31 DISTRICT PRECINCT 102 31 DISTRICT PRECINCT 102 31 DISTRICT PRECINCT 102 31 DISTRICT O106	ing territory:CENSUS CT_BLCK_SECT 6
16 17 18 19 20 21 22 23 24	COUNTY IEFFERSON IEFFERSON IEFFERSON IEFFERSON IEFFERSON IEFFERSON	PREC SECONDO DIO2 DIO2 DIO2 DIO2	ive District shall consist of the following CT NAME PRECINCT 101 31 DISTRICT PRECINCT 102 31 DISTRICT PRECINCT 102 31 DISTRICT PRECINCT 102 31 DISTRICT O100	ing territory:CENSUS CT BLCK SECT 6 106 6 117 6 119
16 17 18 19 20 21 22 23 24 25	COUNTY JEFFERSON JEFFERSON JEFFERSON JEFFERSON JEFFERSON JEFFERSON JEFFERSON	PREC SECTION DIO2 DIO2 DIO2 DIO2 DIO2	TRA PRECINCT 101 31 DISTRICT PRECINCT 102 31 DISTRICT O100 PRECINCT 102 31 DISTRICT O100	ng territory:CENSUS CT BLCK SECT 6 106 6 117 6 119 6 120A
16 17 18 19 20 21 22 23 24	COUNTY IEFFERSON IEFFERSON IEFFERSON IEFFERSON IEFFERSON IEFFERSON	PREC SECTION 10102 D102 D102 D102 D102 D102	PRECINCT 102 31 DISTRICT O100 PRECINCT 102 31 DISTRICT O100 PRECINCT 102 31 DISTRICT O100	ing territory:CENSUS CT BLCK SECT 6 106 6 117 6 119 6 120A 6 120B

Page 184 of 382

22-CI-00047

1	<u>JEFFERSON</u>	D102	PRECINCT 102 31 DISTRICT	0106 127	
2	<u>IEFFERSON</u>	D102	PRECINCT 102 31 DISTRICT	0106 128	
3	<u>JEFFERSON</u>	D102	PRECINCT 102 31 DISTRICT	0106 129	
4	<u> JEFFERSON</u>	D102	PRECINCT 102 31 DISTRICT	0106 130	
5	<u> JEFFERSON</u>	D102	PRECINCT 102 31 DISTRICT	0106 131A	0202
6	<u> JEFFERSON</u>	D102	PRECINCT 102 31 DISTRICT	0106 131B	0201
7	<u>IEFFERSON</u>	D104	PRECINCT 104 31 DISTRICT		
8	<u>IEFFERSON</u>	D105	PRECINCT 105 31 DISTRICT		
9	<u>JEFFERSON</u>	D106	PRECINCT 106 31 DISTRICT		
10	<u>JEFFERSON</u>	D108	PRECINCT 108 31 DISTRICT		
11	<u>JEFFERSON</u>	D109	PRECINCT 109 31 DISTRICT		
12	<u>IEFFERSON</u>	D110	PRECINCT 110 31 DISTRICT		
13	<u>JEFFERSON</u>	D113	PRECINCT 113 31 DISTRICT		
14	<u>JEFFERSON</u>	D114	PRECINCT 114 31 DISTRICT		
15	<u>JEFFERSON</u>	D115	PRECINCT 115 31 DISTRICT		
16	<u> JEFFERSON</u>	D116	PRECINCT 11631 DISTRICT		
17	<u>IEFFERSON</u>	D117	PRECINCT 117 31 DISTRICT		
18	<u> JEFFERSON</u>	D120	PRECINCT 120 31 DISTRICT		
19	<u>IEFFERSON</u>	D121	PRECINCT 121 31 DISTRICT		
20	<u>JEFFERSON</u>	D122	PRECINCT 122 31 DISTRICT		
21	JEFFERSON	D123	PRECINCT 123 31 DISTRICT		
22	JEFFERSON	D124	PRECINCT 124 31 DISTRICT		
23	JEFFERSON	D126	PRECINCT 126 31 DISTRICT		
24	JEFFERSON	D127	PRECINCT 127 31 DISTRICT		
25	JEFFERSON	D128	PRECINCT 128 31 DISTRICT		
26	<u>JEFFERSON</u>	E131	PRECINCT 131 32 DISTRICT		
27	<u>JEFFERSON</u>	E133	PRECINCT 133 32 DISTRICT		

1	<u>IEFFERSON</u>	E135	PRECINCT 135 32 DISTRICT	
2	SECTION	1 32. KRS 5.2	32 IS REPEALED AND RE	ENACTED TO READ AS
3	FOLLOWS:			
4	The Thirty-seco	ond Representati	ive District shall consist of the	e following territory:
5				CENSUS
6	COUNTY	PREC SECT	NAME	TRACT BLCK SECT
7	<u>JEFFERSON</u>			
8	<u>JEFFERSON</u>	D102	PRECINCT 102 31 DISTRICT	
9	<u>IEFFERSON</u>	D102	PRECINCT 102 31 DISTRICT	0106 132A
10	<u>IEFFERSON</u>	D102	PRECINCT 102 31 DISTRICT	0106 132B
11	<u>JEFFERSON</u>	D102	PRECINCT 102 31 DISTRICT	0106 202
12	<u>IEFFERSON</u>	D102	PRECINCT 102 31 DISTRICT	0106 203
13	<u>IEFFERSON</u>	D102	PRECINCT 102 31 DISTRICT	0106 204
14	<u>JEFFERSON</u>	D102	PRECINCT 102 31 DISTRICT	0106 205
15	<u>JEFFERSON</u>	D102	PRECINCT 102 31 DISTRICT	0106 206
16	<u>JEFFERSON</u>	D102	PRECINCT 102 31 DISTRICT	0106 207
17	<u>JEFFERSON</u>	D102	PRECINCT 102 31 DISTRICT	0106 208
18	<u>IEFFERSON</u>	D102	PRECINCT 102 31 DISTRICT	0106 209
19	<u>IEFFERSON</u>	D102	PRECINCT 102 31 DISTRICT	0106 216A
20	<u>IEFFERSON</u>	D102	PRECINCT 102 31 DISTRICT	0106 216B
21	<u>JEFFERSON</u>	D102	PRECINCT 102 31 DISTRICT	0106 217A
22	<u>IEFFERSON</u>	D102	PRECINCT 102 31 DISTRICT	0106 217B
23	<u>JEFFERSON</u>	D102	PRECINCT 102 31 DISTRICT	0106 218A
24	<u>IEFFERSON</u>	D102	PRECINCT 102 31 DISTRICT	0106 218B
25	<u>JEFFERSON</u>	D102	PRECINCT 102 31 DISTRICT	0106 301
26	<u>JEFFERSON</u>	D102	PRECINCT 102 31 DISTRICT	0106 302
27	<u>IEFFERSON</u>	D102	PRECINCT 102 31 DISTRICT	0106 303

Page 186 of 382

1	<u> JEFFERSON</u>	D102	PRECINCT 102 31 DISTRICT	0106	304	0301
2	<u>IEFFERSON</u>	D103	PRECINCT 103 31 DISTRICT			
3	<u>JEFFERSON</u>	E103	PRECINCT 103 32 DISTRICT			
4	<u>IEFFERSON</u>	E104	PRECINCT 104 32 DISTRICT			
5	<u>JEFFERSON</u>	E105	PRECINCT 105 32 DISTRICT			
6	<u> JEFFERSON</u>	E107	PRECINCT 107 32 DISTRICT			
7	<u>IEFFERSON</u>	E110	PRECINCT 110 32 DISTRICT			
8	<u>IEFFERSON</u>	EUI	PRECINCT 111 32 DISTRICT			
9	<u>IEFFERSON</u>	E112	PRECINCT 112 32 DISTRICT			
10	<u>IEFFERSON</u>	E114	PRECINCT 114 32 DISTRICT			
11	<u>JEFFERSON</u>	E115	PRECINCT 115 32 DISTRICT			
12	<u>JEFFERSON</u>	E116	PRECINCT 116 32 DISTRICT			
13	<u>JEFFERSON</u>	E118	PRECINCT 118 32 DISTRICT			
14	<u>JEFFERSON</u>	E119	PRECINCT 119 32 DISTRICT			
15	JEFFERSON	E120	PRECINCT 120 32 DISTRICT			
16	JEFFERSON	E126	PRECINCT 126 32 DISTRICT			
17	JEFFERSON	E130	PRECINCT 130 32 DISTRICT			
18	<u>JEFFERSON</u>	E130	PRECINCT 130 32 DISTRICT	0087	104	0302
19	JEFFERSON	E130	PRECINCT 130 32 DISTRICT	0087	201	0201
20	<u>IEFFERSON</u>	E130	PRECINCT 130 32 DISTRICT	0087	301	0202
21	<u> JEFFERSON</u>	E130	PRECINCT 130 32 DISTRICT	0087	305	0201
22	JEFFERSON	E130	PRECINCT 130 32 DISTRICT	0087	306	
23	JEFFERSON	E130	PRECINCT 130 32 DISTRICT	0087	307A	
24	<u>JEFFERSON</u>	E130	PRECINCT 130 32 DISTRICT	0087	307B	
25	JEFFERSON	E130	PRECINCT 130 32 DISTRICT	0087	_ 308	
26	JEFFERSON	E130	PRECINCT 130 32 DISTRICT	0087		
27	JEFFERSON	E130	PRECINCT 130 32 DISTRICT	-		
~,	THE PERSON	ALJU	A IMPULIATE TOO DE DESTRUCT	V VV /	<u> </u>	

3
4 7
LC
40
_
_
=
-
of OOO
-5
•
0
01
00
Ċ
-
0000
-
_
•
-
-
-
-
3AFF
_
10
-
00
CA
: -
-0.
200
L
_
9,
II F
-
-
rr
-
00
v.
~
CA
136RF
$\overline{}$
ш
- 1
$\overline{}$
-
ž
÷
rr
-
-
◁
469Q_
- 1
~
$\mathbf{-}$
0
\mathbf{v}
10
ų.
_
4
. 7
1.7
0
\mathbf{v}
Di-
57
10
u.
Ŋ
Ö
01
00
~
~
3
73
73
673
673
A6726

1	<u>JEFFERSON</u>	E130	PRECINCT 130 32 DISTRICT	0087	311	
2	<u> JEFFERSON</u>	E130	PRECINCT 130 32 DISTRICT	0087	313A	
3	<u>IEFFERSON</u>	E130	PRECINCT 130 32 DISTRICT	0087	313B	
4	JEFFERSON	E130	PRECINCT 130 32 DISTRICT	0087	408	0202
5	<u>JEFFERSON</u>	E130	PRECINCT 130 32 DISTRICT	0087	410	0202
6	<u>IEFFERSON</u>	E130	PRECINCT 130 32 DISTRICT	0087	412	0201
7	<u>JEFFERSON</u>	E130	PRECINCT 130 32 DISTRICT	0087	413	0301
8	<u>IEFFERSON</u>	E130	PRECINCT 130 32 DISTRICT	0087	413	0303
9	<u> JEFFERSON</u>	E130	PRECINCT 130 32 DISTRICT	0087	415	
10	<u>JEFFERSON</u>	E130	PRECINCT 130 32 DISTRICT	0131	302B	0202
11	<u>JEFFERSON</u>	E130	PRECINCT 130 32 DISTRICT	0131	303 <u>B</u>	
12	<u>IEFFERSON</u>	E138	PRECINCT 138 32 DISTRICT			
13	<u> JEFFERSON</u>	R101	PRECINCT 101 47 DISTRICT			
14	<u>IEFFERSON</u>	R102	PRECINCT 102 47 DISTRICT			
15	<u>IEFFERSON</u>	R103	PRECINCT 103 47 DISTRICT			
16	<u>JEFFERSON</u>	R104	PRECINCT 104 47 DISTRICT			
17	<u>JEFFERSON</u>	R108	PRECINCT 108 47 DISTRICT			
18	<u>IEFFERSON</u>	R109	PRECINCT 109 47 DISTRICT			
19	<u>IEF FERSON</u>	S104	PRECINCT 104 48 DISTRICT			
20	<u>JEFFERSON</u>	S105	PRECINCT 105 48 DISTRICT			
21	<u>IEFFERSON</u>	S107	PRECINCT 107 48 DISTRICT			
22	<u>JEFFERSON</u>	S108	PRECINCT 108 48 DISTRICT	*		
23	JEFFERSON	S110	PRECINCT 110 48 DISTRICT	500		
24	JEFFERSON	SIII	PRECINCT 111 48 DISTRICT			
25		S112	PRECINCT 112 48 DISTRICT			
26		S113	PRECINCT 113 48 DISTRICT			
27	JEFFERSON		PRECINCT 114 48 DISTRICT			
21	THE BROOK	- JA 14	100 100			

1	<u>JEFFERSON</u>	S115	PRECINCT 115 48 DISTRICT	
2	SECTION	33. KRS	5.233 IS REPEALED AND RE	EENACTED TO READ AS
3	FOLLOWS:			
4	The Thirty-third	i Representa	tive District shall consist of the	following territory:
5				CENSUS
6	COUNTY	PREC SE	CT_NAME	TRACT BLCK SECT
7	<u>IEFFERSON</u>			
8	<u>JEFFERSON</u>	C116	PRECINCT 116 30 DISTRICT	
9	<u>JEFFERSON</u>	C117	PRECINCT 117 30 DISTRICT	
10	<u>JEFFERSON</u>	C118	PRECINCT 118 30 DISTRICT	
11	<u>JEFFERSON</u>	C120	PRECINCT 120 30 DISTRICT	
12	<u>IEFFERSON</u>	C120	PRECINCT 120 30 DISTRICT	011703 201
13	IEFFERSON	C120	PRECINCT 120 30 DISTRICT	011703 202
14	<u>IEFFERSON</u>	C120	PRECINCT 120 30 DISTRICT	011703 203
15	<u> JEFFERSON</u>	C120	PRECINCT 120 30 DISTRICT	011703 204
16	<u> JEFFERSON</u>	C120	PRECINCT 120 30 DISTRICT	<u>011703 208</u>
17	<u>JEFFERSON</u>	C120	PRECINCT 120 30 DISTRICT	011703 209
18	<u> JEFFERSON</u>	D118	PRECINCT 118 31 DISTRICT	
19	<u>JEFFERSON</u>	D125	PRECINCT 125 31 DISTRICT	
20	<u>IEFFERSON</u>	F101	PRECINCT 101 33 DISTRICT	
21	IEFFERSON	F103	PRECINCT 103 33 DISTRICT	
22	<u>IEFFERSON</u>	F106	PRECINCT 106 33 DISTRICT	
23	<u>IEFFERSON</u>	F108	PRECINCT 108 33 DISTRICT	
24	<u>IEFFERSON</u>	F108	PRECINCT 108 33 DISTRICT	010401 106 0202
25	<u>IEFFERSON</u>	F108	PRECINCT 108 33 DISTRICT	010401 124A 0202
26	<u>IEFFERSON</u>	F108	PRECINCT 108 33 DISTRICT	010401 124B
27	<u>IEFFERSON</u>	F108	PRECINCT 108 33 DISTRICT	010401 218

1	<u>IEFFERSON</u>	F108	PRECINCT 108 33 DISTRICT	010401 220
2	<u>IEFFERSON</u>	F108	PRECINCT 108 33 DISTRICT	010401 221A
3	<u>IEFFERSON</u>	F108	PRECINCT 108 33 DISTRICT	010401 221B
4	<u>JEFFERSON</u>	F108	PRECINCT 108 33 DISTRICT	010401 231
5	<u>IEFFERSON</u>	F108	PRECINCT 108 33 DISTRICT	010401 232
6	<u> IEFFERSON</u>	F109	PRECINCT 109 33 DISTRICT	
7	<u>JEFFERSON</u>	F110	PRECINCT 110 33 DISTRICT	
8	<u>IEFFERSON</u>	FIII	PRECINCT 111 33 DISTRICT	
9	<u>JEFFERSON</u>	F112	PRECINCT 112 33 DISTRICT	
10	<u>IEFFERSON</u>	F113	PRECINCT 113 33 DISTRICT	
11	<u>IEFFERSON</u>	F115	PRECINCT 115 33 DISTRICT	
12	<u>IEFFERSON</u>	F116	PRECINCT 116 33 DISTRICT	
13	<u>IEFFERSON</u>	F117	PRECINCT 117 33 DISTRICT	
14	<u>JEFFERSON</u>	F118	PRECINCT 118 33 DISTRICT	
15	<u>JEFFERSON</u>	F119	PRECINCT 119 33 DISTRICT	
16	<u> JEFFERSON</u>	F120	PRECINCT 120 33 DISTRICT	
17	<u>IEFFERSON</u>	F121	PRECINCT 121 33 DISTRICT	
18	<u>JEFFERSON</u>	F122 0201	PRECINCT 122 33 DISTRICT	
19	<u>JEFFERSON</u>	F122 0202	PRECINCT 122 33 DISTRICT	
20	<u>JEFFERSON</u>	F125	PRECINCT 125 33 DISTRICT	
21	<u>JEFFERSON</u>	F126	PRECINCT 126 33 DISTRICT	
22	<u> JEFFERSON</u>	0120	PRECINCT 120 46 DISTRICT	
23	<u> JEFFERSON</u>	0120	PRECINCT 120 46 DISTRICT	011703 414
24	<u>IEFFERSON</u>	Q120	PRECINCT 120 46 DISTRICT	011703 415
25	<u>JEFFERSON</u>	Q120	PRECINCT 120 46 DISTRICT	011703 416
26	<u>IEFFERSON</u>	Q120	PRECINCT 120 46 DISTRICT	011703 417
27	<u>IEFFERSON</u>	Q120	PRECINCT 120 46 DISTRICT	011703 423

1	<u>IEFFERSON</u>	<u>0120</u>	PRECINCT 120 46 DISTRICT	011703 499
---	------------------	-------------	--------------------------	------------

- 2 <u> JEFFERSON</u> 0121 PRECINCT 121 46 DISTRICT
- 3 **IEFFERSON** R116 PRECINCT 116 47 DISTRICT
- 4 **IEFFERSON** R116 PRECINCT 116 47 DISTRICT 010401 103A
- 5 **IEFFERSON** PRECINCT 116 47 DISTRICT 010401 105
- KRS 5.234 IS REPEALED AND REENACTED TO READ AS 6 SECTION 34.
- 7 FOLLOWS:
- 8 The Thirty-fourth Representative District shall consist of the following territory:
- 9 ---CENSUS---
- 10 COUNTY PREC SECT NAME <u>TRACT BLCK SECT</u>

PRECINCT 105 37 DISTRICT

11 **IEFFERSON**

IEFFERSON

16

- 12 **JEFFERSON** H108 PRECINCT 108 35 DISTRICT
- 13 **IEFFERSON** 1101 PRECINCT 101 37 DISTRICT
- 14 **IEFFERSON** 1103 PRECINCT 103 37 DISTRICT
- 15 **IEFFERSON** I104 PRECINCT 104 37 DISTRICT

1105

- 17 I106 **IEFFERSON** PRECINCT 106 37 DISTRICT
- 18 **IEFFERSON** *I107* <u>PRECINCT 107 37 DISTRICT</u>
- 19 **JEFFERSON** *I108* PRECINCT 108 37 DISTRICT
- 20 **IEFFERSON** 1109 PRECINCT 109 37 DISTRICT
- 21 **JEFFERSON** 1110 <u>PRECINCT 110 37 DISTRICT</u>
- 22 **JEFFERSON** 1111 PRECINCT 111 37 DISTRICT
- 23 PRECINCT 112 37 DISTRICT **JEFFERSON**
- 24 <u> JEFFERSON</u> 1113 <u>PRECINCT 113 37 DISTRICT</u>
- 25 **IEFFERSON** 1114 PRECINCT 114 37 DISTRICT
- 26 **JEFFERSON** 1115 PRECINCT 115 37 DISTRICT
- 27 **JEFFERSON** 1117 PRECINCT 117 37 DISTRICT

05/16/2022

1	<u>IEFFERSON</u>	1119	PRECINCT 119 37 DISTRICT
2	<u>IEFFERSON</u>	1120	PRECINCT 120 37 DISTRICT
3	<u>JEFFERSON</u>	1121	PRECINCT 121 37 DISTRICT
4	<u>JEFFERSON</u>	1122	PRECINCT 122 37 DISTRICT
5	<u>IEFFERSON</u>	1123	PRECINCT 123 37 DISTRICT
6	<u>IEFFERSON</u>	1124	PRECINCT 124 37 DISTRICT
7	<u>IEFFERSON</u>	I125	PRECINCT 125 37 DISTRICT
8	<u>IEFFERSON</u>	1126	PRECINCT 126 37 DISTRICT
9	<u>IEFFERSON</u>	1126	PRECINCT 126 37 DISTRICT 012002 404
10	<u>IEFFERSON</u>	1126	PRECINCT 126 37 DISTRICT 012002 406B
11	<u>IEFFERSON</u>	1126	PRECINCT 126 37 DISTRICT 012002 407
12	<u>JEFFERSON</u>	<u> 1126</u>	PRECINCT 126 37 DISTRICT 012002 408
13	<u> JEFFERSON</u>	J126	PRECINCT 126 37 DISTRICT 012002 409
14	<u>JEFFERSON</u>	1126	PRECINCT 126 37 DISTRICT 012002 414
15	<u>IEFFERSON</u>	1126	PRECINCT 126 37 DISTRICT 012002 415
16	<u>IEFFERSON</u>	1126	PRECINCT 126 37 DISTRICT 012002 416
17	<u> JEFFERSON</u>	1126	PRECINCT 126 37 DISTRICT 012003 304
18	<u> JEFFERSON</u>	1126	PRECINCT 126 37 DISTRICT 012003 305
19	<u> JEFFERSON</u>	1126	PRECINCT 126 37 DISTRICT 012003 306
20	JEFFERSON	1126	PRECINCT 126 37 DISTRICT 012003 399
21	<u>IEFFERSON</u>	<u> 1127 </u>	PRECINCT 127 37 DISTRICT
22	<u> JEFFERSON</u>	J122	PRECINCT 122 38 DISTRICT
23	<u>IEFFERSON</u>	J122	PRECINCT 122 38 DISTRICT 012202 224
24	<u>IEFFERSON</u>	P104	PRECINCT 104 45 DISTRICT
25	<u>IEFFERSON</u>	P105	PRECINCT 105 45 DISTRICT
26	JEFFERSON	P110	PRECINCT 110 45 DISTRICT
27	JEFFERSON	P110	PRECINCT 110 45 DISTRICT 012001 310
		· — — — — — — — — — — — — — — — — — — —	

96 RS BR 1359

1	<u>JEFFERSON</u>	P110	PRECINCT 110 45 DISTRICT	012001 311
2	<u>JEFFERSON</u>	P110	PRECINCT 110 45 DISTRICT	012001 312
3	<u>JEFFERSON</u>	P110	PRECINCT 110 45 DISTRICT	012001 313
4	<u>JEFFERSON</u>	PIII	PRECINCT 111 45 DISTRICT	
5	<u>JEFFERSON</u>	PIII	PRECINCT 111 45 DISTRICT	012001 305
6	<u>JEFFERSON</u>	P111	PRECINCT 111 45 DISTRICT	012001 306
7	JEFFERSON	PIII	PRECINCT 111 45 DISTRICT	012001 307
8	<u>IEFFERSON</u>	P111	PRECINCT 111 45 DISTRICT	012001 308
9	<u> JEFFERSON</u>	PIII	PRECINCT 111 45 DISTRICT	012001 309
10	SECTION	35. KRS 5.2	35 IS REPEALED AND RE	ENACTED TO READ AS
11	FOLLOWS:			
12	The Thirty-fifth	Representative	District shall consist of the 1	following territory:
13				CENSUS
14	COUNTY	PREC SECT	NAME	TRACT BLCK SECT
15	<u>JEFFERSON</u>			
16	JEFFERSON	A105	PRECINCT 105 28 DISTRICT	
17	<u>JEFFERSON</u>	A107	PRECINCT 107 28 DISTRICT	
18	<u>IEFFERSON</u>	A108	PRECINCT 108 28 DISTRICT	
19	<u>JEFFERSON</u>	AIII	PRECINCT 111 28 DISTRICT	
20	<u> JEFFERSON</u>	AIII	PRECINCT 111 28 DISTRICT	012406 105
21	<u>JEFFERSON</u>	Alli	PRECINCT 111 28 DISTRICT	012406 107
22	<u>IEFFERSON</u>	AIII	PRECINCT 111 28 DISTRICT	012406 108
23	<u>JEFFERSON</u>	A111	PRECINCT 111 28 DISTRICT	012406 109
24	<u>JEFFERSON</u>	AIII	PRECINCT 111 28 DISTRICT	012406 110
25	JEFFERSON	AIII	PRECINCT 111 28 DISTRICT	012406 111
26	IEFFERSON	Alli	PRECINCT 111 28 DISTRICT	012406 112
27	<u> JEFFERSON</u>	AIII	PRECINCT 111 28 DISTRICT	012406 113
	- -			

Filed

1	<u>JEFFERSON</u>	AIII	PRECINCT 111 28 DISTRICT 012406 201	
2	<u>JEFFERSON</u>	AIII	PRECINCT 111 28 DISTRICT 012406 202	
3	JEFFERSON	AIII	PRECINCT 111 28 DISTRICT 012406 203	0202
4	<u> JEFFERSON</u>	AIII	PRECINCT 111 28 DISTRICT 012406 204	0202
5	<u> JEFFERSON</u>	AIII	PRECINCT 111 28 DISTRICT 012406 207	0202
6	<u> JEFFERSON</u>	AUI	PRECINCT 111 28 DISTRICT 012406 208	
7	IEFFERSON	A111	PRECINCT 111 28 DISTRICT 012406 209	
8	<u>IEFFERSON</u>	AIII	PRECINCT 111 28 DISTRICT 012406 210	
9	JEFFERSON	A111	PRECINCT 111 28 DISTRICT 012406 211	
10	JEFFERSON	AIII	PRECINCT 111 28 DISTRICT 012406 213	
11	IEFFERSON	Alli	PRECINCT 111 28 DISTRICT 012406 214	
12	<u>JEFFERSON</u>	A113	PRECINCT 113 28 DISTRICT	
13	<u>JEFFERSON</u>	A114	PRECINCT 114 28 DISTRICT	
14	<u>IEFFERSON</u>	A115	PRECINCT 115 28 DISTRICT	
15	<u>JEFFERSON</u>	A117	PRECINCT 117 28 DISTRICT	
16	<u>IEFFERSON</u>	A118	PRECINCT 118 28 DISTRICT	
17	<u>JEFFERSON</u>	A119	PRECINCT 119 28 DISTRICT	
18	<u>IEFFERSON</u>	A120	PRECINCT 120 28 DISTRICT	
19	<u>IEFFERSON</u>	A121	PRECINCT 121 28 DISTRICT	
20	<u>IEFFERSON</u>	A122	PRECINCT 122 28 DISTRICT	
21	<u>IEFFERSON</u>	B110	PRECINCT 110 29 DISTRICT	
22	<u>IEFFERSON</u>	B110	PRECINCT 110 29 DISTRICT 012204 101	
23	<u>JEFFERSON</u>	B110	PRECINCT 110 29 DISTRICT 012204 102	
24	<u>IEFFERSON</u>	_B110	PRECINCT 110 29 DISTRICT 012204 103	0303
25	<u>IEFFERSON</u>	B110	PRECINCT 110 29 DISTRICT 012204 201	0202
26	<u>IEFFERSON</u>	B110	PRECINCT 110 29 DISTRICT 012204 202	
27	<u>IEFFERSON</u>	B110	PRECINCT 110 29 DISTRICT 012204 203	

22-CI-00047

05/16/2022

1	JEFFERSON BI10	PRECINCT 110 29 DISTRICT	012204 204
2	JEFFERSON B110	PRECINCT 110 29 DISTRICT	012204 205
3	JEFFERSON B110	PRECINCT 110 29 DISTRICT	012204 301C 0202
4	JEFFERSON B110	PRECINCT 110 29 DISTRICT	012204 399
5	JEFFERSON BILL	PRECINCT 111 29 DISTRICT	
6	JEFFERSON B112	PRECINCT 112 29 DISTRICT	
7	JEFFERSON B113	PRECINCT 113 29 DISTRICT	
8	JEFFERSON B114	PRECINCT 114 29 DISTRICT	
9	JEFFERSON B115	PRECINCT 115 29 DISTRICT	
10	JEFFERSON B116	PRECINCT 116 29 DISTRICT	
11	JEFFERSON B123	PRECINCT 123 29 DISTRICT	
12	JEFFERSON J125	PRECINCT 125 38 DISTRICT	
13	SECTION 36. KRS	5.236 IS REPEALED AND R	EENACTED TO READ AS
14	FOLLOWS:		
15	The Thirty-sixth Representa	tive District shall consist of the	following territory:
	A TOTAL CONTRACTOR OF THE PARTY	ave Dan ici shati consai oj the	Junowing territory.
16	A COLUMN A C	ure Danki shuu consai oj me	CENSUS
16 17	•	CT NAME	
	•		CENSUS
17	COUNTY PREC SEC		CENSUS
17 18	COUNTY PREC SEC BOYLE GARRARD		CENSUS TRACT BLCK SECT
17 18 19	COUNTY PREC SEC BOYLE GARRARD	CT_NAME	CENSUS TRACT BLCK SECT
17 18 19 20	COUNTY PREC SECONDARY BOYLE GARRARD SECTION 37. KRS FOLLOWS:	CT_NAME	CENSUS TRACT_BLCK_SECT EENACTED TO READ AS
17 18 19 20 21	COUNTY PREC SECONDARY BOYLE GARRARD SECTION 37. KRS FOLLOWS:	CT NAME 5.237 IS REPEALED AND R	CENSUS TRACT_BLCK_SECT EENACTED TO READ AS
17 18 19 20 21 22	COUNTY PREC SECONDARY BOYLE GARRARD SECTION 37. KRS FOLLOWS:	CT NAME 5.237 IS REPEALED AND Repeative District shall consist of the second s	CENSUS TRACT BLCK SECT EENACTED TO READ AS the following territory:
17 18 19 20 21 22 23	COUNTY PREC SECTION 37. KRS FOLLOWS: The Thirty-seventh Represent	CT NAME 5.237 IS REPEALED AND Repeative District shall consist of the second s	TRACT BLCK SECT EENACTED TO READ AS the following territory:
17 18 19 20 21 22 23 24	COUNTY PREC SECONDARY BOYLE GARRARD SECTION 37. KRS FOLLOWS: The Thirty-seventh Representation COUNTY PREC SECONDARY	CT NAME 5.237 IS REPEALED AND Repeative District shall consist of the second s	TRACT BLCK SECT EENACTED TO READ AS the following territory:

1	<u> JEFFERSON</u>	B109	PRECINCT 109 29 DISTRICT
2	<u> JEFFERSON</u>	B110	PRECINCT 110 29 DISTRICT
3	<u>JEFFERSON</u>	B110	PRECINCT 110 29 DISTRICT 0045 301C
4	<u>JEFFERSON</u>	B110	PRECINCT 110 29 DISTRICT 0045 307B 0201
5	<u> JEFFERSON</u>	B110	PRECINCT 110 29 DISTRICT 0045 310B
6	<u>JEFFERSON</u>	B110	PRECINCT 110 29 DISTRICT 012204 301B
7	<u> JEFFERSON</u>	B110	PRECINCT 110 29 DISTRICT 012204 302A
8	<u>IEFFERSON</u>	B110	PRECINCT 110 29 DISTRICT 012204 302B 0202
9	<u> JEFFERSON</u>	B110	PRECINCT 110 29 DISTRICT 012302 101D 0301
10	<u>JEFFERSON</u>	_B110	PRECINCT 110 29 DISTRICT 012302 501
11	<u>IEFFERSON</u>	B110	PRECINCT 110 29 DISTRICT 012302 502
12	<u> JEFFERSON</u>	<u>B110</u>	PRECINCT 110 29 DISTRICT 012302 503
13	<u>IEFFERSON</u>	B110	PRECINCT 110 29 DISTRICT 012302 504
14	<u> JEFFERSON</u>	B110	PRECINCT 110 29 DISTRICT 012302 505
15	<u> JEFFERSON</u>	B110	PRECINCT 110 29 DISTRICT 012302 506
16	<u> JEFFERSON</u>	B110	PRECINCT 110 29 DISTRICT 012302 599
17	<u>IEFFERSON</u>		PRECINCT 102 37 DISTRICT
18	<u>IEFFERSON</u>	J101	PRECINCT 101 38 DISTRICT
19	<u>IEFFERSON</u>		PRECINCT 104 38 DISTRICT
20	<u>JEFFERSON</u>		PRECINCT 105 38 DISTRICT
21	<i>IEFFERSON</i>	J107	PRECINCT 107 38 DISTRICT
22	JEFFERSON	1108	PRECINCT 108 38 DISTRICT
23			PRECINCT 110 38 DISTRICT
24	<i>JEFFERSON</i>		PRECINCT 111 38 DISTRICT
25	IEFFERSON	JJ13	PRECINCT 113 38 DISTRICT
26	JEFFERSON		PRECINCT 114 38 DISTRICT
27	JEFFERSON _		PRECINCT 115 38 DISTRICT
21	JERSEANUR		

48A67362-5797-4699-AB11-E136BF2C53FF: 000271 of 000530

EXH: 000199 of 000384

1	<u>IEFFERSON</u>		PRECINCT 117 38 DISTRICT
2	<u>IEFFERSON</u>		PRECINCT 119 38 DISTRICT
3	<u>JEFFERSON</u>		PRECINCT 120 38 DISTRICT
4	<u>JEFFERSON</u>	J122	PRECINCT 122 38 DISTRICT
5	<u>IEFFERSON</u>	J122	PRECINCT 122 38 DISTRICT 012002 901
6	<u>JEFFERSON</u>	J122	PRECINCT 122 38 DISTRICT 012002 902
7	<u>IEFFERSON</u>	I122	PRECINCT 122 38 DISTRICT 012002 903
8	<u>JEFFERSON</u>	<i>I122</i>	PRECINCT 122 38 DISTRICT 012002 904
9	<u>JEFFERSON</u>		PRECINCT 122 38 DISTRICT 012002 905
10	<u>IEFFERSON</u>	<i>I122</i>	PRECINCT 122 38 DISTRICT 012002 906
11	<u>IEFFERSON</u>	J122	PRECINCT 122 38 DISTRICT 012002 907
12	<u> JEFFERSON</u>	1122	PRECINCT 122 38 DISTRICT 012002 908
13	<u>IEFFERSON</u>	1122	PRECINCT 122 38 DISTRICT 012002 951
14	<u>JEFFERSON</u>	J122	PRECINCT 122 38 DISTRICT 012202 204A 0301
15	<u>JEFFERSON</u>	J122	PRECINCT 122 38 DISTRICT 012202 204A 0303
16	JEFFERSON	J122	PRECINCT 122 38 DISTRICT 012202 204B
17	<u>JEFFERSON</u>	J122	PRECINCT 122 38 DISTRICT 012202 205A
18	JEFFERSON	J122	PRECINCT 122 38 DISTRICT 012202 205B
19	<u> JEFFERSON</u>	J122	PRECINCT 122 38 DISTRICT 012202 206
20	JEFFERSON	J122	PRECINCT 122 38 DISTRICT 012202 207
21	IEFFERSON	J122	PRECINCT 122 38 DISTRICT 012202 208
22	<u> JEFFERSON</u>	J122	PRECINCT 122 38 DISTRICT 012202 210
23	JEFFERSON	J122	PRECINCT 122 38 DISTRICT 012202 211
24	JEFFERSON	J122	PRECINCT 122 38 DISTRICT 012202 213
25	<u>JEFFERSON</u>	J122	PRECINCT 122 38 DISTRICT 012202 214
26	<u>IEFFERSON</u>		PRECINCT 122 38 DISTRICT 012202 215
27	JEFFERSON	J122	PRECINCT 122 38 DISTRICT 012202 216

1	<u>IEFFERSON</u>	J122	PRECINCT 122 38 DISTRICT 012202 218
2	<u>JEFFERSON</u>	J122	PRECINCT 122 38 DISTRICT 012202 219
3	<u>JEFFERSON</u>	J122	PRECINCT 122 38 DISTRICT 012202 220
4	<u>JEFFERSON</u>	J122	PRECINCT 122 38 DISTRICT 012202 221
5	<u>JEFFERSON</u>	J122	PRECINCT 122 38 DISTRICT 012202 222
6	<u>JEFFERSON</u>	J122	PRECINCT 122 38 DISTRICT 012202 223
7	<u>JEFFERSON</u>		PRECINCT 122 38 DISTRICT 012202 225
8	<u>IEFFERSON</u>	<i></i>	PRECINCT 122 38 DISTRICT 012202 226
9	<u>JEFFERSON</u>	J122	PRECINCT 122 38 DISTRICT 012202 227
10	<u>IEFFERSON</u>	<i>J122</i>	PRECINCT 122 38 DISTRICT 012202 228
11	<u>JEFFERSON</u>	J122	PRECINCT 122 38 DISTRICT 012202 901
12	<u>IEFFERSON</u>	J122	PRECINCT 122 38 DISTRICT 012202 902
13	<u>IEFFERSON</u>	J122	PRECINCT 122 38 DISTRICT 012202 903
14	<u>IEFFERSON</u>		PRECINCT 123 38 DISTRICT
15	<u>IEFFERSON</u>	1123	PRECINCT 123 38 DISTRICT 012003 101
16	<u>IEFFERSON</u>	<i></i>	PRECINCT 123 38 DISTRICT 012003 102
17	<u>IEFFERSON</u>	1123	PRECINCT 123 38 DISTRICT 012003 103
18	<u>IEFFERSON</u>	<i>J12</i> 3	PRECINCT 123 38 DISTRICT 012003 104
19	<u>IEFFERSON</u>	J123	PRECINCT 123 38 DISTRICT 012003 105
20	IEFFERSON		PRECINCT 123 38 DISTRICT 012003 106
21	IEFFERSON	J123	PRECINCT 123 38 DISTRICT 012003 107
22	<u>IEFFERSON</u>	J123	PRECINCT 123 38 DISTRICT 012003 108
23	<u>IEFFERSON</u>	J123	PRECINCT 123 38 DISTRICT 012003 109
24	<u>IEFFERSON</u>	J123	PRECINCT 123 38 DISTRICT 012003 110
25	JEFFERSON		PRECINCT 123 38 DISTRICT 012003 111
26	JEFFERSON	J123	PRECINCT 123 38 DISTRICT 012003 112
27	<u>IEFFERSON</u>	1123	PRECINCT 123 38 DISTRICT 012003 113

48A67362-5797-4699-AB11-E136BF2C53FF: 000273 of 000530

EXH: 000201 of 000384

1	<u>JEFFERSON</u>		PRECINCT 123 38 DISTRICT 012003 114
2	<u>IEFFERSON</u>	J123	PRECINCT 123 38 DISTRICT 012003 201
3	<u>IEFFERSON</u>		PRECINCT 123 38 DISTRICT 012003 202
4	<u>JEFFERSON</u>	<u>J123</u>	PRECINCT 123 38 DISTRICT 012003 203
5	<u>IEFFERSON</u>	<u> 1123</u>	PRECINCT 123 38 DISTRICT 012003 204
6	<u> JEFFERSON</u>	<u>.I123</u>	PRECINCT 123 38 DISTRICT 012003 205
7	JEFFERSON		PRECINCT 123 38 DISTRICT 012003 206
8	<u>JEFFERSON</u>	J123	PRECINCT 123 38 DISTRICT 012003 207
9	<u>JEFFERSON</u>		PRECINCT 123 38 DISTRICT 012003 208
10	<u>IEFFERSON</u>	<i>J123</i>	PRECINCT 123 38 DISTRICT 012003 209
11	<u>JEFFERSON</u>	J123	PRECINCT 123 38 DISTRICT 012003 210
12	<u>JEFFERSON</u>	J123	PRECINCT 123 38 DISTRICT 012003 211
13	<u>JEFFERSON</u>	J123	PRECINCT 123 38 DISTRICT 012003 212
14	JEFFERSON	J123	PRECINCT 123 38 DISTRICT 012003 301
15	<u>JEFFERSON</u>	J123	PRECINCT 123 38 DISTRICT 012003 303
16	<u>JEFFERSON</u>	J126	PRECINCT 126 38 DISTRICT
17	<u>JEFFERSON</u>	K118	PRECINCT 118 40 DISTRICT
18	JEFFERSON	K118	PRECINCT 118 40 DISTRICT 004301 613 0201
19	<u>JEFFERSON</u>	K118	PRECINCT 118 40 DISTRICT 004301 618 0201
20	<u>IEFFERSON</u>	K118	PRECINCT 118 40 DISTRICT 004301 619
21	<u>IEFFERSON</u>	K118	PRECINCT 118 40 DISTRICT 004301 620 0201
22	<u>IEFFERSON</u>	K118	PRECINCT 118 40 DISTRICT 004301 699
23	JEFFERSON	K120	PRECINCT 120 40 DISTRICT
24	SECTION	38. KRS	5.238 IS REPEALED AND REENACTED TO READ AS
25	FOLLOWS:		
26	The Thirty-eight	h Represen	tative District shall consist of the following territory:
27			CENSUS

BR135900.100-1459I-00047

~
30
LC
-
•
Ċ
=
00053
-
С
-
4 of
◂
K
17
-
01
=
$\overline{}$
=
7000
٠.
片
17
ш
분
C
10
LC.
4
Ο,
20.53
2,
11
-
~
4
00
v.
00
64
136RE
5
ш
ù
$\overline{}$
4699- AR1
÷
m
-
1
-4
- 1
d
\sim
σ
70
Œ
_
◂
ĸ
17
0
\sim
N-
10
LC
-9,
.,
3.2
CC
-
C
Ď.
17
5
5
Δ6.
2 A 6.7
8467362-5797

•	4		
1	Ć	(
1	ľ		
1			
1	١		
٠	ì		
		١	
1			
i			

1	COUNTY	PREC SEC	T NAME	TRACT	BLCK	SECT
2	<u>IEFFERSON</u>					
3	<u>IEFFERSON</u>	A111	PRECINCT 111 28 DISTRICT			
4	<u>IEFFERSON</u>	AIII	PRECINCT 111 28 DISTRICT	012406	<u> 101</u>	
5	<u>IEFFERSON</u>	AIII	PRECINCT 111 28 DISTRICT	012406	102	
6	<u>IEFFERSON</u>	Alli	PRECINCT 111 28 DISTRICT	012406	<u>103</u>	
7	<u>IEFFERSON</u>	AIII	PRECINCT 111 28 DISTRICT	012406	<u> 104</u>	
8	<u>IEFFERSON</u>	AIII	PRECINCT 111 28 DISTRICT	012406	106	
9	<u>JEFFERSON</u>	B103	PRECINCT 103 29 DISTRICT			
10	<u>JEFFERSON</u>	B106	PRECINCT 106 29 DISTRICT			
11	<u>JEFFERSON</u>	B108	PRECINCT 108 29 DISTRICT			
12	<u>JEFFERSON</u>	H104	PRECINCT 104 35 DISTRICT			
13	JEFFERSON	K103	PRECINCT 103 40 DISTRICT			
14	JEFFERSON	K104	PRECINCT 104 40 DISTRICT			
15	<u>JEFFERSON</u>	K105	PRECINCT 105 40 DISTRICT			
16	<u>JEFFERSON</u>	K107	PRECINCT 107 40 DISTRICT			
17	<u>JEFFERSON</u>	K108	PRECINCT 108 40 DISTRICT			
18	<u>JEFFERSON</u>	K109	PRECINCT 109 40 DISTRICT			
19	JEFFERSON	K110	PRECINCT 110 40 DISTRICT			
20	JEFFERSON	K111	PRECINCT 111 40 DISTRICT			
21	<u>JEFFERSON</u>	K112	PRECINCT 112 40 DISTRICT	40		
22	<u>JEFFERSON</u>	K113	PRECINCT 113 40 DISTRICT			
23	<u>IEFFERSON</u>	K114	PRECINCT 114 40 DISTRICT			
24	<u>IEFFERSON</u>	K116	PRECINCT 116 40 DISTRICT			2
25	<u>JEFFERSON</u>	K117	PRECINCT 117.40 DISTRICT			
26	<u>IEFFERSON</u>	K118	PRECINCT 118 40 DISTRICT			
27	<u>JEFFERSON</u>	K118	PRECINCT 118 40 DISTRICT	0039	508	0201

48A67362-5797-4699-AB11-E136BF2C53FF: 000275 of 000530

1	<u>IEFFERSON</u>	K118	PRECINCT 118 40 DISTRICT	0039 601	
2	<u>IEFFERSON</u>	<u>K118</u>	PRECINCT 118 40 DISTRICT	0039 602	
3	<u>JEFFERSON</u>	K118	PRECINCT 118 40 DISTRICT	004301 502A	
4	<u>JEFFERSON</u>	K118	PRECINCT 118 40 DISTRICT	004301 502B	
5	<u>JEFFERSON</u>	K118	PRECINCT 118 40 DISTRICT	004301 503A	
6	<u>IEFFERSON</u>	K118	PRECINCT 118 40 DISTRICT	004301 503B	
7	<u>JEFFERSON</u>	K118	PRECINCT 118 40 DISTRICT	004301 504A	
8	<u>JEFFERSON</u>	K118	PRECINCT 118 40 DISTRICT	004301 504B	
9	<u>JEFFERSON</u>	K118	PRECINCT 118 40 DISTRICT	004301 505A	
10	<u>JEFFERSON</u>	K118	PRECINCT 118 40 DISTRICT	004301 505B	
11	<u>IEFFERSON</u>	K118	PRECINCT 118 40 DISTRICT	004301 506	
12	JEFFERSON	K118	PRECINCT 118 40 DISTRICT	<u>004301 601</u>	
13	<u>JEFFERSON</u>	K118	PRECINCT 118 40 DISTRICT	004301 602	
14	<u> JEFFERSON</u>	K118	PRECINCT 118 40 DISTRICT	<u>004301 603</u>	
15	<u>JEFFERSON</u>	K118	PRECINCT 118 40 DISTRICT	004301 604	0201
16	<u>JEFFERSON</u>	K118	PRECINCT 118 40 DISTRICT	004301 607	
17	<u> JEFFERSON</u>	K118	PRECINCT 118 40 DISTRICT	004301 608	
18	<u>IEFFERSON</u>	K118	PRECINCT 118 40 DISTRICT	004301 609	
19	<u>JEFFERSON</u>	K118	PRECINCT 118 40 DISTRICT	<u>004301 610</u>	
20	<u>JEFFERSON</u>	K118	PRECINCT 118 40 DISTRICT	004301 611	0201
21	JEFFERSON	K118	PRECINCT 118 40 DISTRICT	<u>004301 612</u>	
22	<u>IEFFERSON</u>	<u>K118</u>	PRECINCT 118 40 DISTRICT	004301 621	
23	<u> JEFFERSON</u>	K118	PRECINCT 118 40 DISTRICT	012603 108A	
24	<u>JEFFERSON</u>	K119	PRECINCT 119 40 DISTRICT		
25	<u>JEFFERSON</u>	K121	PRECINCT 121 40 DISTRICT		
26	<u>JEFFERSON</u>	K122	PRECINCT 122 40 DISTRICT		
27	<u>JEFFERSON</u>	K123	PRECINCT 123 40 DISTRICT		

1	<u>IEFFERSON</u>	K124	PRECINCT 124 40 DISTRICT	
2	<u>IEFFERSON</u>	K125	PRECINCT 125 40 DISTRICT	
3	<u>IEFFERSON</u>	0120	PRECINCT 120 44 DISTRICT	
4	<u>JEFFERSON</u>	0122	PRECINCT 122 44 DISTRICT	
5	SECTION	39. KRS 5	.239 IS REPEALED AND RE	EENACTED TO READ AS
6	FOLLOWS:			
7	The Thirty-nint	h Representat	ive District shall consist of the	following territory:
8				CENSUS
9	COUNTY	PREC SEC	T_NAME	TRACT BLCK SECT
10	<u> JEFFERSON</u>			
11	<u>JEFFERSON</u>	E101	PRECINCT 101 32 DISTRICT	
12	<u> JEFFERSON</u>	E102	PRECINCT 102 32 DISTRICT	
13	<u>IEFFERSON</u>	E108	PRECINCT 108 32 DISTRICT	
14	<u>JEFFERSON</u>	E109	PRECINCT 109 32 DISTRICT	
15	<u>JEFFERSON</u>	E113	PRECINCT 113 32 DISTRICT	
16	<u>IEFFERSON</u>	E121	PRECINCT 121 32 DISTRICT	
17	<u>IEFFERSON</u>	E123	PRECINCT 123 32 DISTRICT	
18	<u>IEFFERSON</u>	E124	PRECINCT 124 32 DISTRICT	
19	<u>IEFFERSON</u>	E125	PRECINCT 125 32 DISTRICT	
20	<u>IEFFERSON</u>	E127	PRECINCT 127 32 DISTRICT	
21	<u>JEFFERSON</u>	E128	PRECINCT 128 32 DISTRICT	
22	<u> JEFFERSON</u>	E129	PRECINCT 129 32 DISTRICT	
23	<u>IEFFERSON</u>	E130	PRECINCT 130 32 DISTRICT	
24	<u>IEFFERSON</u>	E130	PRECINCT 130 32 DISTRICT	0097 104 0202
25	<u>IEFFERSON</u>	E130	PRECINCT 130 32 DISTRICT	0097106
26	<u>IEFFERSON</u>	E130	PRECINCT 130 32 DISTRICT	0097 107
27	<u>IEFFERSON</u>	E130	PRECINCT 130 32 DISTRICT	0097 108

1	IEFFERSON	E130	PRECINCT 130 32 DISTRICT	0097	110
2	<u>JEFFERSON</u>	E130	PRECINCT 130 32 DISTRICT	0097	_111
3	<u>IEFFERSON</u>	E130	PRECINCT 130 32 DISTRICT	0097	112
4	<u>JEFFERSON</u>	E130	PRECINCT 130 32 DISTRICT	0097	<u> 301</u>
5	<u>JEFFERSON</u>	E130	PRECINCT 130 32 DISTRICT	0097	302
6	<u>JEFFERSON</u>	E130	PRECINCT 130 32 DISTRICT	0097	305
7	<u>JEFFERSON</u>	E130	PRECINCT 130 32 DISTRICT	0097	306
8	JEFFERSON	E130	PRECINCT 130 32 DISTRICT	0097	403
9	JEFFERSON	E136	PRECINCT 136 32 DISTRICT		
10	<u>JEFFERSON</u>	G102	PRECINCT 102 34 DISTRICT		
11	<u>JEFFERSON</u>	G102	PRECINCT 102 34 DISTRICT	0081	204
12	<u> JEFFERSON</u>	G102	PRECINCT 102 34 DISTRICT	0081	205
13	<u>IEFFERSON</u>	G102	PRECINCT 102 34 DISTRICT	0081	215
14	<u> JEFFERSON</u>	G102	PRECINCT 102 34 DISTRICT	0081	216
15	<u>IEFFERSON</u>	G102	PRECINCT 102 34 DISTRICT	0081	217
16	<u>JEFFERSON</u>	G102	PRECINCT 102 34 DISTRICT	0087	519
17	<u>JEFFERSON</u>	G103	PRECINCT 103 34 DISTRICT		
18	JEFFERSON	G103	PRECINCT 103 34 DISTRICT	0064	101
19	<u> JEFFERSON</u>	G103	PRECINCT 103 34 DISTRICT	0064	203
20	<u>IEFFERSON</u>	G103	PRECINCT 103 34 DISTRICT	0064	204
21	<u>JEFFERSON</u>	G103	PRECINCT 103 34 DISTRICT	0064	205
22	JEFFERSON	G103	PRECINCT 103 34 DISTRICT	0064	302
23	<u>JEFFERSON</u>	G103	PRECINCT 103 34 DISTRICT	0064	<u> 303</u>
24	<u>JEFFERSON</u>	G103	PRECINCT 103 34 DISTRICT	0064	304
25	<u>JEFFERSON</u>	G103	PRECINCT 103 34 DISTRICT	0064	401
26	<u>JEFFERSON</u>	G103	PRECINCT 103 34 DISTRICT	0064	402
27	<u>JEFFERSON</u>	G103	PRECINCT 103 34 DISTRICT	0064	403

Filed

48A67362-5797-4699-AB11-E136BF2C53FF: 000277 of 000530

Š
2.
Ľ
-2
\sim
2
-
60
7
C
278 of
~
y
-
-
C
-
-
\geq
000
Ц
4
7
-
C
3
Ľ
ã
ج
-
C
ш
Ω
00
C
c.
361
∇
٠.
ш
ц
$\overline{}$
$\overline{}$
-5
à
-
d
O
=
О
10
160
~
7
N
-
570
-
10
LC
п
C
ù
~
5
727
726
672
1672
A672(
C

T C C C C C C C C C C C C C C C C C C C		

•	4	1	Ì
•	٥	C	3
(١	ŕ	1
(ć		١
•	ć		
(Ē		
,	4		
	(
•	ı	c	
i	ē		
i	ī	١	Į
(d		١
(Ē		
(Ē		
		,	
ė		L	
3	þ	4	
Î	Ì		

1	<u>IEFFERSON</u>	G103	PRECINCT 103 34 DISTRICT 0064 405
2	<u> JEFFERSON</u>	G103	PRECINCT 103 34 DISTRICT 0064 406
3	JEFFERSON	G103	PRECINCT 103 34 DISTRICT 0064 407
4	<u> JEFFERSON</u>	G104	PRECINCT 104 34 DISTRICT
5	<u>IEFFERSON</u>	G105	PRECINCT 105 34 DISTRICT
6	<u> JEFFERSON</u>	G106	PRECINCT 106 34 DISTRICT
7	<u> JEFFERSON</u>	G107	PRECINCT 107 34 DISTRICT
8	<u> JEFFERSON</u>	G108	PRECINCT 108 34 DISTRICT
9	<u>JEFFERSON</u>	G109	PRECINCT 109 34 DISTRICT
10	<u> JEFFERSON</u>	G111	PRECINCT 111 34 DISTRICT
11	<u>JEFFERSON</u>	G112	PRECINCT 112 34 DISTRICT
12	JEFFERSON	G116	PRECINCT 116 34 DISTRICT
13	<u> JEFFERSON</u>	G117	PRECINCT 117 34 DISTRICT
14	<u> JEFFERSON</u>	G119	PRECINCT 119 34 DISTRICT
15	<u>JEFFERSON</u>	G120	PRECINCT 120 34 DISTRICT
16	<u>JEFFERSON</u>	G121	PRECINCT 121 34 DISTRICT
17	<u>JEFFERSON</u>	G122	PRECINCT 122 34 DISTRICT
18	<u> JEFFERSON</u>	G123	PRECINCT 123 34 DISTRICT
19	<u>IEFFERSON</u>	G124	PRECINCT 124 34 DISTRICT
20	<u> JEFFERSON</u>	G126	PRECINCT 126 34 DISTRICT
21	<u>IEFFERSON</u>	G129	PRECINCT 129 34 DISTRICT
22	<u>IEFFERSON</u>	L119	PRECINCT 119 41 DISTRICT
23	<u>IEFFERSON</u>	L119	PRECINCT 119 41 DISTRICT 007601 302
24	<u>JEFFERSON</u>	L119	PRECINCT 119 41 DISTRICT 007601 303
25	<u>JEFFERSON</u>	L119	PRECINCT 119 41 DISTRICT 007601 304
26	<u> JEFFERSON</u>	L119	PRECINCT 119 41 DISTRICT 007601 305
27	<u>JEFFERSON</u>	L119	PRECINCT 119 41 DISTRICT 007601 307

48A67362-5797-4699-AB11-E136BF2C53FF: 000279 of 000530

EXH: 000207 of 000384

	0.5/	10	20	22
and a				

1	<u>IEFFERSON</u>	L119	PRECINCT 119 41 DISTRICT	007601 311
2	<u>IEFFERSON</u>	L120	PRECINCT 120 41 DISTRICT	
3	<u>IEFFERSON</u>	L120	PRECINCT 120 41 DISTRICT	007601 201
4	IEFFERSON	L120	PRECINCT 120 41 DISTRICT	007601 301
5	<u>IEFFERSON</u>	L120	PRECINCT 120 41 DISTRICT	007601 306
6	<u>IEFFERSON</u>	L120	PRECINCT 120 41 DISTRICT	007601 308
7	<u>JEFFERSON</u>	L120	PRECINCT 120 41 DISTRICT	007601 309
8	<u>JEFFERSON</u>	L120	PRECINCT 120 41 DISTRICT	007601 310
9	JEFFERSON	L120	PRECINCT 120 41 DISTRICT	007601 312
10	<u> JEFFERSON</u>	L120	PRECINCT 120 41 DISTRICT	007601 313
11	<u>IEFFERSON</u>	L120	PRECINCT 120 41 DISTRICT	007601 314
12	SECTION 4	0. KRS 5.2	40 IS REPEALED AND RE	ENACTED TO READ AS
13	FOLLOWS:			
14	The Fortieth Rep	<u>resentative Di</u>	<u>istrict shall consist of the follo</u>	wing territory:
14 15	The Fortieth Rep	resentative Di	istrict shall consist of the follo	wing territory:CENSUS
	The Fortieth Rep	resentative Di PREC_SECT		-
15				CENSUS
15 16	COUNTY			CENSUS
15 16 17	COUNTY JEFFERSON	PREC SECT	NAME	CENSUS
15 16 17 18	COUNTY JEFFERSON JEFFERSON	PREC SECT	NAME PRECINCT 103 34 DISTRICT	CENSUS TRACT BLCK SECT 0063 201
15 16 17 18 19	COUNTY JEFFERSON JEFFERSON JEFFERSON	PREC SECT G103 G103	NAME PRECINCT 103 34 DISTRICT PRECINCT 103 34 DISTRICT	CENSUS TRACT BLCK SECT 0063 201
15 16 17 18 19 20	COUNTY JEFFERSON JEFFERSON JEFFERSON	PREC SECT G103 G103 G103	NAME PRECINCT 103 34 DISTRICT PRECINCT 103 34 DISTRICT PRECINCT 103 34 DISTRICT	CENSUS TRACT BLCK SECT 0063 201 0064 206
15 16 17 18 19 20 21	COUNTY JEFFERSON JEFFERSON JEFFERSON JEFFERSON	PREC SECT G103 G103 G103 G103	PRECINCT 103 34 DISTRICT PRECINCT 103 34 DISTRICT PRECINCT 103 34 DISTRICT PRECINCT 103 34 DISTRICT	CENSUS TRACT BLCK SECT 0063 201 0064 206 0064 301
15 16 17 18 19 20 21 22	COUNTY JEFFERSON JEFFERSON JEFFERSON JEFFERSON JEFFERSON	PREC SECT G103 G103 G103 G103 G103	PRECINCT 103 34 DISTRICT	CENSUS TRACT BLCK SECT 0063 201 0064 206 0064 301 0064 305
15 16 17 18 19 20 21 22 23	COUNTY JEFFERSON JEFFERSON JEFFERSON JEFFERSON JEFFERSON JEFFERSON	PREC SECT G103 G103 G103 G103 G103 G103	PRECINCT 103 34 DISTRICT	CENSUS TRACT BLCK SECT 0063 201 0064 206 0064 301 0064 305
15 16 17 18 19 20 21 22 23 24 25	COUNTY JEFFERSON JEFFERSON JEFFERSON JEFFERSON JEFFERSON JEFFERSON JEFFERSON	### PREC SECT G103	PRECINCT 103 34 DISTRICT	CENSUS TRACT BLCK SECT 0063 201 0064 206 0064 301 0064 305 0064 306
15 16 17 18 19 20 21 22 23 24	COUNTY JEFFERSON JEFFERSON JEFFERSON JEFFERSON JEFFERSON JEFFERSON JEFFERSON JEFFERSON JEFFERSON	PREC SECT G103 G103 G103 G103 G103 H101 H101	PRECINCT 103 34 DISTRICT PRECINCT 103 35 DISTRICT PRECINCT 101 35 DISTRICT	CENSUS TRACT BLCK SECT 0063 201 0064 206 0064 301 0064 305 0064 306 0068 407 0068 408

05/16/2022

1	<u>IEFFERSON</u>	H101	PRECINCT 101 35 DISTRICT	0069 205	
2	<u> JEFFERSON</u>	H101	PRECINCT 101 35 DISTRICT	0069 302	
3	<u> JEFFERSON</u>	H101	PRECINCT 101 35 DISTRICT	0069 303	
4	<u>JEFFERSON</u>	H102	PRECINCT 102 35 DISTRICT		
5	<u>JEFFERSON</u>	H102	PRECINCT 102 35 DISTRICT	0063 207	
6	<u>IEFFERSON</u>	H102	PRECINCT 102 35 DISTRICT	0063 208	
7	<u>JEFFERSON</u>	H102	PRECINCT 102 35 DISTRICT	0063 304	0202
8	<u>JEFFERSON</u>	H102	PRECINCT 102 35 DISTRICT	0069 101	
9	<u>JEFFERSON</u>	H102	PRECINCT 102 35 DISTRICT	0069 102	
10	<u>JEFFERSON</u>	H102	PRECINCT 102 35 DISTRICT	0069 103	
11	<u>JEFFERSON</u>	H102	PRECINCT 102 35 DISTRICT	0069 104	
12	<u>JEFFERSON</u>	H102	PRECINCT 102 35 DISTRICT	0069 105	0202
13	<u>IEFFERSON</u>	H102	PRECINCT 102 35 DISTRICT	0069 109	
14	<u>JEFFERSON</u>	H102	PRECINCT 102 35 DISTRICT	0069 110	
15	<u>JEFFERSON</u>	H102	PRECINCT 102 35 DISTRICT	0069 111	
16	<u> JEFFERSON</u>	H102	PRECINCT 102 35 DISTRICT	0069 201	
17	<u> JEFFERSON</u>	H102	PRECINCT 102 35 DISTRICT	0069 203	0201
18	<u> JEFFERSON</u>	H102	PRECINCT 102 35 DISTRICT	0069 301	
19	<u>JEFFERSON</u>	H103	PRECINCT 103 35 DISTRICT		
20	JEFFERSON	H105	PRECINCT 105 35 DISTRICT	20	
21	<u> JEFFERSON</u>	H105	PRECINCT 105 35 DISTRICT	0068 101	
22	JEFFERSON	H105	PRECINCT 105 35 DISTRICT	0068 102	
23	<u> JEFFERSON</u>	H105	PRECINCT 105 35 DISTRICT	0068 103	
24	IEFFERSON	H105	PRECINCT 105 35 DISTRICT	0068 104	
25	JEFFERSON	H105	PRECINCT 105 35 DISTRICT	0068 105	
26	JEFFERSON	H105	PRECINCT 105 35 DISTRICT		
27	JEFFERSON	H105	PRECINCT 105 35 DISTRICT		
	- ALL AND STATE OF THE STATE OF				
			Page 206 of 382		

1	JEFFERSON	H105	PRECINCT 105 35 DISTRICT	0068	108
2	<u>JEFFERSON</u>	H105	PRECINCT 105 35 DISTRICT	0068	201
3	<u>IEFFERSON</u>	H105	PRECINCT 105 35 DISTRICT	0068	202
4	JEFFERSON	H105	PRECINCT 105 35 DISTRICT	0068	203
5	<u> JEFFERSON</u>	H105	PRECINCT 105 35 DISTRICT	0068	204
6	JEFFERSON	H105	PRECINCT 105 35 DISTRICT	0068	205
7	<u>JEFFERSON</u>	H105	PRECINCT 105 35 DISTRICT	0068	206
8	<u> JEFFERSON</u>	H105	PRECINCT 105 35 DISTRICT	0068	207
9	<u> JEFFERSON</u>	H105	PRECINCT 105 35 DISTRICT	0068	<u> 301</u>
10	JEFFERSON	H105	PRECINCT 105 35 DISTRICT	0068	306
11	<u>JEFFERSON</u>	H105	PRECINCT 105 35 DISTRICT	0068	307
12	<u>JEFFERSON</u>	H105	PRECINCT 105 35 DISTRICT	0068	308
13	JEFFERSON	H106	PRECINCT 106 35 DISTRICT		
14	<u>JEFFERSON</u>	H107	PRECINCT 107 35 DISTRICT		
15	<u>JEFFERSON</u>	H109	PRECINCT 109 35 DISTRICT		
16	<u>IEFFERSON</u>	H110	PRECINCT 110 35 DISTRICT		
17	JEFFERSON	<u> </u>	PRECINCT 111 35 DISTRICT		
18	<u>IEFFERSON</u>	H112	PRECINCT 112 35 DISTRICT		
19	JEFFERSON	H113	PRECINCT 113 35 DISTRICT		
20	<u> PEFFERSON</u>	H114	PRECINCT 114 35 DISTRICT		
21	PEFFERSON	HT15	PRECINCT 115 35 DISTRICT	702	
22	<u>JEFFERSON</u>	H116	PRECINCT 116 35 DISTRICT		
23	JEFFERSON		PRECINCT 117 35 DISTRICT	See	
24	<u>IEFFERSON</u>	H118	PRECINCT 118 35 DISTRICT		
25	<u>JEFFERSON</u>	H119	PRECINCT 119 35 DISTRICT		
26	JEFFERSON	H120	PRECINCT 120 35 DISTRICT		
27	<u>JEFFERSON</u>	#121	PRECINCT 121 35 DISTRICT		

48A67362-5797-4699-AB11-E136BF2C53FF: 000281 of 000530

•	
	96 RS BR 1359

1	<u> JEFFERSON</u>	H122	PRECINCT 122 35 DISTRICT
2	<u>JEFFERSON</u>	H123	PRECINCT 123 35 DISTRICT
3	<u> JEFFERSON</u>	H124	PRECINCT 124 35 DISTRICT
4	<u>JEFFERSON</u>	H125	PRECINCT 125 35 DISTRICT
5	<u>JEFFERSON</u>	H126	PRECINCT 126 35 DISTRICT
6	<u>JEF FERSON</u>	H127	PRECINCT 127 35 DISTRICT
7	<u>IEFFERSON</u>	H128	PRECINCT 128 35 DISTRICT
8	<u> JEFFERSON</u>	H129	PRECINCT 129 35 DISTRICT
9	<u>IEFFERSON</u>	H130	PRECINCT 130 35 DISTRICT
10	<u> JEFFERSON</u>	M126	PRECINCT 126 42 DISTRICT
11	<u>IEFFERSON</u>	M126	PRECINCT 126 42 DISTRICT 0063 204
12	<u>IEFFERSON</u>	M126	PRECINCT 126 42 DISTRICT 0063 205
13	<u>IEFFERSON</u>	M126	PRECINCT 126 42 DISTRICT 0063 206
14	<u>IEFFERSON</u>	M126	PRECINCT 126 42 DISTRICT 0069 105 0201
15	<u>IEFFERSON</u>	M126	PRECINCT 126 42 DISTRICT 0069 106
16	<u>IEFFERSON</u>	M126	PRECINCT 126 42 DISTRICT 0069 107
17	<u>IEFFERSON</u>	M127	PRECINCT 127 42 DISTRICT
18	<u>IEFFERSON</u>	P102	PRECINCT 102 45 DISTRICT
19	<u>IEFFERSON</u>	P102	PRECINCT 102 45 DISTRICT 011904 111
20	JEFFERSON	P102	PRECINCT 102 45 DISTRICT 011904 112
21	JEFFERSON	P102	PRECINCT 102 45 DISTRICT 011904 115
22	<u> JEFFERSON</u>	P102	PRECINCT 102 45 DISTRICT 011904 120
23	IEFFERSON	P102	PRECINCT 102 45 DISTRICT 011904 122
24	JEFFERSON	P102	PRECINCT 102 45 DISTRICT 011904 124
25	JEFFERSON	P102	PRECINCT 102 45 DISTRICT 011904 125
26	IEFFERSON	P102	PRECINCT 102 45 DISTRICT 011904 126
27	JEFFERSON	P103	PRECINCT 103 45 DISTRICT
21	AER PERSON.		

05/16/2022

96 RS BR 1359

1	<u> JEFFERSON</u>	P103	PRECINCT 103 45 DISTRICT 011905 203	
2	<u>IEFFERSON</u>	P103	PRECINCT 103 45 DISTRICT 011905 204	
3	<u>JEFFERSON</u>	P103	PRECINCT 103 45 DISTRICT 011905 206	
4	<u>IEFFERSON</u>	P103	PRECINCT 103 45 DISTRICT 011905 207	
5	<u>IEFFERSON</u>	P103	PRECINCT 103 45 DISTRICT 011905 225	
6	<u>JEFFERSON</u>	P106	PRECINCT 106 45 DISTRICT	
7	<u>JEFFERSON</u>	P106	PRECINCT 106 45 DISTRICT 011901 101B	
8	<u>IEFFERSON</u>	P106	PRECINCT 106 45 DISTRICT 011901 102	
9	<u> JEFFERSON</u>	P106_	PRECINCT 106 45 DISTRICT 011901 103	
10	<u>JEFFERSON</u>	P106	PRECINCT 106 45 DISTRICT 011901 116	
11	<u>JEFFERSON</u>	P106	PRECINCT 106 45 DISTRICT 011901 118A	
12	<u> JEFFERSON</u>	P106	PRECINCT 106 45 DISTRICT 011901 118C	
13	<u>JEFFERŞON</u>	P106	PRECINCT 106 45 DISTRICT 011901 119	
14	<u>IEFFERSON</u>	P106	PRECINCT 106 45 DISTRICT 011901 120	
15	<u>IEFFERSON</u>	P106	PRECINCT 106 45 DISTRICT 011901 903	
16	<u>IEFFERSON</u>	P106	PRECINCT 106 45 DISTRICT 011901 904	
17	<u>IEFFERSON</u>	P106	PRECINCT 106 45 DISTRICT 011901 905	
18	<u>IEFFERSON</u>	P107	PRECINCT 107 45 DISTRICT	
19	<u>IEFFERSON</u>	P107	PRECINCT 107 45 DISTRICT 011901 110B	
20	<u>JEFFERSON</u>	P107	PRECINCT 107 45 DISTRICT 011901 111	
21	<u> JEFFERSON</u>	P107	PRECINCT 107 45 DISTRICT 011901 118B	
22	<u>JEFFERSON</u>	P107	PRECINCT 107 45 DISTRICT 011901 901	0202
23	<u>JEFFERSON</u>	P108	PRECINCT 108 45 DISTRICT	
24	<u>IEFFERSON</u>	P108	PRECINCT 108 45 DISTRICT 011705 307	
25	<u> JEFFERSON</u>	P108	PRECINCT 108 45 DISTRICT 011905 226	
26	<u> JEFFERSON</u>	P108	PRECINCT 108 45 DISTRICT 011905 227	
27	JEFFERSON	P108	PRECINCT 108 45 DISTRICT 011905 308	

1	<u> 1EFFERSON</u>	P108	PRECINCT 108 45 DISTRIC	T 011905 309
2	<u>JEFFERSON</u>	P108	PRECINCT 108 45 DISTRIC	<u>T 011905 310</u>
3	<u>JEFFERSON</u>	P108	PRECINCT 108 45 DISTRIC	T 011905 311
4	<u>JEFFERSON</u>	P108	PRECINCT 108 45 DISTRIC	T 011905 312
5	<u>JEFFERSON</u>	P108	PRECINCT 108 45 DISTRIC	T 011905 313
6	JEFFERSON	P108	PRECINCT 108 45 DISTRIC	T 011905 314
7	JEFFERSON	P108	PRECINCT 108 45 DISTRIC	T 011905 315
8	<u>JEFFERSON</u>	P108	PRECINCT 108 45 DISTRIC	T 011905 316
9	<u>JEFFERSON</u>	P108	PRECINCT 108 45 DISTRIC	T 011905 317
10	<u>JEFFERSON</u>	P108	PRECINCT 108 45 DISTRIC	T 011905 318
11	<u>JEFFERSON</u>	P108	PRECINCT 108 45 DISTRIC	T 011905 319
12	IEFFERSON	P108	PRECINCT 108 45 DISTRIC	T 011905 320
13	<u> JEFFERSON</u>	P108	PRECINCT 108 45 DISTRIC	T 011905 321
14	<u> JEFFERSON</u>	P108	PRECINCT 108 45 DISTRIC	T 011905 322
15	<u>JEFFERSON</u>	P108	PRECINCT 108 45 DISTRIC	T 011905 323
16	<u>JEFFERSON</u>	P108	PRECINCT 108 45 DISTRIC	T 011905 324
17	<u>JEFFERSON</u>	P108	PRECINCT 108 45 DISTRIC	T 011905 326
18	JEFFERSON	P108	PRECINCT 108 45 DISTRIC	T 011905 327
19	<u>IEFFERSON</u>	P108	PRECINCT 108 45 DISTRIC	T 011905 332
20	<u>JEF FERSON</u>	P108	PRECINCT 108 45 DISTRIC	T 011905 333
21	<u> JEFFERSON</u>	P108	PRECINCT 108 45 DISTRIC	T 011905 334
22	<u>JEFFERSON</u>	P108	PRECINCT 108 45 DISTRIC	T 011905 335
23	SECTION	N 41. KRS	5.241 IS REPEALED AND	REENACTED TO READ AS
24	FOLLOWS:			
25	The Forty-first	Representat	ive District shall consist of the	e following territory:
26				CENSUS
27	COUNTY	PREC SE	ECT NAME	TRACT BLCK SECT
= :				
			D 410 -6 797	

1	<u>JEFFERSON</u>				
2	<u> JEFFERSON</u>	G101	PRECINCT 101 34 DISTRICT		
3	<u> JEFFERSON</u>	G102	PRECINCT 102 34 DISTRICT		
4	<u>JEFFERSON</u>	G102	PRECINCT 102 34 DISTRICT	0081 104	
5	<u> JEFFERSON</u>	G102	PRECINCT 102 34 DISTRICT	0081 105	
6	<u>IEFFERSON</u>	G102	PRECINCT 102 34 DISTRICT	0081 106	
7	<u>JEFFERSON</u>	G102	PRECINCT 102 34 DISTRICT	0081 107	
8	<u>JEFFERSON</u>	G102	PRECINCT 102 34 DISTRICT	0081108	
9	<u> JEFFERSON</u>	G102	PRECINCT 102 34 DISTRICT	0081 109	
10	<u>JEFFERSON</u>	G102	PRECINCT 102 34 DISTRICT	0081 110	
11	<u>JEFFERSON</u>	G102	PRECINCT 102 34 DISTRICT	0081 201	
12	<u> JEFFERSON</u>	G102	PRECINCT 102 34 DISTRICT	0081 202	
13	<u> JEFFERSON</u>	G102	PRECINCT 102 34 DISTRICT	0081 203	
14	<u> JEFFERSON</u>	G102	PRECINCT 102 34 DISTRICT	0081 206	
15	<u>IEFFERSON</u>	G102	PRECINCT 102 34 DISTRICT	0081 210	
16	<u> JEFFERSON</u>	G102	PRECINCT 102 34 DISTRICT	0081 220	
17	<u>JEFFERSON</u>	G102	PRECINCT 102 34 DISTRICT	0081 221	
18	<u> JEFFERSON</u>	G102	PRECINCT 102 34 DISTRICT	0081 503	0202
19	<u>JEFFERSON</u>	H101	PRECINCT 101 35 DISTRICT		
20	<u>IEFFERSON</u>	H101	PRECINCT 101 35 DISTRICT	0065 309	
21	<u>IEFFERSON</u>	H101	PRECINCT 101 35 DISTRICT	<u>0065 310</u>	
22	JEFFERSON	H101	PRECINCT 101 35 DISTRICT	0068 402	
23	IEFFERSON	H101	PRECINCT 101 35 DISTRICT	0068 403	
24	<i>JEFFERSON</i>	H101	PRECINCT 101 35 DISTRICT	0068 404	
25	<i>JEFFERSON</i>	H101	PRECINCT 101 35 DISTRICT	0068 405	10
26	JEFFERSON	H101	PRECINCT 101 35 DISTRICT	0068 406	
27	JEFFERSON	H101	PRECINCT 101 35 DISTRICT	0068 409	
21	JEFF ERSON		A A A A A A A A A A A A A A A A A A A		

1	<u>JEFFERSON</u>	H101	PRECINCT 101 35 DISTRICT	0069 304	
2	JEFFERSON	<u> H101 </u>	PRECINCT 101 35 DISTRICT	0069 305	ı
3	<u>JEFFERSON</u>	H102	PRECINCT 102 35 DISTRICT		
4	<u> JEFFERSON</u>	H102	PRECINCT 102 35 DISTRICT	0069 108	
5	<u>IEFFERSON</u>	H102	PRECINCT 102 35 DISTRICT	0069 307	
6	<u>IEFFERSON</u>	H102	PRECINCT 102 35 DISTRICT	0069 308	
7	<u>IEFFERSON</u>	H102	PRECINCT 102 35 DISTRICT	0069 309	
8	<u>IEFFERSON</u>	H105	PRECINCT 105 35 DISTRICT		
9	<u>JEFFERSON</u>	H105	PRECINCT 105 35 DISTRICT	0068 401	
10	<u>JEFFERSON</u>	L101	PRECINCT 101 41 DISTRICT		
11	<u>IEFFERSON</u>	L101	PRECINCT 101 41 DISTRICT	0022 101	0201
12	<u>JEFFERSON</u>	L101	PRECINCT 101 41 DISTRICT	0022 102	0201
13	JEFFERSON	L101	PRECINCT 101 41 DISTRICT	0022 108	0201
14	JEFFERSON	L101	PRECINCT 101 41 DISTRICT	0022 109	0201
15	<u>JEFFERSON</u>	L101	PRECINCT 101 41 DISTRICT	0022 199	0201
16	JEFFERSON	L101	PRECINCT 101 41 DISTRICT	_0022	0201
17	<u> JEFFERSON</u>	L101	PRECINCT 101 41 DISTRICT	0022 205	0201
18	<u>JEFFERSON</u>	L101	PRECINCT 101 41 DISTRICT	0022 206	
19	<u>JEFFERSON</u>	L101	PRECINCT 101 41 DISTRICT	0022 207	
20	<u> JEFFERSON</u>	L101	PRECINCT 101 41 DISTRICT	0022 301	0202
21	JEFFERSON	L101	PRECINCT 101 41 DISTRICT	0022 303	
22	JEFFERSON	L101	PRECINCT 101 41 DISTRICT	0022 312	
23	JEFFERSON	L103	PRECINCT 103 41 DISTRICT		
24	<u>IEFFERSON</u>	L103	PRECINCT 103 41 DISTRICT	0002 902	0402
25	<u>IEFFERSON</u>	L103	PRECINCT 103 41 DISTRICT	0002 905	0303
26	<u> JEFFERSON</u>	_L103	PRECINCT 103 41 DISTRICT	0002 906	0303
27	JEFFERSON	L103	PRECINCT 103 41 DISTRICT	0002 999	0704

96 RS BR 1359

1	<u>JEFFERSON</u>	L103	PRECINCT 103 41 DISTRICT	0002	999	0705
2	<u> JEFFERSON</u>	L103	PRECINCT 103 41 DISTRICT	0002	999	0707
3	<u>JEFFERSON</u>	L103	PRECINCT 103 41 DISTRICT	0022	101	0202
4	<u>IEFFERSON</u>	L103	PRECINCT 103 41 DISTRICT	0022	102	0202
5	<u>IEFFERSON</u>	L103	PRECINCT 103 41 DISTRICT	0022	<u> 103</u>	
6	<u>IEFFERSON</u>	L103	PRECINCT 103 41 DISTRICT	0022		
7	<u>IEFFERSON</u>	L103	PRECINCT 103 41 DISTRICT	0022	108	0202
8	<u>JEFFERSON</u>	L103	PRECINCT 103 41 DISTRICT	0022	109	0202
9	JEFFERSON	L103	PRECINCT 103 41 DISTRICT	0022	199	0202
10	JEFFERSON	L103	PRECINCT 103 41 DISTRICT	0022	201	
11	JEFFERSON	L103	PRECINCT 103 41 DISTRICT	0022	202	
12	JEFFERSON	L103	PRECINCT 103 41 DISTRICT	0022	203	
13	JEFFERSON	L103	PRECINCT 103 41 DISTRICT	0022	204	0202
14	<u> JEFFERSON</u>	L103	PRECINCT 103 41 DISTRICT	0022	205	0202
15	<u>JEFFERSON</u>	L103	PRECINCT 103 41 DISTRICT	0022	208	
16	<u> JEFFERSON</u>	L103	PRECINCT 103 41 DISTRICT	0022	301	0201
17	JEFFERSON	L103	PRECINCT 103 41 DISTRICT	0022	307	
18	<u>IEFFERSON</u>	L103	PRECINCT 103 41 DISTRICT	0023	409	
19	JEFFERSON	L103	PRECINCT 103 41 DISTRICT	0023	_410	
20	IEFFERSON	L103	PRECINCT 103 41 DISTRICT	0023	411	
21	JEFFERSON	L.[03	PRECINCT 103 41 DISTRICT	0023	412	
22	JEFFERSON	L103	PRECINCT 103 41 DISTRICT	0023	505	
23	<i>JEFFERSON</i>	L103	PRECINCT 103 41 DISTRICT	0023	508	
24	IEFFERSON	L103	PRECINCT 103 41 DISTRICT	0023	509	
25	JEFFERSON	L103	PRECINCT 103 41 DISTRICT	0023	511	
26	IEFFERSON	L103	PRECINCT 103 41 DISTRICT	0023	512	
27	IEFFERSON	L103	PRECINCT 103 41 DISTRICT	0023	<u> 515</u>	
			AREA TO ST DISTRICT	UU A-1	-313	

05/16/2022

1	<u>IEFFERSON</u>	L103	PRECINCT 103 41 DISTRICT 0023 601	
2	<u> JEFFERSON</u>	L103	PRECINCT 103 41 DISTRICT 0023 602	
3	<u>JEFFERSON</u>	L103	PRECINCT 103 41 DISTRICT 0023 603	
4	<u>IEFFERSON</u>	L103	PRECINCT 103 41 DISTRICT 0023 604	
5	<u> JEFFERSON</u>	L103	PRECINCT 103 41 DISTRICT 0023 605	
6	JEFFERSON	L103	PRECINCT 103 41 DISTRICT 0023 606	
7	<u>JEFFERSON</u>	L103	PRECINCT 103 41 DISTRICT 0023 607	
8	<u>JEFFERSON</u>	L103	PRECINCT 103 41 DISTRICT 0023 608	
9	<u>IEFFERSON</u>	L103	PRECINCT 103 41 DISTRICT 0023 609	
10	<u>IEFFERSON</u>	L103	PRECINCT 103 41 DISTRICT 0023 701	
11	<u>JEFFERSON</u>	L103	PRECINCT 103 41 DISTRICT 0023 702	
12	<u>JEFFERSON</u>	L103	PRECINCT 103 41 DISTRICT 0023 703	
13	<u> JEFFERSON</u>	L103	PRECINCT 103 41 DISTRICT 0023 704	
14	<u>JEFFERSON</u>	L103	PRECINCT 103 41 DISTRICT 0023 705	
15	<u>IEFFERSON</u>	L103	PRECINCT 103 41 DISTRICT 0023 706	
16	<u> JEFFERSON</u>	L103	PRECINCT 103 41 DISTRICT 0023 707	
17	IEFFERSON	L103	PRECINCT 103 41 DISTRICT 0023 708	
18	<u>IEFFERSON</u>	L103	PRECINCT 103 41 DISTRICT 0023 709	
19	<u>IEFFERSON</u>	L103	PRECINCT 103 41 DISTRICT 0023 710	
20	<u> JEFFERSON</u>	L103	PRECINCT 103 41 DISTRICT 0023 711	
21	<u>JEFFERSON</u>	L103	PRECINCT 103 41 DISTRICT 0023 712	
22	IEFFERSON	L103	PRECINCT 103 41 DISTRICT 0049 102 0	202
23	<u>JEFFERSON</u>	L104	PRECINCT 104 41 DISTRICT	
24	<u> JEFFERSON</u>	L107	PRECINCT 107 41 DISTRICT	
25	<u>IEFFERSON</u>	L108	PRECINCT 108 41 DISTRICT	
26	<u> JEFFERSON</u>	L109	PRECINCT 109 41 DISTRICT	
27	JEFFERSON	L110	PRECINCT 110 41 DISTRICT	

1	<u>JEFFERSON</u>	LIII	PRECINCT 111 41 DISTRICT
2	<u>IEFFERSON</u>	L112	PRECINCT 112 41 DISTRICT
3	<u>IEFFERSON</u>	L113	PRECINCT 113 41 DISTRICT
4	IEFFERSON	L114	PRECINCT 114 41 DISTRICT
5	<u>IEFFERSON</u>	L115	PRECINCT 115 41 DISTRICT
6	<u>IEFFERSON</u>	LII6	PRECINCT 116 41 DISTRICT
7	<u> JEFFERSON</u>	L117	PRECINCT 117 41 DISTRICT
8	<u>IEFFERSON</u>	L118	PRECINCT 118 41 DISTRICT
9	<u> JEFFERSON</u>	L119	PRECINCT 119 41 DISTRICT
10	<u>IEFFERSON</u>	L119	PRECINCT 119 41 DISTRICT 007602 404
11	IEFFERSON	L119	PRECINCT 119 41 DISTRICT 007602 405
12	IEFFERSON	L119	PRECINCT 119 41 DISTRICT 007602 406
13	IEFFERSON	L119	PRECINCT 119 41 DISTRICT 007602 407 0201
14	<u>IEFFERSON</u>	L119	PRECINCT 119 41 DISTRICT 007602 502 0201
15	<u>IEFFERSON</u>	L119_	PRECINCT 119 41 DISTRICT 007602 503 0201
16	<u>IEFFERSON</u>	L119	PRECINCT 119 41 DISTRICT 007602 504
17	JEFFERSON	L120	PRECINCT 120 41 DISTRICT
18	<u>LEFFERSON</u>	L120	PRECINCT 120 41 DISTRICT 007602 401
19	<u> JEFFERSON</u>	L120	PRECINCT 120 41 DISTRICT 007602 402
20	IEFFERSON	L120	PRECINCT 120 41 DISTRICT 007602 403
21	IEFFERSON	L120	PRECINCT 120 41 DISTRICT 007603 301 0202
22	<i>JEFFERSON</i>	L120	PRECINCT 120 41 DISTRICT 007603 302
23	<i>JEFFERSON</i>	L120	PRECINCT 120 41 DISTRICT 007603 303
24	<i>JEFFERSON</i>	L120	PRECINCT 120 41 DISTRICT 007603 304 0201
25	IEFFERSON	L120	
26	JEFFERSON	L121	PRECINCT 121 41 DISTRICT
27			PRECINCT 122 41 DISTRICT
	AL CT.		ARREST IN THE STATE OF THE STAT

1	<u>IEFFERSON</u>	M125	PRECINCT 125 42 DISTRICT
2	<u>IEFFERSON</u>	<u>M125</u>	PRECINCT 125 42 DISTRICT 0065 109
3	<u>IEFFERSON</u>	M125	PRECINCT 125 42 DISTRICT 0065 111
4	<u>IEFFERSON</u>	M125	PRECINCT 125 42 DISTRICT 0065 113
5	<u>JEFFERSON</u>	MI25	PRECINCT 125 42 DISTRICT 0065 115
6	<u> JEFFERSON</u>	M125	PRECINCT 125 42 DISTRICT 0065 304
7	<u>JEFFERSON</u>	M125	PRECINCT 125 42 DISTRICT 0065 305
8	<u>IEFFERSON</u>	M125	PRECINCT 125 42 DISTRICT 0065 311
9	<u>IEFFERSON</u>	M125	PRECINCT 125 42 DISTRICT 0065 312
10	<u>IEFFERSON</u>	M125	PRECINCT 125 42 DISTRICT 0065 313
11	<u>JEFFERSON</u>	M125	PRECINCT 125 42 DISTRICT 0065 314
12	<u>JEFFERSON</u>	M125	PRECINCT 125 42 DISTRICT 0065 315
13	JEFFERSON	M125	PRECINCT 125 42 DISTRICT 0065 403
14	JEFFERSON	M126	PRECINCT 126 42 DISTRICT
15	JEFFERSON	M126	PRECINCT 126 42 DISTRICT 0062 515 0201
16	JEFFERSON	M126	PRECINCT 126 42 DISTRICT 0062 518
17	<u>IEFFERSON</u>	M126	PRECINCT 126 42 DISTRICT 0063 210
18	<u>IEFFERSON</u>	M126	PRECINCT 126 42 DISTRICT 0063 211
19	<u>IEFFERSON</u>	M126	PRECINCT 126 42 DISTRICT 0063 301
20	JEFFERSON	M126	PRECINCT 126 42 DISTRICT 0063 302
21	IEFFERSON	M126	PRECINCT 126 42 DISTRICT 0063 303
22	JEFFERSON	M126	PRECINCT 126 42 DISTRICT 0063 304 0201
23	JEFFERSON	M126	PRECINCT 126 42 DISTRICT 0063 305
24	JEFFERSON	M126	PRECINCT 126 42 DISTRICT 0063 306
25	JEFFERSON	M126	PRECINCT 126 42 DISTRICT 0063 307
26	JEFFERSON	M126	PRECINCT 126 42 DISTRICT 0063 308
27	JEFFERSON	M126	PRECINCT 126 42 DISTRICT 0063 311
	CALL A MANAYA		

1	<u> JEFFERSON</u>	M126	PRECINCT 126 42 DISTRICT	0063 312	
2	<u>JEFFERSON</u>	M126	PRECINCT 126 42 DISTRICT	0065 201	
3	<u>JEFFERSON</u>	M126	PRECINCT 126 42 DISTRICT	0065 202	
4	<u>JEFFERSON</u>	M126	PRECINCT 126 42 DISTRICT	0065 203	
5	<u>JEFFERSON</u>	M126	PRECINCT 126 42 DISTRICT	0065 207	
6	JEFFERSON	M126	PRECINCT 126 42 DISTRICT	0065 208	
7	IEFFERSON	M126	PRECINCT 126 42 DISTRICT	0065 209	
8	<u> JEFFERSON</u>	M126	PRECINCT 126 42 DISTRICT	0065 210	
9	<u> JEFFERSON</u>	M126	PRECINCT 126 42 DISTRICT	0065 211	
10	JEFFERSON	M126	PRECINCT 126 42 DISTRICT	0065 212	
11	IEFFERSON	M126	PRECINCT 126 42 DISTRICT	0065 301	
12	<u>JEFFERSON</u>	M126	PRECINCT 126 42 DISTRICT	0065 302	
13	IEFFERSON	M126	PRECINCT 126 42 DISTRICT	0065 303	
14	<u>JEFFERSON</u>	M126	PRECINCT 126 42 DISTRICT	0065 306	
15	<u> JEFFERSON</u>	M126	PRECINCT 126 42 DISTRICT	0065 307	
16	<u>IEFFERSON</u>	M126	PRECINCT 126 42 DISTRICT	0065 308	
17	<u>IEFFERSON</u>	M128	PRECINCT 128 42 DISTRICT		
18	IEFFERSON	S102	PRECINCT 102 48 DISTRICT		
19	JEFFERSON	S102	PRECINCT 102 48 DISTRICT	007501 410	
20	<u>IEFFERSON</u>	S102	PRECINCT 102 48 DISTRICT	007501 411A	
21	JEFFERSON	S102	PRECINCT 102 48 DISTRICT	007501 411B	
22	SECTION	42. KRS	5.242 IS REPEALED AND R	EENACTED TO	READ AS
23	FOLLOWS:				
24	The Forty-secon	nd Represent	tative District shall consist of th	e following territo	DEY:
25				CENSUS	<u></u>
26	COUNTY	PREC SE	CT_NAME	TRACT BLCK	_SECT
27	<u>IEFFERSON</u>	·	· 		
					

1	<u>IEFFERSON</u>	<u>K101</u>	PRECINCT 101 40 DISTRICT
2	<u>IEFFERSON</u>	K102	PRECINCT 102 40 DISTRICT
3	<u>IEFFERSON</u>	K106	PRECINCT 106 40 DISTRICT
4	JEFFERSON	MIOI	PRECINCT 101 42 DISTRICT
5	<u>IEFFERSON</u>	M102	PRECINCT 102 42 DISTRICT
6	<u> JEFFERSON</u>	M103	PRECINCT 103 42 DISTRICT
7	<u> JEFFERSON</u>	M104	PRECINCT 104 42 DISTRICT
8	JEFFERSON	M105	PRECINCT 105 42 DISTRICT
9	<u>IEFFERSON</u>	M106	PRECINCT 106 42 DISTRICT
10	<u>IEFFERSON</u>	M107	PRECINCT 107 42 DISTRICT
11	<u>JEFFERSON</u>	MIIO	PRECINCT 110 42 DISTRICT
12	<u>JEFFERSON</u>	M110	PRECINCT 110 42 DISTRICT 0016 506
13	<u>JEFFERSON</u>	M110	PRECINCT 110 42 DISTRICT 0016 507
14	JEFFERSON	M110	PRECINCT 110 42 DISTRICT 0016 512
15	<u>JEFFERSON</u>	M110	PRECINCT 110 42 DISTRICT 0016 513
16	<u>IEFFERSON</u>	M110	PRECINCT 110 42 DISTRICT 0017 106
17	<u>IEFFERSON</u>	M110	PRECINCT 110 42 DISTRICT 0017 107
18	<u>IEFFERSON</u>	M110	PRECINCT 110 42 DISTRICT 0017 204
19	<u>IEFFERSON</u>	M110	PRECINCT 110 42 DISTRICT 0017 205
20	<u>IEFFERSON</u>	M110	PRECINCT 110 42 DISTRICT 0017 206
21	<u>JEFFERSON</u>	M110	PRECINCT 110 42 DISTRICT 0017 207
22	<u> JEEFERSON</u>	M110	PRECINCT 110 42 DISTRICT 0017 208
23	JEFFERSON	M110	PRECINCT 110 42 DISTRICT 0017 404
24	<u>IEFFERSON</u>	M110	PRECINCT 110 42 DISTRICT 0017 405
25	<u>IEFFERSON</u>	M110	PRECINCT 110 42 DISTRICT 0017 406
26	JEFFERSON	MII3	PRECINCT 113 42 DISTRICT
27	<u>JEFFERSON</u>	M114	PRECINCT 114 42 DISTRICT

Filed

05/16/2022

1	<u>IEFFERSON</u>	MII5	PRECINCT 115 42 DISTRICT
2	<u>IEFFERSON</u>	M116	PRECINCT 116 42 DISTRICT
3	<u>JEFFERSON</u>	M117	PRECINCT 117 42 DISTRICT
4	IEFFERSON	MI18	PRECINCT 118 42 DISTRICT
5	<u> JEFFERSON</u>	M119	PRECINCT 119 42 DISTRICT
6	JEFFERSON	M120	PRECINCT 120 42 DISTRICT
7	JEFFERSON	M121	PRECINCT 121 42 DISTRICT
8	<u> JEFFERSON</u>	M123	PRECINCT 123 42 DISTRICT
9	<u>JEFFERSON</u>	M124	PRECINCT 124 42 DISTRICT
10	JEFFERSON	<u>M125</u>	PRECINCT 125 42 DISTRICT
11	<u> JEFFERSON</u>	M125	PRECINCT 125 42 DISTRICT 0065 401
12	JEFFERSON	M125	PRECINCT 125 42 DISTRICT 0065 402
13	JEFFERSON	M125	PRECINCT 125 42 DISTRICT 0065 406
14	<u>JEFFERSON</u>	M125	PRECINCT 125 42 DISTRICT 0065 407
15	<u>JEFFERSON</u>	N120	PRECINCT 120 43 DISTRICT
16	<u> JEFFERSON</u>	0101	PRECINCT 101 44 DISTRICT
17	<u>IEFFERSON</u>	0102	PRECINCT 102 44 DISTRICT
18	<u> JEFFERSON</u>	0104	PRECINCT 104 44 DISTRICT
19	<u>JEFFERSON</u>	0104	PRECINCT 104 44 DISTRICT 0013 399B
20	<u>IEFFERSON</u>	0104	PRECINCT 104 44 DISTRICT 012701 199
21	<u> JEFFERSON</u>	0104	PRECINCT 104 44 DISTRICT 012701 399
22	JEFFERSON	0104	PRECINCT 104 44 DISTRICT 012702 199 0303
23	JEFFERSON	0104	PRECINCT 104 44 DISTRICT 012702 202
24	<i>JEFFERSON</i>	0104	PRECINCT 104 44 DISTRICT 012702 203
25			5.243 IS REPEALED AND REENACTED TO READ AS
26	FOLLOWS:		

The Forty-third Representative District shall consist of the following territory: 27

96 RS BR 1359

1				CENSUS	S
2	COUNTY	PREC_S	ECT NAME	TRACT BLCK	_
3	<u>JEFFERSON</u>				
4	IEFFERSON	L101	PRECINCT 101 41 DISTRICT		
5	<u> JEFFERSON</u>	L101	PRECINCT 101 41 DISTRICT	0002 901	
6	<u> JEFFERSON</u>	L101	PRECINCT 101 41 DISTRICT	0002 902	0401
7	JEFFERSON	L101	PRECINCT 101 41 DISTRICT	0002 902	0403
8	<u> JEFFERSON</u>	L101	PRECINCT 101 41 DISTRICT	0002 905	0301
9	<u>IEFFERSON</u>	L101	PRECINCT 101 41 DISTRICT	0002 906	0301
10	<u>IEFFERSON</u>	L101	PRECINCT 101 41 DISTRICT	0002 999	0701
11	<u>IEFFERSON</u>	L101	PRECINCT 101 41 DISTRICT	0002 999	0703
12	<u>IEFFERSON</u>	L101	PRECINCT 101 41 DISTRICT	0022 302	
13	<u>IEFFERSON</u>	L101	PRECINCT 101 41 DISTRICT	0022 401	
14	<u> JEFFERSON</u>	L101	PRECINCT 101 41 DISTRICT	0022 402	
15	<u>IEFFERSON</u>	L101	PRECINCT 101 41 DISTRICT	0022 403	
16	JEFFERSON	L101	PRECINCT 101 41 DISTRICT	0022 404	
17	<u>IEFFERSON</u>	L101	PRECINCT 101 41 DISTRICT	0022 405	
18	<u>JEFFERSON</u>	L101	PRECINCT 101 41 DISTRICT	0022 406	
19	<u>JEFFERSON</u>	L101	PRECINCT 101 41 DISTRICT	0022 417	
20	IEFFERSON_	L101	PRECINCT 101 41 DISTRICT	0022 418	
21	IEFFERSON	L101	PRECINCT 101 41 DISTRICT	0022 499	
22	IEFFERSON	L101	PRECINCT 101 41 DISTRICT	0023 503	
23	<u>IEFFERSON</u>	L101	PRECINCT 101 41 DISTRICT	0023 504	
24	<u>IEFFERSON</u>	L101	PRECINCT 101 41 DISTRICT	0023 507	
25	JEFFERSON	L101	PRECINCT 101 41 DISTRICT	0023 510	
26	<u>IEFFERSON</u>	L101	PRECINCT 101 41 DISTRICT	0023 513	
27	<u>IEFFERSON</u>	L101	PRECINCT 101 41 DISTRICT	0023 514	
1	22_CT-000	17 05/16/2	022 Amy Foldman Franklii	n Circuit Clark	

0023 502

PRECINCT 103 41 DISTRICT

PRECINCT 103 41 DISTRICT

JEFFERSON

JEFFERSON

Filed

1

2

L103

L103

05/16/2022

į	-	00530
		5 of 000
		0000
		3FF - 000295 of
		1205
		136R
		71-F
		797-4699-AB11-F136BF2C53
		62-5797
		48A67362-5
		4

3	<u> JEFFERSON</u>	L123	PRECINCT 123 41 DISTRICT
4	<u>JEFFERSON</u>	M109	PRECINCT 109 42 DISTRICT
5	<u>IEFFERSON</u>	M110	PRECINCT 110 42 DISTRICT
6	<u>IEFFERSON</u>	M110	PRECINCT 110 42 DISTRICT 0017 102
7	<u>JEFFERSON</u>	M110	PRECINCT 110 42 DISTRICT 0017 103
8	JEFFERSON	M110	PRECINCT 110 42 DISTRICT 0017 401
9	JEFFERSON	M110	PRECINCT 110 42 DISTRICT 0017 402
10	JEFFERSON	M110	PRECINCT 110 42 DISTRICT 0017 403
11	JEFFERSON	M110	PRECINCT 110 42 DISTRICT 0017 407
12	<u>JEFFERSON</u>	M110	PRECINCT 110 42 DISTRICT 0017 408
13	<u>JEFFERSON</u>	MIIO	PRECINCT 110 42 DISTRICT 0018 203
14	<u>IFFFERSON</u>	N101	PRECINCT 101 43 DISTRICT
15	IEFFERSON	N102	PRECINCT 102 43 DISTRICT
16	<u>JEFFERSON</u>	N103	PRECINCT 103 43 DISTRICT
17	<u>IEFFERSON</u>	N104	PRECINCT 104 43 DISTRICT
18	<u>IEFFERSON</u>	N105	PRECINCT 105 43 DISTRICT
19	<u> JEFFERSON</u>	N106	PRECINCT 106 43 DISTRICT
20	<u>IEFFERSON</u>	N107	PRECINCT 107 43 DISTRICT
21	<u>JEFFERSON</u>	N108	PRECINCT 108 43 DISTRICT
22	<u>IEFFERSON</u>	N109	PRECINCT 109 43 DISTRICT
23	<u>IEFFERSON</u>	N110	PRECINCT 110 43 DISTRICT
24	<u>IEFFERSON</u>	NIII	PRECINCT 111 43 DISTRICT
25	<u>IEFFERSON</u>	N112	PRECINCT 112 43 DISTRICT
26	<u>IEFFERSON</u>	NII3	PRECINCT 113 43 DISTRICT
27	<u> JEFFERSON</u>	NIJ5	PRECINCT 115 43 DISTRICT
led	22-CI-00	047 05/10	16/2022 Amy Feldman, Franklin Circuit Cle

1	<u>JEFFERSON</u>	N117	PRECINCT 117 43 DISTRICT			
2	<u>IEFFERSON</u>	N118	PRECINCT 118 43 DISTRICT			
3	<u>IEFFERSON</u>	N119	PRECINCT 119 43 DISTRICT			
4	SECTION 4	14. KRS 5.2	244 IS REPEALED AND RE	ENACTE	D TO I	READ AS
5	FOLLOWS:					
6	The Forty-fourth	<u>Representativ</u>	ve District shall consist of the	<u>following</u>	<u>territor</u>	y:
7					CENSUS	
8	COUNTY	PREC SECT	NAME	TRACT	BLCK	SECT
9	<u>IEFFERSON</u>					
10	IEFFERSON	A101	PRECINCT 101 28 DISTRICT			
11	<u>JEFFERSON</u>	A103	PRECINCT 103 28 DISTRICT			
12	<u>IEFFERSON</u>	A104	PRECINCT 104 28 DISTRICT			
13	JEFFERSON	B101	PRECINCT 101 29 DISTRICT			
14	<u> JEFFERSON</u>	B102	PRECINCT 102 29 DISTRICT			
15	<u>IEFFERSON</u>	0103	PRECINCT 103 44 DISTRICT			
16	<u>JEFFERSON</u>	0104	PRECINCT 104 44 DISTRICT			
17	<u> JEFFERSON</u>	0104	PRECINCT 104 44 DISTRICT	0013	<u> 302B</u>	
18	JEFFERSON	0104	PRECINCT 104 44 DISTRICT	012701	<u> 101B</u>	
19	<u>IEFFERSON</u>	0104	PRECINCT 104 44 DISTRICT	012701	<u> 101C</u>	
20	JEFFERSON	0104	PRECINCT 104 44 DISTRICT	012701	<u>102B</u>	
21	<u>IEFFERSON</u>	0104	PRECINCT 104 44 DISTRICT	012701	103B	
22	<u>IEFFERSON</u>	0104	PRECINCT 104 44 DISTRICT	012701	104B	
23	<u>JEFFERSON</u>	0104	PRECINCT 104 44 DISTRICT	012701	<u> 105</u>	
24	IEFFERSON	0104	PRECINCT 104 44 DISTRICT	012701	106B	
25	<u>IEFFERSON</u>	0104	PRECINCT 104 44 DISTRICT	012701	<u> 107</u>	
26	<u>JEFFERSON</u>	0104	PRECINCT 104 44 DISTRICT	012701	108	
27	JEFFERSON	0104	PRECINCT 104 44 DISTRICT	012701	109	

Filed

05/16/2022

48A67362-5797-4699-AB11-E136BF2C53FF: 000297 of 000530

1	<u>JEFFERSON</u>	0104	PRECINCT 104 44 DISTRICT 012701 110B
2	<u>JEFFERSON</u>	0104	PRECINCT 104 44 DISTRICT 012701 111B
3	<u>IEFFERSON</u>	0104	PRECINCT 104 44 DISTRICT 012701 112B
4	JEFFERSON	0104	PRECINCT 104 44 DISTRICT 012701 113B
5	JEFFERSON	0104	PRECINCT 104 44 DISTRICT 012701 114B
6	<u>IEFFERSON</u>	0104	PRECINCT 104 44 DISTRICT 012701 201
7	<u>IEFFERSON</u>	0104	PRECINCT 104 44 DISTRICT 012701 202
8	<u>IEFFERSON</u>	Q104	PRECINCT 104 44 DISTRICT 012701 203
9	<u> JEFFERSON</u>	0104	PRECINCT 104 44 DISTRICT 012701 204
10	JEFFERSON	0104	PRECINCT 104 44 DISTRICT 012701 205
11	<u>JEFFERSON</u>	0104	PRECINCT 104 44 DISTRICT 012701 206
12	<u>JEFFERSON</u>	0104	PRECINCT 104 44 DISTRICT 012701 207
13	<i>JEFFERSON</i>	0104	PRECINCT 104 44 DISTRICT 012701 208
14	JEFFERSON	0104	PRECINCT 104 44 DISTRICT 012701 209
15	JEFFERSON	0104	PRECINCT 104 44 DISTRICT 012701 210
16	JEFFERSON	0104	PRECINCT 104 44 DISTRICT 012701 211
17	<u>IEFFERSON</u>	0104	
18	<u> JEFFERSON</u>	0104	PRECINCT 104 44 DISTRICT 012701 213
19	<u>IEFFERSON</u>	0104	PRECINCT 104 44 DISTRICT 012701 214
20	JEFFERSON	0104	PRECINCT 104 44 DISTRICT 012701 215
21	JEFFERSON	0104	PRECINCT 104 44 DISTRICT 012701 216
22	<u>IEFFERSON</u>	0104	PRECINCT 104 44 DISTRICT 012701 217
23	<u> JEFFERSON</u>	0104	PRECINCT 104 44 DISTRICT 012701 218
24	<u>JEFFERSON</u>	0104	PRECINCT 104 44 DISTRICT 012701 219
25	JEFFERSON	0104	PRECINCT 104 44 DISTRICT 012701 220
26	JEFFERSON	0104	PRECINCT 104 44 DISTRICT 012701 221

PRECINCT 104 44 DISTRICT

27

1	<u>JEFFERSON</u>	0104	PRECINCT 104 44 DISTRICT 012701 223
2	<u>JEFFERSON</u>	0104	PRECINCT 104 44 DISTRICT 012701 224
3	<u>JEFFERSON</u>	0104	PRECINCT 104 44 DISTRICT 012701 225
4	<u>JEF FERSON</u>	0104	PRECINCT 104 44 DISTRICT 012701 226
5	<u>IEFFERSON</u>	0104	PRECINCT 104 44 DISTRICT 012701 227
6	<u>JEFFERSON</u>	0104	PRECINCT 104 44 DISTRICT 012701 228
7	<u>JEFFERSON</u>	0104	PRECINCT 104 44 DISTRICT 012701 301
8	<u>JEFFERSON</u>	0104	PRECINCT 104 44 DISTRICT 012701 302
9	<u>JEFFERSON</u>	0104	PRECINCT 104 44 DISTRICT 012701 303
10	<u>IEFFERSON</u>	0104	PRECINCT 104 44 DISTRICT 012701 304
11	<u>JEFFERSON</u>	0104	PRECINCT 104 44 DISTRICT 012701 305
12	<u>IEFFERSON</u>	0104	PRECINCT 104 44 DISTRICT 012702 201
13	<u>JEFFERSON</u>	0104	PRECINCT 104 44 DISTRICT 012702 207
14	<u>IEFFERSON</u>	0104	PRECINCT 104 44 DISTRICT 012801 501C 0202
15	<u> JEFFERSON</u>	0105	PRECINCT 105 44 DISTRICT
16	<u>IEFFERSON</u>	0107	PRECINCT 107.44 DISTRICT
17	<u>JEFFERSON</u>	0109	PRECINCT 109 44 DISTRICT
18	<u> JEFFERSON</u>	0111	PRECINCT 111 44 DISTRICT
19	<u>JEFFERSON</u>	0112	PRECINCT 112 44 DISTRICT
20	<u>IEFFERSON</u>	0113	PRECINCT 113 44 DISTRICT
21	<u>JEFFERSON</u>	0114	PRECINCT 114 44 DISTRICT
22	<u>IEFFERSON</u>	0115	PRECINCT 115 44 DISTRICT
23	<u>IEFFERSON</u>	0116	PRECINCT 116 44 DISTRICT
24	<u> JEFFERSON</u>	0117	PRECINCT 117 44 DISTRICT
25	<u> JEFFERSON</u>	0119	PRECINCT 119 44 DISTRICT
26	<i>JEFFERSON</i>	0121	PRECINCT 121 44 DISTRICT
27	IEFFERSON	0123	PRECINCT 123 44 DISTRICT

48A67362-5797-4699-AB11-E136BF2C53FF: 000299 of 000530

1	<u> JEFFERSON</u>	0124	PRECINCT 124 44 DISTRICT	
2	JEFFERSON_	0126	PRECINCT 126 44 DISTRICT	
3	SECTION	45. KRS 5.	245 IS REPEALED AND RE	ENACTED TO READ AS
4	FOLLOWS:			
5	The Forty-fifth R	Representative	District shall consist of the fo	llowing territory:
6		•	•	CENSUS
7	COUNTY	PREC SECT	" NAME	TRACT BLCK SECT
8	<u>FAYETTE</u>			
9	FAYETTE	B103	BELLEAU WOOD	
10	FAYETTE	B104	BRIGADOON	
11	FAYETTE	B106	CAMELOT	
12	FAYETTE	B111	GAINESWAY	
13	FAYETTE	B111	GAINESWAY	003404 101
14	FAYETTE		GAINESWAY	003404 102
15	FAYETTE	B111	GAINESWAY	003404 103
16	FAYETTE	B111	GAINESWAY	003404 105 0202
17	FAYETTE	B133	REDDING ROAD	
18	FAYETTE	B140	SOUTHEASTERN HILLS	
19	FAYETTE	B143	TATES CREEK	
20	FAYETTE	B143	TATES CREEK	003404 205
21	FAYETTE	B143	TATES CREEK	003404 207
22	FAYETTE	B143	TATES CREEK	003404 208
23	FAYETTE	B143	TATES CREEK	003404 210
24	FAYETTE	B143	TATES CREEK	003404 211
25	FAYETTE	B146	WEM	
26	FAYETTE	B153	SOUTH POINT	
27	FAYETTE	B155	ASCOT	

7 FAYETTE B155 ASCOT 003405 406 8 FAYETTE B157 KIRKLEVINGTON 9 FAYETTE B160 STONEYBROOK 10 FAYETTE B164 BLUEBERRY HILLS 11 FAYETTE B165 OAKS 12 FAYETTE B170 PICKWAY 13 FAYETTE B173 CUMBERLAND 14 FAYETTE B174 WHISPERING HILLS 15 FAYETTE B176 SUMMERHILL 16 FAYETTE B180 CENTURY HILLS 003403 215 17 FAYETTE B180 CENTURY HILLS 003403 217 20 FAYETTE B180 CENTURY HILLS 003403 217 20 FAYETTE B180 CENTURY HILLS 003403 219 21 FAYETTE B180 CENTURY HILLS 003403 220 22 FAYETTE C152 HARTLAND 23 FAYETTE						
SAYETTE B155 ASCOT 003405 402	1	<u>FAYETTE</u>	B155	ASCOT	003404 401	0202
4	2	FAYETTE	B155	ASCOT	003405 401	
5 EAYETTE B155 ASCOT 003405 404 6 EAYETTE B155 ASCOT 003405 405 0. 7 FAYETTE B155 ASCOT 003405 406 8 EAYETTE B157 KIRKLEYINGTON 9 EAYETTE B160 STONEYBROOK 10 FAYETTE B164 BLUEBERRY HILLS 11 EAYETTE B165 OAKS 12 EAYETTE B170 PICKWAY 13 FAYETTE B173 CUMBERIAND 14 EAYETTE B174 WHISPERING HILLS 15 FAYETTE B176 SUMMERHILL 16 FAYETTE B180 CENTURY HILLS 003403 215 0 17 FAYETTE B180 CENTURY HILLS 003403 215 0 19 FAYETTE B180 CENTURY HILLS 003403 219 21 FAYETTE B180 CENTURY HILLS 003403	3	FAYETTE	B155	ASCOT	003405 402	
6	4	FAYETTE	B155	ASCOT	003405 403	
7 FAYETTE B155 ASCOT 003405 406 8 FAYETTE B157 KIRKLEVINGTON 9 FAYETTE B160 STONEYBROOK 10 FAYETTE B164 BLUEBERRY HILLS 11 FAYETTE B165 OAKS 12 FAYETTE B170 PICKWAY 13 FAYETTE B173 CUMBERLAND 14 FAYETTE B174 WHISPERING HILLS 15 FAYETTE B176 SUMMERHILL 16 FAYETTE B180 CENTURY HILLS 17 FAYETTE B180 CENTURY HILLS 003403 215 0 19 FAYETTE B180 CENTURY HILLS 003403 217 20 FAYETTE B180 CENTURY HILLS 003403 212 21 FAYETTE B180 CENTURY HILLS 003403 220 22 FAYETTE B180 CENTURY HILLS 003403 220 23	5	FAYETTE	B155	ASCOT	003405 404	
8 FAYETTE B157 KIRKLEVINGTON 9 FAYETTE B160 STONEYBROOK 10 FAYETTE B164 BLUEBERRY HILLS 11 FAYETTE B165 OAKS 12 FAYETTE B170 PICKWAY 13 FAYETTE B173 CUMBERLAND 14 FAYETTE B174 WHISPERING HILLS 15 FAYETTE B176 SUMMERHILL 16 FAYETTE B180 CENTURY HILLS 17 FAYETTE B180 CENTURY HILLS 003403 215 0 19 FAYETTE B180 CENTURY HILLS 003403 217 20 FAYETTE B180 CENTURY HILLS 003403 219 21 FAYETTE B180 CENTURY HILLS 003403 220 22 FAYETTE C152 HARTLAND 23 FAYETTE C158 RIVER PARK 24 FAYETTE C160 WALNUT HILL 0	6	FAYETTE	B155	ASCOT	003405 405	0202
9 FAYETTE	7	FAYETTE	B155	ASCOT	003405 406	
10	8	FAYETTE	B157	KIRKLEVINGTON		
11 FAYETTE B165 OAKS 12 FAYETTE B170 PICKWAY 13 FAYETTE B173 CUMBERLAND 14 FAYETTE B174 WHISPERING HILLS 15 FAYETTE B176 SUMMERHILL 16 FAYETTE B180 CENTURY HILLS 17 FAYETTE B180 CENTURY HILLS 003403 215 0 19 FAYETTE B180 CENTURY HILLS 003403 217 20 FAYETTE B180 CENTURY HILLS 003403 219 21 FAYETTE B180 CENTURY HILLS 003403 220 22 FAYETTE C152 HARTLAND 23 FAYETTE C158 RIVER PARK 24 FAYETTE C160 WALNUT HILL 004002 129 0 25 FAYETTE C160 WALNUT HILL 004002 129 0	9	FAYETTE	B160	STONEYBROOK		
12 FAYETTE B170 PICKWAY 13 FAYETTE B173 CUMBERLAND 14 FAYETTE B174 WHISPERING HILLS 15 FAYETTE B176 SUMMERHILL 16 FAYETTE B180 CENTURY HILLS 17 FAYETTE B180 CENTURY HILLS 003403 215 0 19 FAYETTE B180 CENTURY HILLS 003403 217 20 FAYETTE B180 CENTURY HILLS 003403 212 21 FAYETTE B180 CENTURY HILLS 003403 220 22 FAYETTE B180 CENTURY HILLS 003403 220 22 FAYETTE C152 HARTLAND 23 FAYETTE C158 RIVER PARK 24 FAYETTE C160 WALNUT HILL 004002 129 0 25 FAYETTE C160 WALNUT HILL 004002 129 0	10	FAYETTE	B164	BLUEBERRY HILLS		
13 EAYETTE B173 CUMBERIAND 14 FAYETTE B174 WHISPERING HILLS 15 FAYETTE B176 SUMMERHILL 16 FAYETTE B179 FAIRHAVEN 17 FAYETTE B180 CENTURY HILLS 18 FAYETTE B180 CENTURY HILLS 003403 215 0 19 FAYETTE B180 CENTURY HILLS 003403 217 20 FAYETTE B180 CENTURY HILLS 003403 219 21 FAYETTE B180 CENTURY HILLS 003403 220 22 FAYETTE C152 HARTLAND 23 FAYETTE C158 RIVER PARK 24 FAYETTE C160 WALNUT HILL 004002 129 0 25 FAYETTE C160 WALNUT HILL 004002 129 0	11	FAYETTE	B165	OAKS		
14 FAYETTE B174 WHISPERING HILLS 15 FAYETTE B176 SUMMERHILL 16 FAYETTE B179 FAIRHAVEN 17 FAYETTE B180 CENTURY HILLS 18 FAYETTE B180 CENTURY HILLS 003403 215 0 19 FAYETTE B180 CENTURY HILLS 003403 217 20 FAYETTE B180 CENTURY HILLS 003403 219 21 FAYETTE B180 CENTURY HILLS 003403 220 22 FAYETTE C152 HARTLAND 23 FAYETTE C158 RIVER PARK 24 FAYETTE C160 WALNUT HILL 004002 129 0 25 FAYETTE C160 WALNUT HILL 004002 129 0	12	FAYETTE	B170	<u> PICKWAY</u>		
15 FAYETTE B176 SUMMERHILL 16 FAYETTE B179 FAIRHAVEN 17 FAYETTE B180 CENTURY HILLS 18 FAYETTE B180 CENTURY HILLS 003403 215 0 19 FAYETTE B180 CENTURY HILLS 003403 217 20 FAYETTE B180 CENTURY HILLS 003403 219 21 FAYETTE B180 CENTURY HILLS 003403 220 22 FAYETTE C152 HARTLAND 23 FAYETTE C158 RIVER PARK 24 FAYETTE C160 WALNUT HILL 004002 129 0 25 FAYETTE C160 WALNUT HILL 004002 129 0	13	<u>FAYETTE</u>	B173	CUMBERLAND		
16 FAYETTE B179 FAIRHAVEN 17 FAYETTE B180 CENTURY HILLS 18 FAYETTE B180 CENTURY HILLS 003403 215 0 19 FAYETTE B180 CENTURY HILLS 003403 217 20 FAYETTE B180 CENTURY HILLS 003403 219 21 FAYETTE B180 CENTURY HILLS 003403 220 22 FAYETTE C152 HARTLAND 23 FAYETTE C158 RIVER PARK 24 FAYETTE C160 WALNUT HILL 004002 129 0 25 FAYETTE C160 WALNUT HILL 004002 129 0	14	FAYETTE	B174	WHISPERING HILLS		
17 FAYETTE B180 CENTURY HILLS 003403 215 0 18 FAYETTE B180 CENTURY HILLS 003403 217 19 FAYETTE B180 CENTURY HILLS 003403 217 20 FAYETTE B180 CENTURY HILLS 003403 219 21 FAYETTE B180 CENTURY HILLS 003403 220 22 FAYETTE C152 HARTLAND 23 FAYETTE C158 RIVER PARK 24 FAYETTE C160 WALNUT HILL 004002 129 0	15	FAYETTE	B176	SUMMERHILL		
18 FAYETTE B180 CENTURY HILLS 003403 215 0 19 FAYETTE B180 CENTURY HILLS 003403 217 20 FAYETTE B180 CENTURY HILLS 003403 219 21 FAYETTE B180 CENTURY HILLS 003403 220 22 FAYETTE C152 HARTLAND 23 FAYETTE C158 RIVER PARK 24 FAYETTE C160 WALNUT HILL 004002 129 0 25 FAYETTE C160 WALNUT HILL 004002 129 0	16	<u> FAYETTE</u>	B179	FAIRHAVEN .		
19 FAYETTE B180 CENTURY HILLS 003403 217 20 FAYETTE B180 CENTURY HILLS 003403 219 21 FAYETTE B180 CENTURY HILLS 003403 220 22 FAYETTE C152 HARTLAND 23 FAYETTE C158 RIVER PARK 24 FAYETTE C160 WALNUT HILL 004002 129 0 25 FAYETTE C160 WALNUT HILL 004002 129 0	17	FAYETTE	B180	CENTURY HILLS		
20	18	FAYETTE	<u>B180</u>	CENTURY HILLS	003403 215	0202
21 FAYETTE B180 CENTURY HILLS 003403 220 22 FAYETTE C152 HARTLAND 23 FAYETTE C158 RIVER PARK 24 FAYETTE C160 WALNUT HILL 004002 129 0 25 FAYETTE C160 WALNUT HILL 004002 129 0	19	FAYETTE	<u>B180</u>	CENTURY HILLS	003403 217	
22 FAYETTE C152 HARTLAND 23 FAYETTE C158 RIVER PARK 24 FAYETTE C160 WALNUT HILL 25 FAYETTE C160 WALNUT HILL 004002 129 0	20	FAYETTE	B180	CENTURY HILLS	003403 219	
22 FAYETTE CI52 HARILAND 23 FAYETTE CI58 RIVER PARK 24 FAYETTE CI60 WALNUT HILL 25 FAYETTE CI60 WALNUT HILL 004002 129 0	21	FAYETTE	B180	CENTURY HILLS	003403 220	
24 FAYETTE C160 WALNUT HILL 25 FAYETTE C160 WALNUT HILL 004002 129 0	22	FAYETTE	C152	HARTLAND		
25 FAYETTE C160 WALNUT HILL 004002 129 0	23	FAYETTE	C158	RIVER PARK		
25 FAYETTE C160 WALNUT HILL 004002 129 0	24	FAYETTE	C160	WALNUT HILL		
00,4003 122				WALNUT HILL	004002 129	0202
					004002 133	0202
27 FAYETTE C161 TATESBROOK						×
22-CI-00047 05/16/2022 Amy Foldman, Franklin Circuit Clerk	41			-	anklin Circuit Clork	

48A67362-5797-4699-AB11-E136BF2C53FF: 000301 of 000530

1	FAYETTE	C162	NIAGARA	
2	FAYETTE	C166	TANBARK	
3	SECTION	46. KRS 5.2	246 IS REPEALED AND RE	ENACTED TO READ AS
4	FOLLOWS:			
5	The Forty-sixth	<u>Representative</u>	District shall consist of the f	ollowing territory:
6				CENSUS
7	COUNTY	PREC SECT	NAME	TRACT_BLCK SECT
8	<u>JEFFERSON</u>			
9	<u> JEFFERSON</u>	C107	PRECINCT 107 30 DISTRICT	
10	<u>IEFFERSON</u>	C112	PRECINCT 112 30 DISTRICT	
11	<u>JEFFERSON</u>	P101	PRECINCT 101 45 DISTRICT	
12	<u>IEFFERSON</u>	Q101	PRECINCT 101 46 DISTRICT	
13	<u>IEFFERSON</u>	<u> 0103</u>	PRECINCT 103 46 DISTRICT	
14	<u>IEFFERSON</u>	Q104	PRECINCT 104 46 DISTRICT	
15	<u>JEFFERSON</u>	Q105	PRECINCT 105 46 DISTRICT	
16	<u>JEFFERSON</u>	Q107	PRECINCT 107 46 DISTRICT	
17	<u>IEFFERSON</u>	<u>0109</u>	PRECINCT 109 46 DISTRICT	
18	<u>JEFFERSON</u>	0112	PRECINCT 112 46 DISTRICT	
19	<u>IEFFERSON</u>	0113	PRECINCT 113 46 DISTRICT	
20	<u> JEFFERSON</u>	0114	PRECINCT 114 46 DISTRICT	
21	<u>JEFFERSON</u>	0115	PRECINCT 115 46 DISTRICT	
22	<u>IEFFERSON</u>	0116	PRECINCT 116 46 DISTRICT	i.
23	<u> JEFFERSON</u>	0117	PRECINCT 117 46 DISTRICT	
24	<u>JEFFERSON</u>	Q118	PRECINCT 118 46 DISTRICT	
25	<u>IEFFERSON</u>	0119	PRECINCT 119 46 DISTRICT	
26	IEFFERSON	0120	PRECINCT 120 46 DISTRICT	
27	<u>JEFFERSON</u>	<i>Q120</i>	PRECINCT 120 46 DISTRICT	011703 308 0201

1	SECTION 4	7. KRS 5.2	47 IS REPEALED AND RE	ENACTED TO READ AS
2	FOLLOWS:			
3	The Forty-seventh	Representat	ive District shall consist of the	e following territory:
4				CENSUS
5	COUNTY	PREC SECT	NAME	TRACT BLCK SECT
6	<u>JEFFERSON</u>			
7	JEFFERSON	F108	PRECINCT 108 33 DISTRICT	
8	<u>IEFF</u> ERSON	F108	PRECINCT 108 33 DISTRICT	010401 120B
9	<u>IEFFERSON</u>	F108	PRECINCT 108 33 DISTRICT	010401 122
10	<u>IEFFERSON</u>	F108	PRECINCT 108 33 DISTRICT	010401 125
11	<u>IEFFERSON</u>	F108	PRECINCT 108 33 DISTRICT	010401 126
12	<u>JEFFERSON</u>	F108	PRECINCT 108 33 DISTRICT	010401 127
13	<u>IEFFERSON</u>	F108	PRECINCT 108 33 DISTRICT	010401 128
14	<u>IEFFERSON</u>	F108	PRECINCT 108 33 DISTRICT	<u>010401 131</u>
15	<u>IEFFERSON</u>	F108	PRECINCT 108 33 DISTRICT	010401 132
16	<u> JEFFERSON</u>	F108	PRECINCT 108 33 DISTRICT	010401 133
17	<u>IEFFERSON</u>	F108	PRECINCT 108 33 DISTRICT	010401 201B
18	<u>IEFFERSON</u>	F108	PRECINCT 108 33 DISTRICT	010401 201C
19	IEFFERSON	F108	PRECINCT 108 33 DISTRICT	010401 211
20	<u>JEFFERSON</u>	F108	PRECINCT 108 33 DISTRICT	<u>010401 224</u>
21	<u>IEFFERSON</u>	F108	PRECINCT 108 33 DISTRICT	010401 225B
22	<u>IEFFERSON</u>	F108	PRECINCT 108 33 DISTRICT	010401 225C
23	<u>IEFFERSON</u>	F108	PRECINCT 108 33 DISTRICT	<u>010401 226</u>
24	<u>JEFFERSON</u>	F108	PRECINCT 108 33 DISTRICT	010401 227B
25	<u>JEFFERSON</u>	F108	PRECINCT 108 33 DISTRICT	010401 299
26	<u>IEFFERSON</u>	R105	PRECINCT 105 47 DISTRICT	
27	<u>JEFFERSON</u>	R106	PRECINCT 106 47 DISTRICT	
,	44 OT 000 IF	0.5/3.6/200		

96 RS BR 1359

48A67362-5797-4699-AB11-E136BF2C53FF: 000303 of 000530

1	<u>IEFFERSON</u>	RIII	PRECINCT 111 47 DISTRICT
2	<u>IEFFERSON</u>	R112	PRECINCT 112 47 DISTRICT
3	<u> JEFFERSON</u>	R113	PRECINCT 113 47 DISTRICT
4	<u> JEFFERSON</u>	R114	PRECINCT 114 47 DISTRICT
5	<u>IEFFERSON</u>	R115	PRECINCT 115 47 DISTRICT
6	JEFFERSON	R116	PRECINCT 116 47 DISTRICT
7	<u>IEFFERSON</u>	R116	PRECINCT 116 47 DISTRICT 010401 106 0201
8	<u> JEFFERSON</u>	R116	PRECINCT 116 47 DISTRICT 010401 107
9	<u>JEFFERSON</u>	R116	PRECINCT 116 47 DISTRICT 010401 108
10	<u>IEFFERSON</u>	R116	PRECINCT 116 47 DISTRICT 010401 109
11	<u>JEFFERSON</u>	R116	PRECINCT 116 47 DISTRICT 010401 110
12	<u>IEFFERSON</u>	R116	PRECINCT 116 47 DISTRICT 010401 111
13	<u>JEFFERSON</u>	R116	PRECINCT 116 47 DISTRICT 010401 112
14	JEFFERSON	R116	PRECINCT 116 47 DISTRICT 010401 115
15	<u>IEFFERSON</u>	R116	PRECINCT 116 47 DISTRICT 010401 116
16	<u>IEFFERSON</u>	R116	PRECINCT 116 47 DISTRICT 010401 117
17	<u>JEFFERSON</u>	R116	PRECINCT 116 47 DISTRICT 010401 118 0201
18	JEFFERSON	R116	PRECINCT 116 47 DISTRICT 010401 121
19	<u> JEFFERSON</u>	RII6	PRECINCT 116 47 DISTRICT 010401 123
20	<u> JEFFERSON</u>	R116	PRECINCT 116 47 DISTRICT 010401 124A 0201
21	<u>IEFFERSON</u>	R116	PRECINCT 116 47 DISTRICT 010401 129A
22	JEFFERSON	R116	PRECINCT 116 47 DISTRICT 010401 130A
23	JEFFERSON	R116	PRECINCT 116 47 DISTRICT 010401 199A
24	JEFFERSON	R116_	PRECINCT 116 47 DISTRICT 010401 503
25	IEFFERSON	R117	PRECINCT 117 47 DISTRICT
26	JEFFERSON	R118	PRECINCT 118 47 DISTRICT
27	JEFFERSON	R119	PRECINCT 119 47 DISTRICT
21	JEFFERSON	NII.	AND THE PROPERTY OF THE PROPER

27	<u> JEFFERSON</u>	F102	PRECINCT 102 33 DIST	RICT
26	<u>IEFFERSON</u>			
25	COUNTY	PREC SE	CT NAME	TRACT BLCK SECT
24				CENSUS
23	The Forty-eigh	th Represent	ative District shall consist	of the following territory:
22	FOLLOWS:			
21	SECTION	48. KRS	5.248 IS REPEALED AN	ID REENACTED TO READ AS
20	<u>JEFFERSON</u>	R139	PRECINCT 139 47 DISTI	RICT
19	<u>JEFFERSON</u>	R138	PRECINCT 138 47 DISTI	RICT
18	<u>IEFFERSON</u>	R137	PRECINCT 137 47 DIST	RICT
17	<u>IEFFERSON</u>	R136	PRECINCT 136 47 DIST	RICT
16	<u>IEFFERSON</u>	R135	PRECINCT 135 47 DIST	RICT
15	<u>JEFFERSON</u>	R134	PRECINCT 134 47 DISTI	RICT
14	<u>JEFFERSON</u>	R133	PRECINCT 133 47 DIST	RICT
13	JEFFERSON	R132	PRECINCT 132 47 DISTI	RICT
12	<u>JEFFERSON</u>	R131	PRECINCT 131 47 DISTI	RICT
11	IEFFERSON	R130_	PRECINCT 130 47 DIST	RICT
10	<i>JEFFERSON</i>	R129	PRECINCT 129 47 DIST	
9	IEFFERSON	R128	PRECINCT 128 47 DIST	_
8	JEFFERSON	R127	PRECINCT 127 47 DIST	
7	JEFFERSON	R126	PRECINCT 126 47 DIST	M.
6	JEFFERSON	R125	PRECINCT 125 47 DIST	
5	JEFFERSON	R124	PRECINCT 124 47 DIST	
3	JEFFERSON	R122 R123	PRECINCT 122 47 DIST	
2	<u>IEFFERSON</u>	<u>R121</u>	PRECINCT 121 47 DIST	
1	<u>JEFFERSON</u>	R120	PRECINCT 120 47 DIST	=
			W	

1	IEFFERSON	F104	PRECINCT 104 33 DISTRICT	
2	<u>IEFFERSON</u>	F105	PRECINCT 105 33 DISTRICT	
3	<u>IEFFERSON</u>	F107	PRECINCT 107 33 DISTRICT	
4	<u>IEFFERSON</u>	S101	PRECINCT 101 48 DISTRICT	
5	JEFFERSON	S102	PRECINCT 102 48 DISTRICT	
6	<u>IEFFERSON</u>	S102	PRECINCT 102 48 DISTRICT 007501 401	
7	<u> JEFFERSON</u>	S102	PRECINCT 102 48 DISTRICT 007501 402B	
8	<u>IEFFERSON</u>	S102	PRECINCT 102 48 DISTRICT 007501 403	
9	<u>JEFFERSON</u>	S102	PRECINCT 102 48 DISTRICT 007501 404	
10	<u>JEFFERSON</u>	S102	PRECINCT 102 48 DISTRICT 007501 405B	
11	<u>IEFFERSON</u>	S102	PRECINCT 102 48 DISTRICT 007501 406A	
12	<u>JEF FERSON</u>	S102	PRECINCT 102 48 DISTRICT 007501 406B	
13	<u>IEFFERSON</u>	S102	PRECINCT 102 48 DISTRICT 007501 407C	
14	<u> JEFFERSON</u>	S102	PRECINCT 102 48 DISTRICT 007501 407D	
15	<u>JEFFERSON</u>	_S102	PRECINCT 102 48 DISTRICT 007501 407E	
16	<u>IEFFERSON</u>	S102	PRECINCT 102 48 DISTRICT 007501 408	
17	<u>JEFFERSON</u>	<u>SI02</u>	PRECINCT 102 48 DISTRICT 007501 409A	
18	<u>IEFFERSON</u>	S102	PRECINCT 102 48 DISTRICT 007501 409B	
19	<u>JEFFERSON</u>	<u>S102</u>	PRECINCT 102 48 DISTRICT 007501 412	
20	<u>IEFFERSON</u>	S102	PRECINCT 102 48 DISTRICT 007501 413	0201
21	IEFFERSON	S102	PRECINCT 102 48 DISTRICT 007501 414	
22	IEFFERSON	_S102_	PRECINCT 102 48 DISTRICT 007501 499	0201
23	IEFFERSON	S102	PRECINCT 102 48 DISTRICT 0077 101D	
24	JEFFERSON	S102	PRECINCT 102 48 DISTRICT 0077 101E	
25	JEFFERSON	S102	PRECINCT 102 48 DISTRICT 0077 212B	
26	JEFFERSON	S102	PRECINCT 102 48 DISTRICT 0077 213B	
27	<u>JEFFERSON</u>	S103	PRECINCT 103 48 DISTRICT	
21	JEFFERSON		2000	

48A67362-5797-4699-AB11-E136BF2C53FF: 000305 of 000530

Filed

1	<u> JEFFERSON</u>	S116	PRECINCT 116 48 DISTRICT	
2	<u>IEFFERSON</u>	S117	PRECINCT 117 48 DISTRICT	
3	<u> JEFFERSON</u>	S118	PRECINCT 118 48 DISTRICT	
4	<u>JEFFERSON</u>	SUI	PRECINCT 119 48 DISTRICT	
5	<u>JEFFERSON</u>	S120	PRECINCT 120 48 DISTRICT	- 8 - 16
6	<u>JEFFERSON</u>	S121	PRECINCT 121 48 DISTRICT	
7	<u>JEFFERSON</u>	S122	PRECINCT 122 48 DISTRICT	
8	<u> JEFFERSON</u>	S126	PRECINCT 126 48 DISTRICT	
9	<u>IEFFERSON</u>	S128	PRECINCT 128 48 DISTRICT	
10	<u>JEFFERSON</u>	<u>\$129</u>	PRECINCT 129 48 DISTRICT	
11	<u> JEFFERSON</u>	S130	PRECINCT 130 48 DISTRICT	
12	<u>IEFFERSON</u>	<u> </u>	PRECINCT 131 48 DISTRICT	
13	SECTION	1 49. KRS	5.249 IS REPEALED AND R	REENACTED TO READ AS
14	FOLLOWS:			
15	The Forty-nint	h Representa	tive District shall consist of the	e following territory:
16				CENSUS
17	COUNTY	PREC_SI	CT NAME	TRACT BLCK SECT
18	BULLITT			
19	BULLITT	AIOI	SHEPHERDSVILLE #1	
20	BULLITT	A103	SHEPHERDSVILLE #3	
21	BULLITT	A104	PLEASANT GROVE #4	
22	BULLITT	A106	SHEPERDSVILLE #2A	
23	BULLITT	A108	BROOKS #12A	
24	BULLITT	B101	MT, WASHINGTON #7	
	BULLITT	B102	MT. WASHINGTON #8	
25		B103	MT. WASHINGTON #9	
26	BULLITT	B104	MT. WASHINGTON #10	
27	BULLITT	<u> </u>	WILL THOUSANT GROWN	

96 RS BR 1359

1	BULLITT	B105	ZONETON #11	
2	BULLITT	B106	ZONETON #11A	
3	BULLITT	B107	MT. WASHINGTON #9-A	
4	BULLITT	B108	MT. WASHINGTON #8A	
5	BULLITT	B109	MT. WASHINGTON #7-A	
6	BULLITT	B110	MT. WASHINGTON #9-NORTH	
7	BULLITT	B111	MT. WASHINGTON #9-B	
8	BULLITT	B112	ZONETON #11-B	
9	BULLITT	C101	HEBRON #5	
10	BULLITT	C102	MARYVILLE #6	
11	BULLITT	C104	MARYVILLE SOUTH #19	
12	BULLITT	C105	HEBRON #5A	
13	BULLITT	C106	HEBRON #5B	
14	BULLITT	C107	MARYVILLE #6A	
15	BULLITT	D104	SALT RIVER #17	
16	BULLITT	D105	CEDAR GROVE #18	
17	BULLITT	D107	CEDAR GROVE #18A	
18	BULLITT	D108	SHEPHERDSVILLE #2	
19	BULLITT	D109	SHEPHERDSVILLE #2-NORTH	
20	SECTION 5	0. KRS 5.2	250 IS REPEALED AND REE	NACTED TO READ AS
21	FOLLOWS:	100		
22	The Fiftieth Repr	esentative Di	strict shall consist of the follow	ing territory:
23				CENSUS-
24	COUNTY	PREC SECT	NAME	TRACT BLCK SECT
25	BULLITT			
26	BULLITT	A105	CUPIO #13	
27	BULLITT	A107	BROOKS #12	

22-CI-00047 BR135900.100-1359 22-CI-00047

1	BULLITT	D101	LEBANON JUNCTION #14
2	BULLITT	D102	LEBANON JUNCTION #15
3	BULLITT	_D103	BERNHEIM #16
4	BULLITT	_D106	BERNHEIM #16A
5	BULLITT	X001	FORT KNOX MILITARY RES.
6	BULLITT	X002	FORT KNOX MILITARY RES.
7	BULLITT	X003	FORT KNOX MILITARY RES.
8	BULLITT	X004	FORT KNOX MILITARY RES.
9	BULLITT	X005	FORT KNOX MILITARY RES.
10	BULLITT	X006	FORT KNOX MILITARY RES.
11	BULLITT	<u> X007</u>	FORT KNOX MILITARY RES.
12	BULLITT	X008	FORT KNOX MILITARY RES.
13	BULLITT	X009	FORT KNOX MILITARY RES.
14	BULLITT	X010	FORT KNOX MILITARY RES.
15	BULLITT	X011	FORT KNOX MILITARY RES.
16	BULLITT	X012	FORT KNOX MILITARY RES.
17	BULLITT	X013	FORT KNOX MILITARY RES.
18	BULLITT	X014	FORT KNOX MILITARY RES.
19	BULLITT	X015	FORT KNOX MILITARY RES.
20	BULLITT	X016	FORT KNOX MILITARY RES.
21	BULLITT	X017	FORT KNOX MILITARY RES.
22	BULLITT	X018	FORT KNOX MILITARY RES.
23	BULLITT	X019	FORT KNOX MILITARY RES.
24	BULLITT	X020	FORT KNOX MILITARY RES.
25	BULLITT	X021	FORT KNOX MILITARY RES.
26	BULLITT	X022	FORT KNOX MILITARY RES.
27	BULLITT	X023	FORT KNOX MILITARY RES.

Filed

96 RS BR 1359

1	BULLITT X024 FORT KNOX MILITARY RES.
2	BULLITT X025 FORT KNOX MILITARY RES.
3	BULLITT X026 FORT KNOX MILITARY RES.
4	BULLITT X027 FORT KNOX MILITARY RES.
5	BULLITT X028 FORT KNOX MILITARY RES.
6	BULLITT X029 FORT KNOX MILITARY RES.
7	BULLITT X030 FORT KNOX MILITARY RES.
8	<u>HARDIN</u>
9	HARDIN X018 FORT KNOX MILITARY RES.
10	HARDIN X019 FORT KNOX MILITARY RES.
11	<u>NELSON</u>
12	SECTION 51. KRS 5.251 IS REPEALED AND REENACTED TO READ AS
13	FOLLOWS:
14	The Fifty-first Representative District shall consist of the following territory:
15	CENSUS
16	COUNTY PREC SECT NAME TRACT BLCK SECT
17	ADAIR
18	TAYLOR
19	SECTION 52. KRS 5.252 IS REPEALED AND REENACTED TO READ AS
20	FOLLOWS:
21	The Fifty-second Representative District shall consist of the following territory:
22	CENSUS
23	COUNTY PREC SECT NAME TRACT BLCK SECT
24	CASEY
25	LINCOLN
26	PULASKI
27	PULASKI A101 HICKORYNUT # 19

05/16/2022

1	PULASKI	A101	HICKORYNUT # 19	9903	101	0202
2	PULASKI	A101	HICKORYNUT # 19	9903	103	0201
3	<u>PULASKI</u>	A101	HICKORYNUT # 19	9903	104	0202
4	<u>PULASKI</u>	A108	FALL BRANCH			
5	PULASKI	A108	FALL BRANCH	9903	105	0301
6	PULASKI	A108	FALL BRANCH	9903	107	0201
7	<u>PULASKI</u>	B102	CLIFTY			
8	PULASKI	B102	CLIFTY	9902	125B	0504
9	PULASKI	B102	CLIFTY	9902	301	0302
10	PULASKI	B102	CLIFTY	9902	307	0201
11	PULASKI	B103	ANSEL			
12	<u>PULASKI</u>	B104	SCIENCE HILL #22			
13	<u>PULASKI</u>	<u>B104</u>	SCIENCE HILL #22	9902	125B	<u>0505</u>
14	PULASKI	B104	SCIENCE HILL #22	9902	137	0201
15	<u>PULASKI</u>	B104	SCIENCE HILL #22	9902	139	0202
16	<u>PULASKI</u>	B104	SCIENCE HILL #22	9902	<u> 140B</u>	
17	PULASKI	B104	SCIENCE HILL #22	9902	307	0202
18	PULASKI	B105	SCIENCE HILL #23			
19	PULASKI	<u>B105</u>	SCIENCE HILL #23	9902	136	0201
20	PULASKI	B106	MT ZION			
21	<u>PULASKI</u>	B107	BUNCOMBE			
22	PULASKI	B107	BUNCOMBE	9901	250	0202
23	PULASKI	B107	BUNCOMBE	9901	251	0202
24	PULASKI	B107	BUNCOMBE	9901	252	0201
25	PULASKI	B107	BUNCOMBE	9901	254	0202
26	PULASKI	B107	BUNCOMBE	9901	260	0202
27	PULASKI	B107	BUNCOMBE	9901	341	0401

22-CI-00047

96 RS BR 1359

1	PULASKI	B107	BUNCOMBE	9901 343	0201
2	PULASKI	B107	BUNCOMBE	9901 344	
3	PULASKI	B107	BUNCOMBE	9901 345	
4	PULASKI	B107	BUNCOMBE	9901 346	0201
5	<u>PULASKI</u>	B107	BUNCOMBE	9901 350	
6	PULASKI	B107	BUNCOMBE	9902 101	
7	PULASKI	B107	BUNCOMBE	9902 102	
8	PULASKI	B107	BUNCOMBE	9902 103	
9	PULASKI	B107	BUNCOMBE	9902 104	
10	PULASKI	B107	BUNCOMBE	9902 105	
11	PULASKI	B107	BUNCOMBE	9902 106	0201
12	<u>PULASKI</u>	B107	BUNCOMBE	9902 107	0202
13	PULASKI	B107	BUNCOMBE	9902 108	
14	PULASKI	B107	BUNCOMBE	9902 109	
15	<u>PULASKI</u>	B107	BUNCOMBE	9902 110	
16	PULASKI	B107	BUNCOMBE	9902 111	
17	<u>PULASKI</u>	B107	BUNCOMBE	9902 112	
18	PULASKI	B107	BUNCOMBE	9902 113	
19	<u>PULASKI</u>	B107	BUNCOMBE	9902 114	
20	PULASKI	B107	BUNCOMBE	9902 115	
21	PULASKI	B107	BUNCOMBE	9902 116	
22	PULASKI	B107	BUNCOMBE	9902 117	
23	PULASKI	B107	BUNCOMBE	9902 118	
24	<u>PULASKI</u>	B107	BUNCOMBE	9902 120	
25	<u>PULASKI</u>	B107	BUNCOMBE	9902 121	
26	PULASKI	B107	BUNCOMBE	9902 122	
27	PULASKI	B107	ВИПСОМВЕ	9902 123	
	AA CT 000 I	0.512.411	D.L. 00F 1000	- 111 61 1161 1	

. 05/16/2022

1	PULASKI	B107	BUNCOMBE	9902	124	
2	PULASKI	B107	BUNCOMBE	9902	125B	0502
3	PULASKI	B107	BUNCOMBE	9902	126	
4	PULASKI	B107	BUNCOMBE	9902	127	
5	<u>PULASKI</u>	B107	BUNCOMBE	9902	128	0201
6	PULASKI	B107	BUNCOMBE	9902	130	
7	<u>PULASKI</u>	B107	BUNCOMBE	9902	<u> 131</u>	
8	<u>PULASKI</u>	B107	BUNCOMBE	9902	132	
9	<u>PULASKI</u>	<u>B107</u>	BUNCOMBE	9902	<u>133</u>	
10	<u>PULASKI</u>	B107	BUNCOMBE	9902	<u>134</u>	
11	<u>PULASKI</u>	<u>B107</u>	BUNCOMBE	9902	<u>135</u>	
12	PULASKI	B107	BUNCOMBE	9902	136	0202
13	<u>PULASKI</u>	B107	BUNCOMBE	9902	137	0202
14	<u>PULASKI</u>	B107	BUNCOMBE	9902	138	
15	PULASKI	B107	BUNCOMBE	9902	139	0201
16	PULASKI	B107	BUNCOMBE	9902	301	0303
17	PULASKI	B107	BUNCOMBE	9902	429	0403
18	PULASKI	B107	BUNCOMBE	9902	<u>431</u>	
19	PULASKI	B107	BUNCOMBE	9902	432	0202
20	PULASKI	B107	BUNCOMBE	9902	433	0202
21	PULASKI	B108	EUBANK			
22	PULASKI	<u> </u>	ESTESBURG			
23	PULASKI	<u> </u>	ESTESBURG	9901	119	
24	PULASKI	C101	ESTESBURG	9901	120	
25	PULASKI	C101	ESTESBURG	9901	<u> 121</u>	
26	PULASKI	C101	ESTESBURG	9901	122	
27	PULASKI	C101	ESTESBURG	9901	123	
41						

22-CI-00047

1	<u>PULASKI</u>	C101	ESTESBURG	9901	124
2	PULASKI	C101	ESTESBURG	9901	125
3	<u>PULASKI</u>	C101	ESTESBURG	9901	126
4	PULASKI	C101	ESTESBURG	9901	127
5	<u>PULASKI</u>	C101	ESTESBURG	9901	134
6	PULASKI	C101	ESTESBURG	9901	135
7	PULASKI	C101	ESTESBURG	9901	136
8	PULASKI	C101	ESTESBURG	9901	137
9	PULASKI	C101	ESTESBURG	9901	138
10	PULASKI	C101	ESTESBURG	9901	139
11	<u>PULASKI</u>	C101	ESTESBURG	9901	140
12	PULASKI	C101	ESTESBURG	9901	141
13	PULASKI	<u>C101</u>	ESTESBURG	9901	142
14	PULASKI	C101	ESTESBURG	9901	143
15	PULASKI	C101	ESTESBURG	9901	144
16	PULASKI	C101	ESTESBURG	9901	145
17	PULASKI	C101	ESTESBURG	9901	146
18	PULASKI	C101	ESTESBURG	9901	147
19	<u>PULASKI</u>	C101	ESTESBURG	9901	148
20	PULASKI	C101	ESTESBURG	9901	149
21	PULASKI	C101	ESTESBURG	9901	150
22	PULASKI	C101	ESTESBURG	9901	151
23	PULASKI	C101	ESTESBURG	9901	152
24	PULASKI	C101	<i>ESTESBURG</i>	9901	179
25	PULASKI	C101	ESTESBURG	9901	180
26	PULASKI	C101	ESTESBURG	9901	181
27	PULASKI	C101	ESTESBURG	9901	182
41	LULANA	CIVI	LULASIEURU		702

22-CI-00047

1	PULASKI	C101	ESTESBURG	9901 183	
2	PULASKI	C101	ESTESBURG	9901 184	
3	PULASKI	C101	ESTESBURG	9901 185	0202
4	<u>PULASKI</u>	C101	ESTESBURG	9901 186	0202
5	PULASKI	C101	ESTESBURG	9901 188	0202
6	PULASKI	C101	ESTESBURG	9901 189	0202
7	<u>PULASKI</u>	C101	ESTESBURG	9901 190	
8	PULASKI	C101	ESTESBURG	9901 191	
9	PULASKI	C101	ESTESBURG	9901 192	
10	PULASKI	C101	ESTESBURG	9901 193	
11	PULASKI	C101	ESTESBURG	9901 194	
12	PULASKI	C101	ESTESBURG	9901 195	
13	PULASKI	C101	<u>ESTESBURG</u>	9901 196	
14	PULASKI		ESTESBURG	9901 197	
15	<u>PULASKI</u>	C101	ESTESBURG	9901 201	
16	PULASKI	C101	ESTESBURG	9901 202	
17	PULASKI	C101	ESTESBURG	9901 203	
18	PULASKI	C101	ESTESBURG	9901 204	0202
19	PULASKI	C101	ESTESBURG	9901 234	0202
20	PULASKI	C101	ESTESBURG	9901 235	
21	PULASKI	C101	ESTESBURG	9901 236	
22	<u>PULASKI</u>	C101	ESTESBURG	9901 237	
23	PULASKI	C101	ESTESBURG	9901 238	
24	PULASKI	C101	ESTESBURG	9901 239	0202
25	PULASKI	C101	ESTESBURG	9901 240	0202
26	PULASKI	C101	ESTESBURG	9901 308	
27	PULASKI	C101	ESTESBURG	9901 309	
<i>L</i> !	- VARIAN		22.01	la .	

1	<u>PULASKI</u>	C101	<u>ESTESBURG</u>	9901	<u>310</u>		
2	PULASKI	C101	ESTESBURG	9901	311		
3	PULASKI	C101	ESTESBURG	9901	312		
4	PULASKI	C101	ESTESBURG	9901	<u>313</u>		
5	PULASKI	C101	ESTESBURG	9901	314		
6	PULASKI	C101	ESTESBURG	9901	<u>315</u>		
7	PULASKI	C101	ESTESBURG	9901	316		
8	PULASKI	C101	ESTESBURG	9901	317		
9	<u>PULASKI</u>	C101	ESTESBURG	9901	318		
10	PULASKI	C101	ESTESBURG	9901	<u>319</u>		
11	PULASKI	C101	ESTESBURG	9901	320		
12	<u>PULASKI</u>	C101	ESTESBURG	9901	<u> 321</u>		
13	PULASKI	C101	ESTESBURG	9901	322		
14	PULASKI	C101	ESTESBURG	9901	<u> 323</u>		
15	PULASKI	C101	ESTESBURG	9901	<u> 324</u>		
16	PULASKI	C101	ESTESBURG	9901	341	0403	
17	PULASKI	C101	ESTESBURG	9901	342		
18	SECTIO	N 53. KRS	5.253 IS REPEALED AND	REENACT	ED TO	READ A	S
19	FOLLOWS:						
20	The Fifty-third	d Representati	ive District shall consist of t	he following	territory.	:	
21		170	*		-CENSUS		
22	COUNTY	PREC SE	CT_ NAME		BLCK	_	
23	PULASKI						
24	PULASKI	A101	HICKORYNUT # 19				
25	PULASKI	A101	HICKORYNUT # 19	9903	111	0202	
26	PULASKI	A101	HICKORYNUT # 19	9903	112	760	
27	PULASKI	A101	HICKORYNUT # 19	9903	113	0202	
∠ 1	· · · · · · · · · · · · · · · · · · ·		2022 Amy Feldman, Fr				

1	<u>PULASKI</u>	A101	HICKORYNUT # 19	9903 114	
2	<u>PULASKI</u>	A101	HICKORYNUT # 19	9903 115	
3	PULASKI	A101	HICKORYNUT # 19	9903 116	0202
4	PULASKI	_A101	HICKORYNUT # 19	9903 117	0202
5	PULASKI	A101	HICKORYNUT # 19	9903 118	0202
6	PULASKI	A101	HICKORYNUT # 19	9903 119	
7	PULASKI	A101	HICKORYNUT # 19	9903 127	0202
8	<u>PULASKI</u>	A101	HICKORYNUT # 19	9903 128	0202
9	PULASKI	A101	HICKORYNUT # 19	9903 129	
10	PULASKI	A101	HICKORYNUT # 19	9903 130	
11	PULASKI	A101	HICKORYNUT # 19	9903 131	
12	<u>PULASKI</u>	A101	HICKORYNUT # 19	9903 132	
13	<u>PULASKI</u>	A101	HICKORYNUT # 19	9903 133	
14	<u>PULASKI</u>	_A101	HICKORYNUT # 19	9903 134	
15	PULASKI	A101	HICKORYNUT # 19	9903 135	0201
16	PULASKI	AIOI	HICKORYNUT # 19	9903 136	
17	<u>PULASKI</u>	A101	HICKORYNUT # 19	9903 137	0202
18	<u>PULASKI</u>	A101	HICKORYNUT # 19	9903 162	
19	PULASKI	A101	HICKORYNUT # 19	9903 163	
20	PULASKI	_A101 _	HICKORYNUT # 19	9903 199	
21	PULASKI	A101	HICKORYNUT # 19	9904 199	0201
22	PULASKI	_A106_	OKALONA		
23	PULASKI	A107	HARRISON		
	PULASKI	A108	FALL BRANCH		
24		A108	FALL BRANCH	9903 108	
25	PULASKI			9903 109	
26	PULASKI	A108	FALL BRANCH	9903 110	
27	<u>PULASKI</u>	A108	FALL BRANCH	7703 110	

1	PULASKI	A108	FALL BRANCH	9903 111 0	<u> 201</u>
2	<u>PULASKI</u>	A108	FALL BRANCH	9903 112 0	201
3	PULASKI	A108	FALL BRANCH	9903 116 0	201
4	<u>PULASKI</u>	A108	FALL BRANCH	9903 117 0	201
5	<u>PULASKI</u>	A108	FALL BRANCH	9903 118 0	<u> 201</u>
6	PULASKI	A108	FALL BRANCH	9903 120	
7	PULASKI	A108	FALL BRANCH	9903 121	
8	<u>PULASKI</u>	A108	FALL BRANCH	9903 122	
9	PULASKI	A108	FALL BRANCH	9903 123	
10	<u>PULASKI</u>	A108	FALL BRANCH	9903 124	
11	<u>PULASKI</u>	A108	FALL BRANCH	9903 125	
12	<u>PULASKI</u>	A108	FALL BRANCH	9903 126	
13	PULASKI	A108	FALL BRANCH	9903 127	<u>0201</u>
14	PULASKI	A108	FALL BRANCH	9903 128	0201
15	PULASKI	A108	FALL BRANCH	9903 137	<u>0201</u>
16	<u>PULASKI</u>	A108	FALL BRANCH	9903 138	
17	PULASKI	A108	FALL BRANCH	9903 139	<u>0301</u>
18	PULASKI	A108	FALL BRANCH	9903 140	
19	PULASKI	A108	FALL BRANCH	9903 141	
20	PULASKI	A108	FALL BRANCH	9903 142	
21	PULASKI	A108	FALL BRANCH	9903 143	
22	PULASKI	A108	FALL BRANCH	9903 144	
23	PULASKI	A108	FALL BRANCH	9903 145	
24	PULASKI	A108	FAIL BRANCH	9903 146	
25	PULASKI	A108	FALL BRANCH	9903 147	
	PULASKI	A108	FALL BRANCH	9903 148	
26	PULASKI	A108	FALL BRANCH	9903 149	
27	EULASAL				

05/16/2022

1	PULASKI	A108	FALL BRANCH	9903 150
2	PULASKI	A108	FALL BRANCH	9903 151
3	PULASKI	A108	FALL BRANCH	9903 152
4	<u>PULASKI</u>	A108	FALL BRANCH	9903 153
5	PULASKI	A108	FALL BRANCH	9903 154
6	<u>PULASKI</u>	A108	FALL BRANCH	9903 155
7	PULASKI	A108	FALL BRANCH	9903 156
8	PULASKI	A108	FALL BRANCH	9903 157
9	PULASKI	A108	FALL BRANCH	9903 158
10	PULASKI	A108	FALL BRANCH	9903 159
11	<u>PULASKI</u>	A108	FALL BRANCH	9903 160
12	PULASKI	A108	FALL BRANCH	9903 161
13	PULASKI	A108	FALL BRANCH	9903 202 0301
14	PULASKI	A108	FALL BRANCH	9903 204
15	PULASKI	A108	FALL BRANCH	9903 205
16	PULASKI	A108	FALL BRANCH	9903 206
17	PULASKI	A108	FALL BRANCH	9903 207
18	<u>PULASKI</u>	_A108	FALL BRANCH	9903 208
19	<u>PULASKI</u>	A108	FALL BRANCH	9903 209
20	PULASKI	A108	FALL BRANCH	9903 210
21	PULASKI	A-108	FALL BRANCH	9903 211
22	PULASKI	A108	FALL BRANCH	9903 212
23	PULASKI	A108	FALL BRANCH	9903 213
24	PULASKI	A108	FALL BRANCH	9903 214
25	PULASKI	A108	FALL BRANCH	9903 215
26	PULASKI	A108	FALL BRANCH	9903 216
27	<u>PULASKI</u>	A108	FALL BRANCH	9903 21 7

EXH: 000247 of 000384

1	PULASAI	A108	FALL BRANCH		218	0202
2	PULASKI	A108	FALL BRANCH	9903	229	
3	PULASKI	A108	FALL BRANCH	9903	230	0201
4	<u>PULASKI</u>	A108	FALL BRANCH	9903	231	
5	PULASKI	A108	FALL BRANCH	9903	250	0201
6	PULASKI	A108	FALL BRANCH	9903	<u> 251</u>	
7	PULASKI	A108	FALL BRANCH	9903	<u> 252</u>	
8	PULASKI	A108	FALL BRANCH	9903	253	
9	PULASKI	A108	FALL BRANCH	9903	254	
10	PULASKI	A108	FALL BRANCH	9903	<u> 255</u>	
11	PULASKI	A108	FALL BRANCH	9903	<u> 256</u>	
12	PULASKI	A108	FALL BRANCH	9903	299	
13	PULASKI	A108	FALL BRANCH	9903	299	
14	PULASKI	A109	NAOMI			
15	PULASKI	E104	BOURBON WEST			
16	PULASKI	E104	BOURBON WEST	9905	417	
17	PULASKI	E104	BOURBON WEST	9905	418	
18	<u>PULASKI</u>	E104	BOURBON WEST	9905	419	
19	PULASKI	E104	BOURBON WEST	9905	420	
20	PULASKI	E104	BOURBON WEST	9905	421 =	
21	PULASKI	E104	BOURBON WEST	9905	422	
22	PULASKI	E104	BOURBON WEST	9905	499A	
23	PULASKI	E104	BOURBON WEST	9905	499B	0201
24	<u>PULASKI</u>	E106	GAMBLIN			
25	PULASKI	E107	BRONSTON			
26	PULASKI	E108	SLOANS VALLEY			
27	RUSSELL					

	1	<u>WAYNE</u>				
	2	SECTION 54.	KRS 5.254 IS REPEALED	O AND REENACTI	ED TO	READ AS
	3	FOLLOWS:				
	4	The Fifty-fourth Repr	esentative District shall con	isist of the following	territor	<u>v:</u>
	5			400	CENSUS	
13-3	6	COUNTY PR	EC SECT NAME	TRACT	BLCK	SECT
	7	CARROLL				
	8	HENRY				
	9	<u>OWEN</u>				
	10	TRIMBLE				
	11	SECTION 55.	KRS 5.255 IS REPEALED	O AND REENACT	ED TO	READ AS
	12	FOLLOWS:				
	13	The Fifty-fifth Repres	entative District shall cons	ist of the following t	erritory:	
	14			-	CENSUS	
	15	COUNTY PR	EC SECT NAME	TRACT	BLCK	SECT
	16	<u>ANDERSON</u>				
	17	FRANKLIN				
	18	FRANKLIN EIG	07 EVERGREEN			
	19	FRANKLIN EIG	07 EVERGREEN	0710	105	0202
	20	FRANKLIN EIG	07 EVERGREEN	0710	401	0303
	21	FRANKLIN EIG	07 EVERGREEN	0710	417	0202
	22	FRANKLIN EL	GREEN WILSON			
	23	FRANKLIN FI	07 SOUTH BENSON			
	24	<u>MERCER</u>				
	25	SECTION 56.	KRS 5.256 IS REPEALE	D AND REENACT	ED TO	READ AS
	26	FOLLOWS:				
	27	The Fifty-sixth Repre	sentative District shall con	sist of the following	<u>territory</u>	<u>:</u>

Filed

Filed

1				CENSUS	=
2	COUNTY	PREC SECT	NAME	TRACT BLCK	SECT
3	<u>FAYETTE</u>				
4	FAYETTE	A102	BARKER		
5	FAYETTE	A104	BELL SCHOOL HOUSE		
6	FAYETTE	A104	BELL SCHOOL HOUSE	<u>0037 217</u>	
7	FAYETTE	A104	BELL SCHOOL HOUSE	0037 223	
8	FAYETTE	A104	BELL SCHOOL HOUSE	0037 224	
9	FAYETTE	A104	BELL SCHOOL HOUSE	0037 226	
10	FAYETTE	A104	BELL SCHOOL HOUSE	0037 227	
1 1	FAYETTE	A104	BELL SCHOOL HOUSE	0037 228	
12	FAYETTE	A104	BELL SCHOOL HOUSE	0037 229	
13	FAYETTE	A104	BELL SCHOOL HOUSE	0037 230	
14	FAYETTE	A104	BELL SCHOOL HOUSE	0037 231	
15	FAYETTE	A104	BELL SCHOOL HOUSE	0037 274	
l 6	FAYETTE	A104	BELL SCHOOL HOUSE	0037 275	
17	FAYETTE	A104	BELL SCHOOL HOUSE	0037 276	
18	FAYETTE	A104	BELL SCHOOL HOUSE	0037 277	
19	<u>FAYETTE</u>	<u>A</u> 104	BELL SCHOOL HOUSE	0037 278	
20	FAYETTE	A104	BELL SCHOOL HOUSE	0037 279	
21	FAYETTE	A104	BELL SCHOOL HOUSE	0037 280	
22	FAYETTE	A104	BELL SCHOOL HOUSE	0037 281	
23	FAYETTE	A104	BELL SCHOOL HOUSE	0037 282	
24	FAYETTE	A104	BELL SCHOOL HOUSE	0037 283	
25	FAYETTE	A104	BELL SCHOOL HOUSE	0037 284	
26	FAYETTE	A104	BELL SCHOOL HOUSE	0037 285	
27	<u>FAYETTE</u>	A104	BELL SCHOOL HOUSE	0037 286	

1	FAYETTE	A104	BELL SCHOOL HOUSE	0037	287
2	<u>FAYETTE</u>	A104	BELL SCHOOL HOUSE	0037	288
3	FAYETTE	A104	BELL SCHOOL HOUSE	0037	<u> 289</u>
4	<u>FAYETTE</u>	A104_	BELL SCHOOL HOUSE	0037	<u> 290</u>
5	FAYETTE	A104	BELL SCHOOL HOUSE	0037	<u> 291</u>
6	FAYETTE	A104	BELL SCHOOL HOUSE	0037	292
7	<u>FAYETTE</u>	A104	BELL SCHOOL HOUSE	0037	293
8	FAYETTE	A104	BELL SCHOOL HOUSE	0037	294
9	<u>FAYETTE</u>	A104	BELL SCHOOL HOUSE	0037	295
10	FAYETTE	A104	BELL SCHOOL HOUSE	0037	<u> 296</u>
11	FAYETTE	A104	BELL SCHOOL HOUSE	0037	<u> 297</u>
12	FAYETTE	A104	BELL SCHOOL HOUSE	0037	325
13	FAYETTE	A104	BELL SCHOOL HOUSE	0037	<u>326</u>
14	FAYETTE	A104	BELL SCHOOL HOUSE	0037	327
15	<u> FAYETTE</u>	A104	BELL SCHOOL HOUSE	0037	328
16	FAYETTE	A104	BELL SCHOOL HOUSE	0037	329
17	<u>FAYETTE</u>	A104	BELL SCHOOL HOUSE	0037	<u>330</u>
18	FAYETTE	A104	BELL SCHOOL HOUSE	0037	<u>331</u>
19	FAYETTE	A104	BELL SCHOOL HOUSE	0037	332
20	FAYETTE	A104	BELL SCHOOL HOUSE	0037	<u>333</u>
21	FAYETTE	A104	BELL SCHOOL HOUSE	0037	<u>334</u>
22	FAYETTE	A104	BELL SCHOOL HOUSE	0037	<u> 335</u>
23	FAYETTE	A104	BELL SCHOOL HOUSE	0037	<i>336</i>
24	FAYETTE	A104	BELL SCHOOL HOUSE	0037	<i>337</i>
25	FAYETTE	A104	BELL SCHOOL HOUSE	0037	<i>338</i>
26	FAYETTE	A104	BELL SCHOOL HOUSE	0037	339
27	FAYETTE	A104	BELL SCHOOL HOUSE	0037	340
			Da as 249 of 292		

323 of 000530
53FF: 000
E-S6BF2C
1699-AB11
362-5797-4
48A67
U

EXH: 000251 of 000384

1 2 3 4 5 6 7 8 9	FAYETTE FAYETTE	A104 A104 A106 A109 A109 A109 A109 A114 A114 A114 A118 A128	BELL SCHOOL HOUSE BELL SCHOOL HOUSE CARDINAL VALLEY DOUGLAS-WASHINGTON DOUGLAS-WASHINGTON DOUGLAS-WASHINGTON GIBSON PARK GIBSON PARK HOLIDAY HILLS	0037 341 0037 342 0011 314 0011 318 0011 330 0019 101	0404
3 4 5 6 7 8	FAYETTE	A106 A109 A109 A109 A109 A114 A114 A114 A118	CARDINAL VALLEY DOUGLAS-WASHINGTON DOUGLAS-WASHINGTON DOUGLAS-WASHINGTON DOUGLAS-WASHINGTON GIBSON PARK GIBSON PARK GIBSON PARK	0011 314 0011 318 0011 330	0404
4 5 6 7 8 9	FAYETTE	A109 A109 A109 A109 A114 A114 A114 A118	DOUGLAS-WASHINGTON DOUGLAS-WASHINGTON DOUGLAS-WASHINGTON DOUGLAS-WASHINGTON GIBSON PARK GIBSON PARK GIBSON PARK	0011 318 0011 330 0019 101	0404
5 6 7 8	FAYETTE	A109 A109 A109 A114 A114 A114 A118	DOUGLAS-WASHINGTON DOUGLAS-WASHINGTON DOUGLAS-WASHINGTON GIBSON PARK GIBSON PARK GIBSON PARK	0011 318 0011 330 0019 101	<u>0404</u>
6 7 8 9	FAYETTE FAYETTE FAYETTE FAYETTE FAYETTE FAYETTE FAYETTE FAYETTE	A109 A109 A114 A114 A114 A118	DOUGLAS-WASHINGTON DOUGLAS-WASHINGTON GIBSON PARK GIBSON PARK GIBSON PARK	0011 318 0011 330 0019 101	0404
7 8 9	FAYETTE FAYETTE FAYETTE FAYETTE FAYETTE FAYETTE FAYETTE	A109 A114 A114 A114 A118	DOUGLAS-WASHINGTON GIBSON PARK GIBSON PARK GIBSON PARK	0011 330	0404
8	FAYETTE FAYETTE FAYETTE FAYETTE FAYETTE	A114 A114 A114 A118	GIBSON PARK GIBSON PARK GIBSON PARK	0019 101	<u>0404</u>
9	FAYETTE FAYETTE FAYETTE FAYETTE	A114 A114 A118	GIBSON PARK GIBSON PARK		<u>0404</u>
	FAYETTE FAYETTE	A114 A118	GIBSON PARK		0404
10	FAYETTE FAYETTE	AII8		0019 114	
	FAYETTE		HOLIDAY HILLS		
11		A128			
12	27 4 2 FERRAL T-		<u>MEADOWTHORPE</u>		
13	<u>FAYETTE</u>	<u> </u>	<u>OXFORD</u>		
14	FAYETTE	A132	PINE MEADOWS		
15	FAYETTE	A132	PINE MEADOWS	0019 101	0403
16	<u>FAYETTE</u>	A132	PINE MEADOWS	0019 103	
17	FAYETTE	A132	PINE MEADOWS	0019 104	
18	FAYETTE	A132	PINE MEADOWS	0019 108	
19	FAYETTE	A132	PINE MEADOWS	0019 117	0202
20	FAYETTE	A132	PINE MEADOWS	0019 122	
21	FAYETTE	A132	PINE MEADOWS	0019 123	
22	FAYETTE	A133	<u>PRESTON INN</u>		
23	FAYETTE	A133	PRESTON INN	0001 103	
24	FAYETTE	A133	PRESTON INN	0001 104	
25	<u>FAYETTE</u>	A133	PRESTON INN	0001 107	
26	FAYETTE	A133	PRESTON INN	0001 108	
27	FAYETTE	A133	PRESTON INN	0001 109	
			Page 240 of 382		

96 RS BR 1359

FAYETTE A133 PRESTON INN 0001 1 117 FAYETTE 2 A133 PRESTON INN 0001 119 3 **FAYETTE** A140 **VERSAILLES RD** 4 FAYETTE A143 **WEST MAIN FAYETTE WOLF RUN** 5 A145 0026 **FAYETTE** A145 **WOLF RUN** 405 6 0026 7 **FAYETTE** A145 **WOLF RUN** 406 0026 8 FAYETTE A145 **WOLF RUN** 502 9 A145 **WOLF RUN** 0026 *503* FAYETTE 10 **FAYETTE** A145 **WOLF RUN** 0026 504 0201 **WOLF RUN** 0026 605 0202 11 **FAYETTE** A145 A146 TRIANGLE PARK 12 **FAYETTE** TRIANGLE PARK 0001 *703* A146 13 **FAYETTE** TRIANGLE PARK 0001 704 **FAYETTE** A146 14 0001 TRIANGLE PARK *705* 15 **FAYETTE** A146 0001 16 **FAYETTE** A146 TRIANGLE PARK 720 0001 721 TRIANGLE PARK **FAYETTE** A146 17 0001 803 18 **FAYETTE** A146 TRIANGLE PARK 0001 804 19 **FAYETTE** A146 TRIANGLE PARK 0001 807 TRIANGLE PARK **FAYETTE** A146 20 0001 809 21 **FAYETTE** A146 <u>TRIANGLE PARK</u> 0001 812 TRIANGLE PARK 22 **FAYETTE** A146 101 0009 23 **FAYETTE** A146 TRIANGLE PARK 0009 102 TRIANGLE PARK **FAYETTE** A146 24 103 0009 25 **FAYETTE** A146 TRIANGLE PARK TRIANGLE PARK 0009 104 A146 **FAYETTE** 26 0009 105 TRIANGLE PARK **FAYETTE** A146 27

48A67362-5797-4699-AB11-E136BF2C53FF: 000325 of 000530

EXH: 000253 of 000384

1	FAYETTE	A146	TRIANGLE PARK	0009 106	
2	FAYETTE	A146	TRIANGLE PARK	0009 107	
3	FAYETTE	A146	TRIANGLE PARK	0009 108	
4	FAYETTE	A146	TRIANGLE PARK	0009 201	
5	FAYETTE	A146	TRIANGLE PARK	0009 202	
6	FAYETTE	A146	TRIANGLE PARK	0009 203	
7	FAYETTE	A146	TRIANGLE PARK	0009 204	
8	<u>FAYETTE</u>	A146	TRIANGLE PARK	0009 205	
9	FAYETTE	A146	TRIANGLE PARK	0009 206	
10	<u>FAYETT E</u>	A146	TRIANGLE PARK	0009 207	
11	<u>FAYETTE</u>	A146	TRIANGLE PARK	0009 208	
12	FAYETTE	A146	TRIANGLE PARK	0009 209	
13	FAYETTE	A146	TRIANGLE PARK	0009 213	
14	FAYETTE	A146	TRIANGLE PARK	0009 214	
15	FAYETTE	A146	TRIANGLE PARK	0009 215	
16	FAYETTE	A146	TRIANGLE PARK	0009 216	
17	FAYETTĒ	A146	TRIANGLE PARK	0009 407	
18	FAYETTE	A146	TRIANGLE PARK	0009 408	
19	FAYETTE	A146	TRIANGLE PARK	0009 501	
20	FAYETTE	A146	TRIANGLE PARK	0009 502	
21	FAYETTE	A146	TRIANGLE PARK	0009 503	
22	FAYETTE	A146	TRIANGLE PARK	0009 504	0202
23	FAYETTE	A146	TRIANGLE PARK	0009 505	0202
24	FAYETTE	A146	TRIANGLE PARK	0009 511	0202
25	FAYETTE	A146	TRIANGLE PARK	0009 512	0202
26	FAYETTE	B109	FAIRGROUNDS		
27	FAYETTE	C131	LAWRENCE		

05/16/2022

Filed

1	FAYETTE	C[3]	LAWRENCE		0009	515	0202
2	<u>WOODFORD</u>						
3	SECTION S	57. KRS 5.	257 IS REPEALED A	ND REI	ENACTI	ED TO	READ AS
4	FOLLOWS:			10 S			
5	The Fifty-seventh	<u>Representat</u>	ive District shall consi	st of the	followin	<u>e territo</u>	rry:
6						CENSUS	
7	COUNTY	PREC SECT	NAME		TRACT	BLCK	_SECT
8	<u>FRANKLIN</u>						
9	FRANKLIN	A101	COURT HOUSE				
10	FRANKLIN	A103	VOGLER-COLEMAN				
11	FRANKLIN	A105	BRIDGE-GLENNS				
12	FRANKLIN	A107	CAPITOL				
13	FRANKLIN	A108	HICKORY HILLS				
14	FRANKLIN	B101	IETT_				
15	FRANKLIN	B102	COUNTRY CLUB				
16	FRANKLIN	B103	<u>SUNSET</u>				
17	FRANKLIN	B104 0201	GREEN HILL				
18	FRANKLIN	B104 0202	GREEN HILL				
19	FRANKLIN	B105	FRANKLIN HEIGHTS				
20	FRANKLIN	B108	TIERRA LINDA				
21	FRANKLIN	B109	BELLVIEW		V = 22		
22	FRANKLIN	C101	<u>SWALLOWFIELD</u>				
23	FRANKLIN	C102	OWENTON ROAD				20
24	FRANKLIN	C103	PEAKS MILL				35_
25	FRANKLIN	C104	SWITZER				
26	FRANKLIN	C105	ARNOLD				
27	FRANKLIN	C106	<u>SCRUGGS</u>				

48A67362-5797-4699-AB11-E136BF2C53FF: 000327 of 000530

EXH: 000255 of 000384

1	FRANKLIN	C108	FORKS OF ELKHORN			
2	FRANKLIN	C109 0201	RIDGEVIEW			
3	FRANKLIN	C109 0202	RIDGEVIEW			
4	FRANKLIN	C110	RUSSELL			
5	FRANKLIN	D105	<u>GLENWOOD</u>			
6	FRANKLIN	D106	GAINS-HOLMES			
7	FRANKLIN	D108	THORN HILL			
8	FRANKLIN	D109	<u>FAIRVIEW</u>			
9	FRANKLIN	D110	CRESTWOOD	88		
10	FRANKLIN	D111	SCHENKEL LN			
11	FRANKLIN	E102	FARMDALE			
12	FRANKLIN	E103	CLOVERDALE			
13	FRANKLIN	E104	<u>THISTLETON</u>			
14	FRANKLIN	E107	<u>EVERGREEN</u>			
15	FRANKLIN	E107	EVERGREEN	0710	201	0201
16	FRANKLIN	E107	EVERGREEN	0710	202	
17	FRANKLIN	E107	EVERGREEN	0710	203	
18	FRANKLIN	E107	EVERGREEN	0710	204	
19	FRANKLIN	E107	EVERGREEN	0710	205	
20	FRANKLIN	E107	EVERGREEN	0710	206	
21	FRANKLIN	E107	EVERGREEN	0710	207	
22	FRANKLIN	E107	EVERGREEN	0710	208	
23	FRANKLIN	E107	EVERGREEN	0710	209	
24	FRANKLIN	E107	EVERGREEN	0710	210	
25	FRANKLIN	E107	EVERGREEN	0710	211	
26	FRANKLIN	E107	EVERGREEN	0710	212	
27	FRANKLIN	E107	EVERGREEN	0710	213	

05/16/2022

1	FRANKLIN	E107	EVERGRÉEN	0710 2	14
2	FRANKLIN	E107	EVERGREEN	0710 21	<u>5</u>
3	FRANKLIN	E108 02	OI COLLINS LANE		
4	FRANKLIN	E108 02	02 COLLINS LANE		
5	FRANKLIN	E109	<u>WESTGATE</u>		
6	FRANKLIN	E110	NORTH WESTGATE		
7	FRANKLIN	F103	ST JOHN		
8	FRANKLIN	F103	ST JOHN	0711 41	IA 0202
9	FRANKLIN	F104	BELLEPOINT		
10	FRANKLIN	F104	BELLEPOINT	0704 10	7A
11	FRANKLIN	F104	BELLEPOINT	0704 10	<u>8A</u>
12	FRANKLIN	F104	BELLEPOINT	0704 10	<u>94</u>
13	FRANKLIN	F104	BELLEPOINT	0704 11	24
14	FRANKLIN	F104	BELLEPOINT	0704 11	0 <u>B</u>
15	FRANKLIN	F104_	BELLEPOINT	0704 11:	5 <u>4</u>
16	FRANKLIN	F104	BELLEPOINT	0704 11:	5 <u>B</u>
17	FRANKLIN	F104	BELLEPOINT	0704 110	٤
18	FRANKLIN	F104	BELLEPOINT	0704 117	Z =
19	FRANKLIN	F104	BELLEPOINT	0704 118	È
20	FRANKLIN	F104	BELLEPOINT	0704 115	2
21	FRANKLIN	E104	BELLEPOINT	0704 120	2 14
22	FRANKLIN	F104	BELLEPOINT	0704 121	
23	FRANKLIN	F104	BELLEPOINT	0704 122	<u>.</u>
24	FRANKLIN	F104	BELLEPOINT	0704 123	
25	FRANKLIN	F104	BELLEPOINT	0704 199	A
26	FRANKLIN	F104	BELLEPOINT	0704 201	0302
27	FRANKLIN	F104	BELLEPOINT	0705 101	III O

48A67362-5797-4699-AB11-E136BF2C53FF: 000329 of 000530

1	FRANKLIN	F104	BELLEPOINT	0705 102	0201
2	FRANKLIN	F104	BELLEPOINT	0705 199A	0301
3	FRANKLIN	F104	BELLEPOINT	0705 199B	
4	FRANKLIN	F104	BELLEPOINT	0711 410A	
5	FRANKLIN	F104	BELLEPOINT	0711 411A	0201
6	FRANKLIN	F104	BELLEPOINT	0711 412	
7	FRANKLIN	F104	BELLEPOINT	<u>0711 413</u>	
8	FRANKLIN	F104	BELLEPOINT	0711 414	
9	FRANKLIN	F104	BELLEPOINT	0711 415	
10	FRANKLIN	F104	BELLEPOINT	0711 416	
11	FRANKLIN	F104	BELLEPOINT	0711 417	
12	FRANKLIN	F104	BELLEPOINT	<u>0711 418</u>	
13	FRANKLIN	F104	BELLEPOINT	0711 419	
14	FRANKLIN	F104	BELLEPOINT	0711 420	
15	FRANKLIN	F104	BELLEPOINT	<u>0711 421</u>	
16	FRANKLIN	F104	BELLEPOINT	0711 422	
17	FRANKLIN	F104	BELLEPOINT	0711 499A	
18	FRANKLIN	F104	BELLEPOINT	0711 499B	
19	FRANKLIN	F104	BELLEPOINT	0711 499E	
20	FRANKLIN	F105	LOUISVILLE ROAD		
21	FRANKLIN	F105	LOUISVILLE ROAD	0704 223A	0302
22	FRANKLIN	F105	LOUISVILLE ROAD	0704 223C	
23	FRANKLIN	F105	LOUISVILLE ROAD	0704 223E	0201
24	FRANKLIN	F105	LOUISVILLE ROAD	0704 225B	
25	FRANKLIN	F105	LOUISVILLE ROAD	0704 226	
26	FRANKLIN	F105	LOUISVILLE ROAD	0704 299	
27	FRANKLIN	F105	LOUISVILLE ROAD	0704 310B	

1	FRANKLIN	F105	LOUISVILLE ROAD	0704	703A	0302
2	FRANKLIN	F105	LOUISVILLE ROAD	0704	703A	0303
3	FRANKLIN	F105	LOUISVILLE ROAD	0704	703B	
4	FRANKLIN	F105	LOUISVILLE ROAD	0711	218	
5	FRANKLIN	F105	LOUISVILLE ROAD	0711	219	
5	FRANKLIN	F105	LOUISVILLE ROAD	0711	220B	0201
7	FRANKLIN	F105	LOUISVILLE ROAD	0711	221	
3	FRANKLIN	F105	LOUISVILLE ROAD	0711	222	
)	FRANKLIN	F105	LOUISVILLE ROAD	0711	223	
	FRANKLIN	F105	LOUISVILLE ROAD	0711	224	
	FRANKLIN	F105	LOUISVILLE ROAD	0711	225	
	FRANKLIN	F105	LOUISVILLE ROAD	0711	226	
	FRANKLIN	F105	LOUISVILLE ROAD	0711	227	
	FRANKLIN	F105	LOUISVILLE ROAD	0711	230	
	FRANKLIN	F105	LOUISVILLE ROAD	0711	231	
	FRANKLIN	F106	CHOATEVILLE			
	FRANKLIN	F106	CHOATEVILLE	0704	203A	0301
	FRANKLIN	F106	CHOATEVILLE	0704	203A	0303
	FRANKLIN	F106	CHOATEVILLE	0704	223A	0301
	FRANKLIN	F106	CHOATEVILLE	0704	223E	0202
	FRANKLIN	F106	CHOATEVILLE	0711	208A	0201
	FRANKLIN	F106	CHOATEVILLE	0711	209A	0201
	SECTION	58. KRS	5.258 IS REPEALED AND	REENACT	ED TO	READ
	FOLLOWS:			0_		
	The Fifty-eight	h Represent	ative District shall consist of	the followin	g territo	ry:
		<u> </u>			CENSU	
	COUNTY	DDEC CI	CCT NAME	TRACI	BLCK	SECT

1	FRANKLIN			
2	FRANKLIN	F101	BALD KNOB	
3	FRANKLIN	F103	ST JOHN	
4	FRANKLIN	F103	ST JOHN	0704 101
5	FRANKLIN	F103	ST JOHN	0704 103
6	FRANKLIN	F103	ST JOHN	0704 104
7	FRANKLIN	F103	ST JOHN	0704 105
8	FRANKLIN	F103	ST JOHN	0704 106
9	FRANKLIN	F103	ST JOHN	0704 107B
10	FRANKLIN	F103	ST IOHN	0704 108B
11	FRANKLIN	F103	ST JOHN	0704 109B
12	FRANKLIN	F103	ST JOHN	0704 112
13	FRANKLIN	F103	ST JOHN	0704 113
14	FRANKLIN	F103	ST JOHN	0704 114
15	FRANKLIN	F103	ST JOHN .	0704 199B 0201
16	FRANKLIN	F103	ST JOHN	0711 101
17	FRANKLIN	F103	ST JOHN	0711 102
	Z ROZIVALZIV	1103		
18	FRANKLIN	F103	ST JOHN	0711 103
18 19				
	FRANKLIN	F103	ST JOHN	0711 103
19	FRANKLIN FRANKLIN	F103	ST JOHN	0711 103 0711 104
19 20	FRANKLIN FRANKLIN FRANKLIN	F103 F103	ST JOHN ST JOHN	0711 103 0711 104 0711 105
19 20 21	FRANKLIN FRANKLIN FRANKLIN FRANKLIN	F103 F103 F103	ST JOHN ST JOHN ST JOHN	0711 103 0711 104 0711 105 0711 106
19 20 21 22	FRANKLIN FRANKLIN FRANKLIN FRANKLIN FRANKLIN	F103 F103 F103 F103	ST JOHN ST JOHN ST JOHN ST JOHN	0711 103 0711 104 0711 105 0711 106 0711 109
19 20 21 22 23	FRANKLIN FRANKLIN FRANKLIN FRANKLIN FRANKLIN FRANKLIN	F103 F103 F103 F103 F103	ST JOHN ST JOHN ST JOHN ST JOHN ST JOHN	0711 103 0711 104 0711 105 0711 106 0711 109
19 20 21 22 23 24	FRANKLIN FRANKLIN FRANKLIN FRANKLIN FRANKLIN FRANKLIN FRANKLIN	F103 F103 F103 F103 F103 F103	ST JOHN ST JOHN ST JOHN ST JOHN ST JOHN ST JOHN	0711 103 0711 104 0711 105 0711 106 0711 109 0711 110
19 20 21 22 23 24 25	FRANKLIN FRANKLIN FRANKLIN FRANKLIN FRANKLIN FRANKLIN FRANKLIN FRANKLIN	F103 F103 F103 F103 F103 F103 F103 F103	ST JOHN ST JOHN ST JOHN ST JOHN ST JOHN ST JOHN ST JOHN	0711 103 0711 104 0711 105 0711 106 0711 109 0711 110 0711 111

22-CI-00047

1	FRANKLIN	F103	ST JOHN	0711	340	
2	FRANKLIN	F103	ST JOHN	0711	<u> 341</u>	
3	FRANKLIN	F103	ST_IOHN	0711	<u> 342</u>	
4	FRANKLIN	F103	ST IOHN	0711	344	
5	FRANKLIN	F103	ST JOHN	0711	<u> 345</u>	
6	FRANKLIN	F103	ST JOHN	0711	346	
7	FRANKLIN	F103	ST JOHN	0711	347	
8	FRANKLIN	F103	STJOHN	0711	348	
9	FRANKLIN	F103	ST JOHN	0711	349	
10	FRANKLIN	F103	ST JOHN	0711	<u>350</u>	
11	FRANKLIN	F103	ST_IOHN	0711	352	
12	FRANKLIN	F103	ST JOHN	0711	401	
13	FRANKLIN	F103	ST JOHN	0711	404	
14	FRANKLIN	F103	ST JOHN	0711	405	
15	FRANKLIN	F103	ST JOHN	0711	406	
16	FRANKLIN	F103	ST JOHN	0711	407	
17	FRANKLIN	F103	ST JOHN	0711	408	
18	FRANKLIN	F103	ST JOHN	0711	409	
19	FRANKLIN	F103	ST JOHN	0711	410B	0201
20	FRANKLIN	F103	ST JOHN	0711	411B	0201
21	FRANKLIN	F103	ST JOHN	0711	<u>423</u>	
22	FRANKLIN	F103	ST JOHN	0711	499C	
23	FRANKLIN	F103	ST JOHN	0711	499D	0201
24	FRANKLIN	F103	ST JOHN	0711	499F	
25	FRANKLIN	F104	BELLEPOINT			
26	FRANKLIN	F104	BELLEPOINT	0704	110C	0202
27	FRANKLIN	F104	BELLEPOINT	0704	199B	0202

22-CI-00047

96 RS BR 1359

48A67362-5797-4699-AB11-E136BF2C53FF: 000333 of 000530

1: 000261 of 000384

					,,	NO DIN
1	FRANKLIN	F104	BELLEPOINT	0711	410B	0202
2	FRANKLIN	F104	BELLEPOINT	0711	411B	0202
3	FRANKLIN	F104	BELLEPOINT	0711	499D	0202
4	FRANKLIN	F105	LOUISVILLE ROAD	. 5		
5	FRANKLIN	F105	LOUISVILLE ROAD	0711	213	0303
6	FRANKLIN	F105	LOUISVILLE ROAD	0711	214	
7	FRANKLIN	F105	LOUISVILLE ROAD	0711	215	
8	FRANKLIN	F105	LOUISVILLE ROAD	0711	216	
9	FRANKLIN	F105	LOUISVILLE ROAD	0711	228	
10	FRANKLIN	F105	LOUISVILLE ROAD	0711	229	0202
11	FRANKLIN	F106	CHOATEVILLE			
12	FRANKLIN	F106	CHOATEVILLE	0704	102	
13	FRANKLIN	F106	CHOATEVILLE	0704	110C	0201
14	FRANKLIN	F106	CHOATEVILLE	0704	_111	
15	FRANKLIN	F106	CHOATEVILLE	0704	202	
16	FRANKLIN	F106	CHOATEVILLE	0704	203B	
17	FRANKLIN	F106	CHOATEVILLE	0704	203C	
18	FRANKLIN	F106	CHOATEVILLE	0704	203D	
19	FRANKLIN	F106	CHOATEVILLE	0704	223D	
20	FRANKLIN	F106	CHOATEVILLE	0711_	201	
21	FRANKLIN	F196	CHOATEVILLE	0711	202	
22	FRANKLIN	F106	CHOATEVILLE	0711	204	
23	FRANKLIN	F106	CHOATEVILLE	0711	205	
24	FRANKLIN	F106	CHOATEVILLE	0711	206	
25	FRANKLIN	F106	CHOATEVILLE	0711	207	
26	FRANKLIN	F106	CHOATEVILLE	0711	208B	0202

CHOATEVILLE

9711

209B

27

F106

1	FRANKLIN	F106	CHOATEVILLE	0711_	210		
2	FRANKLIN	F106	CHOATEVILLE	0711	211		
3	FRANKLIN	F106	CHOATEVILLE	0711	212	0202	2
4	FRANKLIN	F106	CHOATEVILLE	. 0711	213	0302	255
5	FRANKLIN	F106	CHOATEVILLE	0711	217		
6	FRANKLIN	F106	CHOATEVILLE	0711	299		
7	FRANKLIN	F106	CHOATEVILLE	0711	424		
8	FRANKLIN	F106	CHOATEVILLE	0711	425		
9	FRANKLIN	F106	CHOATEVILLE	0711	426		
10	FRANKLIN	F108	BRIDGEPORT-BOT	KINS			
11	<u>SHELBY</u>						
12	<u>SPENCER</u>						
13	SECTION	1 59. KRS	5.259 IS REPEALED	AND REENACT	ED TO	READ	AS
14	FOLLOWS:						
15	The Fifty-ninth	Representat	ive District shall consi	st of the following	<u>territor</u>	<u>y:</u>	
16				<u>e</u>	CENSU	S	
17	COUNTY	PREC SE	CT NAME	TRACI	BLCK	SECT	
18	<u>IEFFERSON</u>						
19	<u>JEFFERSON</u>	S125	PRECINCT 125 48 D	<u>ISTRICT</u>			
20	<u>OLDHAM</u>				25		
21	SECTION	1 60. KRS	5.260 IS REPEALED	AND REENACT	ED TO	READ	AS
22	FOLLOWS:			•			
23	The Sixtieth Re	presentative_	District shall consist o	f the following ter	ritory:		ac:
24				ed ed	CENSU	<u>S</u>	
25	COUNTY	PREC SE	CT NAME	TRACI	BLCK	SECT	in .
26	BOONE						
27	BOONE	A101	AIRPORT				

48A67362-5797-4699-AB11-E136BF2C53FF: 000335 of 000530

EXH: 000263 of 000384

1	BOONE	A102	BELLEVIEW
2	BOONE	A103	BULLITTSVILLE

- 3 BOONE A104 BURLINGTON#1
- 4 BOONE A105 BURLINGTON #2
- 5 BOONE A106 CARLTON
- 6 BOONE A107 CONSTANCE
- 7 BOONE A108 HEBRON #1
- 8 BOONE A109 HEBRON #2
- 9 BOONE AllO PETERSBURG
- 10 BOONE All BURLINGTON #3
- 11 BOONE AII2 BURLINGTON #4
- 12 BOONE A113 BURLINGTON #5
- 13 BOONE BIII FLORENCE #11
- 14 BOONE C101 BEAVER
- 15 **BOONE C102 0201 DEVON#1**
- 16 BOONE C104 HAMILTON
- 17 **BOONE** C105 UNION#1
- 18 **BOONE** C106 UNION#2
- 19 BOONE C107 VERONA
- 20 BOONE CIOS WALTON #1
- 21 **BOONE C109 WALTON #2**
- 22 **BOONE CI10 DEVON #2**
- 23 BOONE C112 RICHWOOD
- 24 BOONE CU3 LIMABURG
- 25 SECTION 61. KRS 5.261 IS REPEALED AND REENACTED TO READ AS
- 26 FOLLOWS:
- 27 The Sixty-first Representative District shall consist of the following territory:

05/16/2022

Filed

05/16/2022

1				CENS	SUS
2	COUNTY	PREC SEC	T NAME	TRACT BLC	K SECT
3	<u>FAYETTE</u>				
4	FAYETTE	A159	CAVE HILL		
5	<u>FAYETTE</u>	A159	CAVE HILL	004202 244	0202
6	FAYETTE	A159	CAVE HILL	004202 246	
7	FAYETTE	B101	CLEMENS HTS.		
8	<u>FAYETTE</u>	B101	CLEMENS HTS.	0036 218	
9	<u>FAYETTE</u>	B101	CLEMENS HTS.	004203 206	0201
10	FAYETTE	B101	CLEMENS HTS.	004203 207	
11	FAYETTE	B101	CLEMENS HTS.	004203 208	0202
12	FAYETTE	B101	CLEMENS HTS.	004203 210	0201
13	FAYETTE	B101	CLEMENS HTS.	004203 211	0201
14	FAYETTE	B101	CLEMENS HTS.	004203 212	0201
15	EAYETTE	B101	CLEMENS HTS.	004203 213	
16	FAYETTE	B101	CLEMENS HTS.	004203 214	
17	FAYETTE	B101	CLEMENS HTS.	004203 215	
18	<u>FAYETTE</u>	B101	CLEMENS HTS.	004203 216	
19	FAYETTE	B101	CLEMENS HTS.	004203 217	
20	<u>FAYETTE</u>	B101	CLEMENS HTS.	004203 218	
21	FAYETTE	B101	CLEMENS HTS.	004203 219	
22	FAYETTE	B101	CLEMENS HTS.	004203 220	
23	FAYETTE	B101	CLEMENS HTS.	004203 221	
24	FAYETTE	B101	CLEMENS HTS.	004203 222	
25	FAYETTE	B101	CLEMENS HTS.	004203 223	0301
26	FAYETTE	B101	CLEMENS HTS.	004204 118	0201
27	FAYETTE	B117	KEITHSHIRE		

1	FAYETTE	B117	KEITHSHIRE	0036 217	0201
2	FAYETTE	B117	KEITHSHIRE	004203 208	<u>0201</u>
3	FAYETTE	B117	KEITHSHIRE	004203 209	0202
4	FAYETTE	B129	MONTICELLO	14	
5	FAYETTE	B129	MONTICELLO	004204 125	0202
6	FAYETTE	<u>B129</u>	MONTICELLO	004204 126	0202
7	FAYETTE	B129	MONTICELLO	004204 127	0202
8	FAYETTE	B141	STONE		
9	FAYETTE	B141	STONE	004203 201	0201
10	FAYETTE	B141	STONE	004203 203	0201
11	FAYETTE	<u>B141</u>	STONE	004203 204	
12	FAYETTE	B141	STONE	004203 229	
13	FAYETTE	B141	STONE	004203 233	0201
14	FAYETTE	B141	STONE	004204 116	0202
15	FAYETTE	B141	STONE	004204 121	0201
16	FAYETTE	<u> </u>	STONE	004204 139	
17	FAYETTE	B141	STONE	004204 142	
18	FAYETTE	B14I	STONE	004204_143	
19	FAYETTE	B156	BAYSWATER		
20	FAYETTE	B156	BAYSWATER	0036 214	
21	FAYETTE	B156	BAYSWATER	0036 216	
22	FAYETTE	B156	BAYSWATER	0036 217	0202
23	FAYETTE	B156	BAYSWATER	004204 116	0201
24	FAYETTE	B156	BAYSWATER	004204 117	0201
25	FAYETTE	B163	PLANTATION	_	
	FAYETTE	B163	PLANTATION	004203 209	0201
26			PLANTATION	004203 210	0202
27	<u>FAYETTE</u>	<u> </u>			

48A67362-5797-4699-AB11-E136BF2C53FF: 000337 of 000530

Filed

96 RS BR 1359

1	<u>FAYETTE</u>	B163	PLANTATION	004203 211	0202
2	FAYETTE	B163	PLANTATION	004203 212	0202
3	FAYETTE	B172	SHILLITO .		
4	FAYETTE	B172	SHILLITO	004203 201	0202
5	FAYETTE	B172	SHILLITO	004203 202	
6	FAYETTE	B172	SHILLITO	004203 203	0202
7	FAYETTE	B172	SHILLITO	004203 233	0202
8	FAYETTE	B172	SHILLITO	004204 121	0202
9	FAYETTE	B172	SHILLITO	004204 125	0201
10	FAYETTE	B172	SHILLITO	004204 126	0201
11	FAYETTE	<u>B172</u>	SHILLITO	004204 127	0201
12	FAYETTE	B172	SHILLITO	004204 134	
13	FAYETTE	B172	SHILLITO	004204 135	
14	FAYETTE	B172	SHILLITO	004204 136	
15	FAYETTE	B172	SHILLITO	004204 137	
16	FAYETTE	B172	SHILLITO	004204_138	
17	FAYETTE	B172	SHILLITO	004204 202	
18	FAYETTE	B172	SHILLITO	004204 203	
19	FAYETTE	B172	SHILLITO	004204 204	
20	FAYETTE	B172	SHILLITO	004204 205	
21	FAYETTE	<u>B172</u>	SHILLITO	004204 206	
22	FAYETTE	B172	SHILLITO	004204 207	
23	FAYETTE	B175	<u>HIGHPLAIN</u>	2-5	i i
24	FAYETTE	B177	WYNDHAM HILLS		
25	<u>IESSAMINE</u>				

KRS 5.262 IS REPEALED AND REENACTED TO READ AS SECTION 62. 26

FOLLOWS: 27

48A67362-5797-4699-AB11-E136BF2C53FF: 000339 of 000530

EXH: 000267 of 000384

2					CENSUS	
3	COUNTY	PREC SE	CT NAME	TRACT	BLCK_	SECT
4	<u>FAYETTE</u>					
5	FAYETTE	A108	DONERAIL			
6	FAYETTE	C109	BRYAN STATION			
7	FAYETTE	C109	BRYAN STATION	0032	112	0201
8	FAYETTE	C109	BRYAN STATION	0032	113	0201
9	FAYETTE	C109	BRYAN STATION	0032	114	0201
10	FAYETTE	C109	BRYAN STATION	0032	115	
11	FAYETTE	C109	BRYAN STATION	0032	117	0302
12	FAYETTE	C109	BRYAN STATION	0032	201	
13	FAYETTE	C109	BRYAN STATION	0032	202	0202
14	FAYETTE	C109	BRYAN STATION	0032	203	0202
15	FAYETTE	C114	CHILESBURG			
16	FAYETTE	C114	CHILESBURG	003904	201	0202

The Sixty-second Representative District shall consist of the following territory:

20	<u>FAYETTE</u>	<u> </u>	CRAWFORD

21	FAYETTE	C118	DEEP SPRINGS
41	<u>FAIELLE</u>		DEEL SI KINGS

C114

C114

C114

22	FAYETTE	C119	DIXIE
22	FAIELLE	<u> </u>	DIALE

FAYETTE

FAYETTE

FAYETTE

17

18

19

23	FAYETTE	C119	DIXIE	 0033	118	0301
				 -		

CHILESBURG

CHILESBURG

CHILESBURG

24	FAYETTE	C119	DIXIE	0033	119	0201
----	---------	------	-------	------	-----	------

25	FAYETTE	C110	DIXIE	0033	123	0201
23	CAUELLE	<u> </u>	DIALE	 7777		744

26	FAYETTE	C119	DIXIE	0033	127	0302
20						

27	FAYETTE	C119	DIXIE	0033	130	0201

003904

003904 205

003904 215

202

0201

0202

0201

Filed

05/16/2022

1	FAYETTE	C119	DIXIE	003	<u>131</u>	
2	<u>FAYETTE</u>	C119	DIXIE	003	3 144	0201
3	FAYETTE	C119	DIXIE		3 <u>145</u>	0201
4	EAYETTE	C119	DIXIE	003	3 146	
5	<u>FAYETTE</u>	C121	<u>EASTLAND</u>			
6	FAYETTE	C121	<u>EASTLAND</u>	003	3 127	0303
7	FAYETTE	C125	<u>HELM</u>			
8	<u>FAYETTE</u>	C127	HERMITAGE			
9	<u>FAYETTE</u>	C127	HERMITAGE	003	2 305	
10	FAYETTE	C127	HERMITAGE	003	2 306	
11	FAYETTE	C127	HERMITAGE		2 308	
12	FAYETTE	C127	HERMITAGE	003	<u> 309</u>	
13	<u>FAYETTE</u>	C127	HERMITAGE	003	2 310	
14	FAYETTE	C127	HERMITAGE	003	2 311	
15	FAYETTE	C127	HERMITAGE	003	2 315	
16	FAYETTE	C127	HERMITAGE	0032	327	
17	FAYETTE	C127	HERMITAGE	0032	328	
18	FAYETTE	C135	<u>NORTHERN</u>			
19	<u>FAYETTE</u>	C135	NORTHERN	0032	2 202	0201
20	FAYETTE	C135	NORTHERN	0032	2 203	0201
21	FAYETTE	C145	<u>AUGUSTA</u>			
22	FAYETTE	C145	AUGUSTA	0032	2 101	0302
23	FAYETTE	C145	AUGUSTA	0032	103	
24	FAYETTE	C145	AUGUSTA	0032	104	0201
25	FAYETTE	C145	AUGUSTA	0032	105	0202
26	FAYETTE	C145	AUGUSTA	0032	116	0201
27	FAYETTE	C145	AUGUSTA		117	0303

1	FAYETTE	C145	AUGUSTA	0033	102	0201	
2	FAYETTE	<u>C145</u>	AUGUSTA	0033	103	0201	
3	FAYETTE	C145	AUGUSTA	0033	104		
4	<u>FAYETTE</u>	C145	AUGUSTA	0033	118	0302	
5	FAYETTE	C145	AUGUSTA	0033	122		
6	FAYETTE	C153	KINGSTON				
7	FAYETTE	C154	MAN O WAR				
8	FAYETTE	C155	MARY TODD				
9	FAYETTE	C159	SHANDON PARK				
10	<u>FAYETTE</u>	C163	<u>GREENBRIER</u>				
11	FAYETTE	C163	GREENBRIER	003904	206	0202	
12	<u> FAYETTE</u>	C163	GREENBRIER	003904	207	0202	
13	FAYETTE	C163	GREENBRIER	003904	208	0201	
14	FAYETTE	C163	GREENBRIER	003904	209	0201	
15	FAYETTE	C163	GREENBRIER	003904	411	0202	
16	FAYETTE	C163	GREENBRIER	003904	603	0202	
17	FAYETTE	C163	GREENBRIER	003904	605	0202	
18	FAYETTE	C163	GREENBRIER	003904	608	0201	
19	<u>FAYETTE</u>	C163	GREENBRIER	003904	612	0201	
20	<u>SCOTT</u>						
21	SECTIO	N 63. J KRS	5.263 IS REPEALED A	ND REENACT	ED TO) READ	AS
22	FOLLOWS:						
23	The Sixty-thir	d Representat	<u>ive District shall consist o</u>	f the following	<u>territo</u>	ry:	
24				<u>=</u>	-CENS	<u>US</u>)×- :
25	COUNTY	PREC SI	ECT NAME	TRACI	BLC	SECT	,
26	KENTON						
27	KENTON	A102	CRESCENT SPRINGS #	1			
			Page 767 of 387				

Filed

48A67362-5797-4699-AB11-E136BF2C53FF: 000341 of 000530

Amy Feldman, Franklin Circuit Clerk

1	KENTON	A103	CRESCENT SPRINGS #2		
2	KENTON	A104	EDGEWOOD #1		
3	KENTON	A105	EDGEWOOD #2		
4	KENTON	A106	CRESTVIEW	- 1	
5	KENTON	<u> </u>	ERLANGER #3		
6	KENTON	AII3	ERLANGER #3	0645	101B
7	KENTON	A115	ERLANGER #5		
8	KENTON	A117_0201	ERLANGER #7		
9	KENTON	A117 0202	ERLANGER #7		
10	<u>KENTON</u>	_A118_0201	ERLANGER #8		
11	KENTON	A118 0202	E ERLANGER #8		
12	<u>KENTON</u>	A119	ERLANGER #9		
13	KENTON	A120	FT. MITCHELL #4		
14	KENTON	A121	FT. MITCHELL #6		
15	<u>KENTON</u>	A122	FT. WRIGHT #5		
16	<u>KENTON</u>	A123	LAKESIDE #1		
17	KENTON	A124	LAKESIDE #2		
18	KENTON	A125	LAKESIDE #3		
19	KENTON	A128	VILLA HILLS #1		
20	KENTON	A129	VILLA HILLS #2		
21	KENTON	A131	EDGEWOOD #6		
22	KENTON	A134	VILLA HILLS #3		
23	KENTON	A135	VILLA HILLS # 4	**	
24	KENTON	A136	CRESTVIEW#2		
25	KENTON	B130	FT. WRIGHT #3		
26	KENTON	<u> </u>	FT. WRIGHT #3	0651	302B
27	KENTON	B130	FT. WRIGHT #3	0651	310

1	<u>KENTON</u>	B130	FT. WRIGHT #3	0652	201D	0303
2	KENTON	B130	FT. WRIGHT #3	0652	208	0202
3	KENTON	B130	FT. WRIGHT #3	0652	209	0202
4	KENTON	B130	FT. WRIGHT #3	0652	210	0202
5	KENTON	B130	FT. WRIGHT #3	0652	211	0202
6	KENTON	B130	FT. WRIGHT #3	0652	301B	0202
7	KENTON	B130	FT. WRIGHT #3	0652	304	0202
8	KENTON	B130	FT. WRIGHT #3	0652	402	
9	KENTON	B130	FT. WRIGHT #3	0652	403	
10	KENTON	C115	EDGEWOOD #3			
11	KENTON	C118	FT. MITCHELL #1			
12	KENTON	<u>C119</u>	FT. MITCHELL #2			
13	KENTON	C120	FT. MITCHELL #3			
14	KENTON	C121	FT. MITCHELL #5			
15	KENTON	C122	FT. WRIGHT #1			
16	KENTON	C123	FT. WRIGHT #2			
17	KENTON	C124	FT. WRIGHT #4			
18	SECTION	N 64. KRS :	5.264 IS REPEALED ANI	REENACTI	ED TO	READ AS
19	FOLLOWS:					
20	The Sixty-four	th Representa	tive District shall consist of	the following	territor	<u>y:</u>
21				==	CENSUS	
22	COUNTY	PREC SEC	T NAME	TRACT	BLCK	SECT
23	<u>KENTON</u>					
24	KENTON	A126	INDEPENDENCE #1			
25	KENTON	A127	INDEPENDENCE #2			
26	KENTON	A132	EDGEWOOD #5			
27	KENTON	A133	INDEPENDENCE #3			

1	KENTON	B124	DECOURSEY	
2	KENTON	B125	<u>MORNINGVIEW</u>	
3	KENTON	B126	<u>PINER</u>	
4	KENTON	B127	TAYLOR MILL #L	
5	KENTON	B128	VISALIA	
6	KENTON	B129	WINSTON PARK	
7	KENTON	C116	BRACHT	
8	<u>KENTON</u>	C117	CHEROKEE	
9	KENTON	C125	NICHOLSON	
10	KENTON	C126	OAKRIDGE	
11	KENTON	C130 0401	SANDFORDTOWN	
12	KENTON	C130 0402	<u>SANDFORDTOWN</u>	
13	KENTON	C131	TAYLOR MILL #2	
14	KENTON	C132	WHITES TOWER	
15	KENTON	C133	EDGEWOOD #4	
16	SECTION 6	55. KRS 5.2	265 IS REPEALED AND RE	ENACTED TO READ AS
17	FOLLOWS:			
18	The Sixty-fifth Re	<u>presentative</u>	District shall consist of the fol	lowing territory:
19				CENSUS
20	COUNTY	PREC SECT	NAME	TRACT BLCK SECT
21	<u>KENTON</u>			
22	KENTON	B103	COVINGTON #15	
23	KENTON	B104	COVINGTON #19	
24	KENTON	B105	COVINGTON #20	
25	KENTON	B106 0201	COVINGTON #21	
26	KENTON	B106 0202	COVINGTON #21	
27	KENTON	B107 0201	COVINGTON #23	

Filed

1	KENTON	B107 020	2 COVINGTON #23	
2	KENTON	B108	COVINGTON #24	
3	KENTON	B109	COVINGTON #25	
4	KENTON	<u>B110</u>	COVINGTON #26	4 4
5	<u>KENTON</u>	<u> </u>	COVINGTON #27	
6	KENTON	<u>B112</u>	COVINGTON #29	
7	KENTON	B113	COVINGTON #30	
8	KENTON	B114	COVINGTON #31	
9	KENTON	B115	COVINGTON #33	
10	KENTON	B116	COVINGTON #34	
11	KENTON	B117	COVINGTON #35	
12	KENTON	B118	COVINGTON #36	
13	KENTON	B119	COVINGTON #39	
14	KENTON	B120	COVINGTON #40	
15	KENTON	B121	COVINGTON #41	
16	KENTON	B122	COVINGTON #42	
17	KENTON	B123	COVINGTON #43	
18	KENTON	B130	FT. WRIGHT #3	
19	KENTON	B130	FT. WRIGHT #3	0614 407B
20	KENTON	B130	FT. WRIGHT #3	0614 412
21	KENTON	B130	FT. WRIGHT #3	0614 499
22	KENTON	B130	FT. WRIGHT #3	0646 301
23	KENTON	B130	FT. WRIGHT #3	0646 302
24	KENTON	B130	FT. WRIGHT #3	0646 306B
25	KENTON	B130	FT. WRIGHT #3	0646 306C
26	KENTON	B130	FT. WRIGHT #3	0647 103B
27	KENTON	B130	FT. WRIGHT #3	0647 104

1	KENTON	B130	FT. WRIGHT #3	0647	108
2	KENTON	B130	FT. WRIGHT #3	0652	201C
3	KENTON	B130	FT. WRIGHT #3	0652	401B
4	KENTON	B130	_FT. WRIGHT #3	0652	401C
5	KENTON	B130	FT. WRIGHT #3	0652	405B
6	KENTON	B130	FT. WRIGHT #3	0652	406
7	KENTON	B130	FT. WRIGHT #3	0652	407
8	KENTON	B130	FT. WRIGHT #3	0653	201
9	KENTON	B130	FT. WRIGHT #3	0653	202
10	KENTON	B130	FT. WRIGHT #3	0653	207
11	KENTON	B130	FT. WRIGHT #3	0653	208
12	KENTON	B130	FT. WRIGHT #3	0654	<u> 101C</u>
13	<u>KENTON</u>	B130	FT. WRIGHT #3	0654	101D
14	KENTON	_B130	FT. WRIGHT #3	0654	101E
15	KENTON	B130	FT. WRIGHT #3	065502	201B
16	KENTON	B130	FT. WRIGHT #3	065502	202A
17	KENTON	C105	COVINGTON #12		
18	KENTON	C105	COVINGTON #12	0604	<u> 306</u>
19	KENTON	C105	COVINGTON #12	0606	403
20	KENTON	C105	COVINGTON #12	0607	107
21	KENTON	C105	COVINGTON #12	0607	<u> 108</u>
22	KENTON	C105	COVINGTON #12	0607	201
23	KENTON	C105	COVINGTON #12	0607	202
24	KENTON	_C105	COVINGTON #12	0607	205
25	KENTON	C105	COVINGTON #12	0607	206
26	KENTON	C105	COVINGTON #12	0607	<u>401</u>
27	KENTON	C105	COVINGTON #12	0607	403

1	KENTON	C105	COVINGTON #12	0607 404
2	KENTON	C105	COVINGTON #12	<u>0607 405</u>
3	KENTON	C105	COVINGTON #12	<u>0607 406</u>
4	KENTON	C105	COVINGTON #12	0607 408
5	KENTON	C105	COVINGTON #12	0607 506
6	KENTON	C105	COVINGTON #12	<u>0607 510</u>
7	KENTON	C105	COVINGTON #12	0607 511
8	KENTON	C107	COVINGTON #14	
9	KENTON	C107	COVINGTON #14	0616 305
10	KENTON	C107	COVINGTON #14	0616 306
11	KENTON	C107	COVINGTON #14	0616 308
12	KENTON	C107	COVINGTON #14	0616 312A 0402
13	KENTON	C107	COVINGTON #14	<u>0616 313</u>
14	<u>KENTON</u>	C108	COVINGTON #17	
15	KENTON	C109	COVINGTON #18	
16	KENTON	C127	PARK HILLS #1	
17	KENTON	C128	PARK HILLS #2	
18	KENTON	C129	PARK HILLS #3	
19	KENTON	C130 0403	SANDFORDTOWN	
20	KENTON	C130 0404	<u>SANDFORDTOWN</u>	
21	SECTION 6	66. KRS 5.2	266 IS REPEALED AND RE	ENACTED TO READ AS
22	FOLLOWS:			
23	The Sixty-sixth R	<u>epresentative</u>	District shall consist of the fo	llowing territory:
24				CENSUS
25	COUNTY	PREC_SECT	NAME	TRACT_BLCKSECT
26	BOONE			
27	BOONE	B101	FLORENCE #1	
= =				

Filed

1	<u>BOONE</u>	B102	FLORENCE #2		
2	BOONE	B103	FLORENCE #3		
3	BOONE	<u>B104</u>	FLORENCE #4		
4	BOONE	B105	FLORENCE #5		
5	BOONE	<u>B106</u>	FLORENCE #6		
6	BOONE	B107	FLORENCE #7		
7	BOONE	B108	FLORENCE #8		
8	BOONE	B109	FLORENCE #9		
9	BOONE	B110	FLORENCE # 10		
10	BOONE	C102_0202	DEVON#1		
11	BOONE	C103	GREENVIEW		
12	BOONE	C111	OAKBROOK		
13	BOONE	C114	LINKVIEW		
14	<u>KENTON</u>				
15	KENTON	A107	ELSEMERE #1		
16	KENTON	A108	ELSEMERE #2		
17	KENTON	A109	ELSEMERE #3		
18	KENTON	A110	ELSEMERE #4		
19 ₍₎	KENTON	AIII	ERLANGER #1		
20	KENTON	A112	ERLANGER #2		
21	KENTON	AII3	ERLANGER #3		
22	KENTON	A113	ERLANGER #3	0644	206
23	KENTON	A113	ERLANGER #3	0645	101C
24	KENTON	A113	ERLANGER #3	0645	109
25	KENTON	A113	ERLANGER #3	0645	110
26	KENTON	AII3	ERLANGER #3	0645	
27	KENTON	A113	ERLANGER #3	 0645	112

1	KENTON	A113	ERLANGER #3	0645	303R		
		· 					
2	<u>KENTON</u>	<u> </u>	ERLANGER #3	0645	300		
3	KENTON	A113	ERLANGER #3	0645	<u> 307</u>		
4	KENTON	A113	ERLANGER #3	0645	<u> 308</u>		
5	<u>KENTON</u>	AH3	ERLANGER #3	0645	309	0201	
6	KENTON	AII3	ERLANGER #3	0645	<u> 310</u>		
7	KENTON	A113	ERLANGER #3	0645	312		
8	KENTON	A113	ERLANGER #3	0645	399D		
9	KENTON	A113	ERLANGER #3	0645	<u>401</u>		
10	KENTON	AII3	ERLANGER #3	0645	402	0202	
11	KENTON	A113	ERLANGER #3	0645	403	0202	
12	KENTON	AH3	ERLANGER #3	0645	404		
13	KENTON	A113	ERLANGER #3	0645	<u>405</u>		
14	KENTON	AII3	ERLANGER #3	0645	406		
15	KENTON	A113	ERLANGER #3	0645	407	0202	
16	KENTON	A113	ERLANGER #3	0645	<u>499</u>		
17	KENTON	AH3	ERLANGER #3	0645	501		
18	KENTON	AH3	ERLANGER #3	0645	502	0201	
19	KENTON	AII3	ERLANGER #3	0645	503	0202	
20	KENTON	AH3	ERLANGER #3	0645	504	0201	
21	KENTON	All4	ERLANGER #4				
22	KENTON	A116	ERLANGER #6				
23	KENTON	A130	RICHARDSON	14.00			
24	SECTIO	N 67. KRS	5.267 IS REPEALED A	ND REENACT	ED TO	READ A	S
25	FOLLOWS:						
26	The Sixty-seve	enth Represen	tative Distriet shall consi	st of the followi	ng terrü	ory:	

---CENSUS---

27

Amy Feldman, Franklin Circuit Clerk

1	COUNTY	PREC SECT	NAME	TRACT	BLCK	SECT
2	<u>CAMPBELL</u>					
3	CAMPBELL	A101	NEWPORT SECOND WARD			
4	CAMPBELL	A102	NEWPORT FOURTH WARD A			
5	CAMPBELL	A103	NEWPORT FOURTH WARD B			
6	CAMPBELL	A106	NEWPORT SIXTH WARD B			
7	CAMPBELL	A108	NEWPORT SIXTH WARD D			
8	CAMPBELL	A109	NEWPORT SIXTH WARD E			
9	CAMPBELL	A110	NEWPORT SIXTH WARD F			
10	CAMPBELL	AllI	NEWPORT SIXTH WARD G			
11	CAMPBELL	A112	SOUTHGATE A			
12	CAMPBELL	A113	SOUTHGATE B			
13	CAMPBELL	A114	SOUTHGATE C			
14	CAMPBELL	A116	SOUTHGATE D			
15	CAMPBELL	B101	NEWPORT FIRST WARD A			
16	CAMPBELL	B102	NEWPORT FIRST WARD B			
17	CAMPBELL	B104	NEWPORT THIRD WARD B			
18	CAMPBELL	B106	NEWPORT THIRD WARD D			
19	CAMPBELL	B108	NEWPORT FIFTH WARD A			
20	CAMPBELL	B110	NEWPORT FIFTH WARD C			
21	CAMPBELL	B112	NEWPORT FIFTH WARD E			
22	CAMPBELL	B114	NEWPORT FIFTH WARD H			
23	<u>KENTON</u>					
24	KENTON	A101	BROMLEY			
25	KENTON	B101	COVINGTON #1			
26	KENTON	B102	COVINGTON #3			
27	KENTON	C101	COVINGTON #6			

22-CI-00047

1	KENTON	C102	COVINGTON #7		
2	KENTON	C103	COVINGTON #10		
3	KENTON	C104	COVINGTON #11		
4	KENTON	C105	COVINGTON #12		
5	<u>KENTON</u>	C105	COVINGTON #12	0603 202	
6	KENTON	C105	COVINGTON #12	0604 307	
7	KENTON	C105	COVINGTON #12	0604 308	
8	KENTON	C105	COVINGTON #12	0604 309	
9	KENTON	C105	COVINGTON #12	0604 401	
10	KENTON	C105	COVINGTON #12	0604 402	
11	KENTON	C105	COVINGTON #12	0604 407	
12	KENTON	C105	COVINGTON #12	0604 409	
13	KENTON	C105	COVINGTON #12	0607 101	
14	KENTON	C105	COVINGTON #12	0607 102	
15	KENTON	C105	COVINGTON #12	0607 103	
16	KENTON	C105	COVINGTON #12	0607 104	
17	KENTON	C105	COVINGTON #12	0607 105	
18	KENTON	C105	COVINGTON #12	0607 <u>106</u>	
19	KENTON	C105	COVINGTON #12	0607 501	
20	KENTON	C105	COVINGTON #12	0607 502 0	202
21	KENTON	C105	COVINGTON #12	0607 509	
22	KENTON	C106	COVINGTON #13		
23	KENTON	C107	COVINGTON #14		
24	KENTON	C107	COVINGTON #14	0616 104 0	202
25	KENTON	C107	COVINGTON #14	0616 108 0	202
26	KENTON	C107	COVINGTON #14	0616 201 0	202
27		C107	COVINGTON #14	0616 202	

1	KENTON	C107	COVINGTON #14	0616 301
2	KENTON	C107	COVINGTON #14	0616 302
3	KENTON	C107	COVINGTON #14	0616 303
4	<u>KENTON</u>	C110	LUDLOW #1	
5	KENTON	<u> </u>	LUDLOW #2	
6	KENTON	C112	LUDLOW #3	
7	KENTON	C113	LUDLOW #4	
8	KENTON	C114	LUDLOW #5	
9	SECTION	N 68. KRS	5.268 IS REPEALED AN	D REENACTED TO READ AS
10	FOLLOWS:			
11	The Sixty-eigh	th Representa	ative District shall consist o	of the following territory:
12				CENSUS
13	COUNTY	PREC_SE	CT NAME	TRACT_BLCK_SECT
14	CAMPBELL			
15	CAMPBELL	A115	WILDER	
16	CAMPBELL	B115	WOODLAWN	
17	CAMPBELL	C101	BELLEVUE A	
18	<u>CAMPBELL</u>	C103	BELLEVUE C	
19	CAMPBELL	C104	BELLEVUE D	
20	CAMPBELL	C106	BELLEVUE F	
21	CAMPBELL	C107	BELLEVUE G	
22	CAMPBELL	C108	BELLEVUE H	
23	CAMPBELL	C109	BELLEVUE I	
23 24	CAMPBELL CAMPBELL	C109	BELLEVUE I DAYTON A	
24	CAMPBELL	C110	DAYTON A	

DAYTON F

05/16/2022

CAMPBELL

27

1	CAMPBELL	D101	FT THOMAS A
2	CAMPBELL	D102	FT THOMAS B
3	CAMPBELL	D103	FT THOMAS C
4	CAMPBELL	D104	FT THOMAS D
5	<u>CAMPBELL</u>	D105	FT THOMAS E
6	CAMPBELL	D106	FT THOMAS F
7	CAMPBELL	D107	FT THOMAS G
8	CAMPBELL	D108	FT THOMAS H
9	CAMPBELL	D109	FT THOMAS I
10	CAMPBELL	D110	FT THOMAS I
11	CAMPBELL	DIII	FT THOMAS K
12	CAMPBELL	D112	FT THOMAS L
13	CAMPBELL	D113	FT THOMAS M
14	CAMPBELL	D114	FT THOMAS N
15	CAMPBELL	D115	FT THOMAS O
16	CAMPBELL	D116	FT THOMAS P
17	CAMPBELL	D117	FT THOMAS O
18	<u>CAMPBELL</u>	D118	FT THOMAS R
19	CAMPBELL	D119	FT THOMAS S
20	CAMPBELL	D125	HIGHLAND HEIGHTS A
21	CAMPBELL	D126	HIGHLAND HEIGHTS B
22	CAMPBELL	D127	HIGHLAND HEIGHTS C
23	CAMPBELL	D128	HIGHLAND HEIGHTS D
24			IOHNS MILL
25			OHIO RIVER
	CAMPBELL		
27	CAMPBELL	W003	OHIO RIVER

Amy Feldman, Franklin Circuit Clerk

SECTION 69. KRS 5.269 IS REPEALED AND REENACTED TO READ AS 1

- 2 **FOLLOWS:**
- The Sixty-ninth Representative District shall consist of the following territory: 3
- 4 ---CENSUS---
- 5 COUNTY PREC SECT NAME TRACT BLCK SECT
- 6 **CAMPBELL**
- 7 CAMPBELL D120 BRENT
- **COLD SPRING A** 8 CAMPBELL D121
- CAMPBELL D122 COLD SPRING B 9
- D123 COLD SPRING C 10 CAMPBELL
- CRESTVIEW 11 CAMPBELL D124
- 12 CAMPBELL D130 **POOLES CREEK**
- E101 ALEXANDRIA A CAMPBELL 13
- E102 <u>ALEXANDRIA B</u> 14 CAMPBELL
- CAMPBELL E103 ALEXANDRIA C 15
- ALEXANDRIA D E104 CAMPBELL 16
- E105 CAMP SPRING 17 **CAMPBELL**
- CAMPBELL E106 CLARYVILLE 18
- HAYFIELD E107 **CAMPBELL** 19
- 20 **CAMPBELL** E108 **MELBOURNE**
- E109 SILVER GROVE 21 CAMPBELL
- **CAMPBELL** F101 **CALIFORNIA** 22
- CARTHAGE F102 23 CAMPBELL
- **GUBSER MILL** CAMPBELL F103 24
- **MENTOR** CAMPBELL F104 25
- **DRY RIDGE** G101 CAMPBELL 26
- **GRANTS LICK A** G102 27 CAMPBELL

Page 280 of 382

22-CI-00047

1	CAMPBELL G103 GRANTS LICK B
2	<u>PENDLETON</u>
3	SECTION 70. KRS 5.270 IS REPEALED AND REENACTED TO READ AS
4	FOLLOWS:
5	The Seventieth Representative District shall consist of the following territory:
6	CENSUS
7	COUNTY PREC SECT NAME TRACT BLCK SECT
8	GALLATIN
9	GRANT
10	<u>HARRISON</u>
11	SECTION 71. KRS 5.271 IS REPEALED AND REENACTED TO READ AS
12	FOLLOWS:
13	The Seventy-first Representative District shall consist of the following territory:
14	CENSUS
15	COUNTY PREC SECT NAME TRACT BLCK SECT
16	<u>MENIFEE</u>
17	<u>MORGAN</u>
18	ROWAN
19	SECTION 72. KRS 5.272 IS REPEALED AND REENACTED TO READ AS
20	FOLLOWS:
21	The Seventy-second Representative District shall consist of the following territory:
22	CENSUS
23	COUNTY PREC SECT NAME TRACT BLCK SECT
24	BATH
25	BOURBON
26	<u>NICHOLAS</u>
27	ROBERTSON

1	SECTION	1 73. KRS	5.273 IS REPEALED A	ND REENACTED TO READ AS
2	FOLLOWS:			
3	The Seventy-th	ird Represen	tative District shall consis	t of the following territory:
4				CENSUS
5	COUNTY	PREC SE	CT_NAME	TRACT BLCK SECT
6	<u>CLARK</u>			
7	FAYETTE			
8	<u>FAYETTE</u>	B148	SQUIRE OAK	
9	FAYETTE	B171	BUCKHORN	
10	FAYETTE	B171	BUCKHORN	003403 204 0303
11	FAYETTE	B171	BUCKHORN	003403 205
12	FAYETTE	B171	BUCKHORN	003403 212 0302
13	FAYETTE	B171	BUCKHORN	003403 221 0202
14	FAYETTE	B171	BUCKHORN	003403 299
15	FAYETTE	B171	BUCKHORN	004002_106
16	FAYETTE	B178	EAST LAKE	
17	FAYETTE	C114	CHILESBURG	
18	FAYETTE	C114	CHILESBURG	003903 60 <u>1</u>
19	FAYETTE	C114	CHILESBURG	003903 602
20	<u>FAYETTE</u>	C114	CHILESBURG	003903 603
21	FAYETTE	C]]4	CHILESBURG	003903 605
22	FAYETTE	C114	CHILESBURG	003903 616
23	FAYETTE	C114	CHILESBURG	003903 617
24	FAYETTE	C114	CHILESBURG	003904 212
25	<u>FAYETTE</u>	C114	CHILESBURG	003904 213
26	FAYETTE	C114	CHILESBURG	003904 214
27	FAYETTE	C114	CHILESBURG	003904 216

1	FAYETTE	C114	CHILESBURG	003904 217
2	FAYETTE	C114	CHILESBURG	003904 218
3	FAYETTE	C114	CHILESBURG	003904 219
4	FAYETTE	C114	CHILESBURG	003904 220
5	FAYETTE	C114	CHILESBURG	003904 301
6	FAYETTE	C114	CHILESBURG	003904 302
7	FAYETTE	C114	CHILESBURG	003904 303
8	FAYETTE	C114	CHILESBURG	003904 304
9	FAYETTE	C114	CHILESBURG	003904 305
10	FAYETTE	C114	CHILESBURG	003904 306
11	FAYETTE	C114	CHILESBURG	003904 307
12	FAYETTE	C114	CHILESBURG	003904 308
13	FAYETTE	C114	CHILESBURG	003904 309
14	<u>FAYETTE</u>	C114	CHILESBURG	003904 310
15	FAYETTE	C114	CHILESBURG	003904 311
16	FAYETTE	C114	CHILESBURG	003904 312
17	FAYETTE	C114	CHILESBURG	003904 313
18	FAYETTE	C114	CHILESBURG	003904 314
19	FAYETTE	C114	CHILESBURG	003904 315
20	FAYETTE	C114	CHILESBURG	003904 316
21	FAYETTE	C114	CHILESBURG	003904 317
22	<u>FAYETTE</u>	C114	CHILESBURG	003904 629
23	FAYETTE	C114	CHILESBURG	003904 630
24	FAYETTE	C114	CHILESBURG	003904 631
25	FAYETTE	C114	CHILESBURG	003904 632
26	FAYETTE	C114	CHILESBURG	003904 633
27	<u> FAYETTE</u>	C114	CHILESBURG	003904 634

22-CI-00047

1	FAYETTE	C160	WALNUT HILL	
2	FAYETTE	C160	WALNUT HILL	004002 101
3	FAYETTE	C160	WALNUT HILL	004002 102
4	FAYETTE	C160	WALNUT HILL	004002 103
5	FAYETTE	C160	WALNUT HILL	004002 104
6	FAYETTE	· C160	WALNUT HILL	004002 105
7	FAYETTE	C160	WALNUT HILL	004002 107
8	FAYETTE	C160	WALNUT HILL	004002 108
9	FAYETTE	C160	WALNUT HILL	004002 109
10	FAYETTE	C160	WALNUT HILL	004002 110
11	FAYETTE	C160	WALNUT HILL	004002 111
12	FAYETTE	C160	WALNUT HILL	004002 112
13	FAYETTE	C160	WALNUT HILL	004002 113
14	<u>FAYETTE</u>	C160	WALNUT HILL	004002 114
15	FAYETTE	C160	WALNUT HILL	004002 115
16	FAYETTE	C160	WALNUT HILL	004002 116
17	FAYETTE	C160	WALNUT HILL	004002 117
18	FAYETTE	C160	WALNUT HILL	004002 118
19	FAYETTE	C160	WALNUT HILL	004002 119
20	FAYETTE	C160	WALNUT HILL	004002 120
21	FAYETTE	C160	WALNUT HILL	004002 121
22	FAYETTE	C160	WALNUT HILL	004002 122
23	FAYETTE	C160	WALNUT HILL	004002 123
24	FAYETTE	C160	WALNUT HILL	004002_124
25	FAYETTE	C160	WALNUT HILL	004002 125
26	FAYETTE	C160	WALNUT HILL	004002 126
27	FAYETTE	C160	WALNUT HILL	004002 127

22-CI-00047

96 RS BR 1359

1	FAYETTE	C160	WALNUT HILL	004002 128
2	FAYETTE	C160	WALNUT HILL	004002 201
3	FAYETTE	C160	WALNUT HILL	004002 202
4	FAYETTE	C160	WALNUT HILL	004002 203
5	<u>FAYETTE</u>	C160	WALNUT HILL	004002 204
6	FAYETTE	C160	WALNUT HILL	004002 205
7	FAYETTE	C160	WALNUT HILL	004002 206
8	FAYETTE	C160	WALNUT HILL	004002 207
9	FAYETTE	C160	WALNUT HILL	004002 208
10	FAYETTE	C160	WALNUT HILL	004002 209
11	FAYETTE	C160	WALNUT HILL	004002 210
12	EAYETTE	C160	WALNUT HILL	004002 211
13	FAYETTE	C160	WALNUT HILL	004002 212
14	FAYETTE	C160	WALNUT HILL	004002 213
15	FAYETTE	C160	WALNUT HILL	004002 214
16	FAYETTE	C160	WALNUT HILL	004002 215
17	FAYETTE	C160	WALNUT HILL	004002 216
18	FAYETTE	C160	WALNUT HILL	004002 217
19	FAYETTE	C160	WALNUT HILL	004002 218
20	FAYETTE	C160	WALNUT HILL	004002 219
21	FAYETTE	C160	WALNUT HILL	004002 220
22	FAYETTE	C160	WALNUT HILL	004002 221
23	FAYETTE	C160	WALNUT HILL	004002 222
24	FAYETTE	C160	WALNUT HILL	004002 223
25	FAYETTE	C160	WALNUT HILL	004002 224
26	FAYETTE	C160	WALNUT HILL	004002 225
27	FAYETTE	C160	WALNUT HILL	004002 226

05/16/2022

1	EAYETTE	C160	WALNUT HILL	004002 299
2	FAYETTE	C163	GREENBRIER	
3	FAYETTE	C163	GREENBRIER	003904 210
4	FAYETTE	C163	GREENBRIER	003904 211
5	FAYETTE	C163	GREENBRIER	003904 613
6	FAYETTE	C163	GREENBRIER	003904 614
7	FAYETTE	C163	GREENBRIER	003904 615
8	FAYETTE	C163	GREENBRIER	003904 616
9	FAYETTE	C163	GREENBRIER	003904 617
10	<u>FAYETTE</u>	C163	GREENBRIER	003904 618
11	FAYETTE	C163	GREENBRIER	003904 619
12	FAYETTE	C163	GREENBRIER	003904 620
13	FAYETTE	C163	GREENBRIER	003904 621
14	FAYETTE	C163	GREENBRIER	003904 622
15	FAYETTE	C163	GREENBRIER	003904 623
16	FAYETTE	C163	GREENBRIER	003904 624
17	FAYETTE	C163	GREENBRIER	003904 625
18	FAYETTE	C163	GREENBRIER	003904 626
19	FAYETTE	C163	GREENBRIER	003904 627
20	FAYETTE	C163	GREENBRIER	003904 628
21	EAYETTE	C165	<u>IERRICO</u>	
22	FAYETTE	C165	JERRICO	003903 606
23	FAYETTE	C165	JERRICO	003903 607
24	FAYETTE	C165	JERRICO	003903 608
25	PAYETTE	C165	JERRICO	003903 609
26	FAYETTE	C165	JERRICO	003903 610
27	FAYETTE	C165	JERRICO	003903 611

05/16/2022

Filed

48A67362-5797-4699-AB11-E136BF2C53FF: 000361 of 000530

1	FAYETTE CI	65 JERRICO	003903 612
2	FAYETTE CI	65 JERRICO	003903 613
3	FAYETTE CI	65 JERRICO	003903 614
4	FAYETTE CI	65 JERRICO	003903 615
5	FAYETTE CI	65 JERRICO	003903 618
6	FAYETTE CI	65 JERRICO	003903619
7	FAYETTE CIC	55 JERRICO	003903 620
8	FAYETTE CI	S JERRICO	003903 621
9	FAYETTE CIC	S JERRICO	003903699
10	FAYETTE CIC	S JERRICO	003904 635
11	FAYETTE C16	5 JERRICO	003904_636
12	FAYETTE C16	5 JERRICO	003904 637
13	FAYETTE C16	5 JERRICO	003904 638
14	SECTION 74.	KRS 5.274 IS REPEALE	D AND REENACTED TO READ AS
15	FOLLOWS:		
16	The Seventy-fourth Re	presentative District shall	consist of the following territory:
17			CENSUS
18	COUNTY PRE	C SECT NAME	TRACT BLCK SECT
19	MONTGOMERY		
20	<u>POWELL</u>		
21	WOLFE		
22	SECTION 75.	KRS 5.275 IS REPEALEI	AND REENACTED TO READ AS
23	FOLLOWS:		
24	The Seventy-fifth Repre	sentative District shall co	nsist of the following territory:
25			CENSUS
26	COUNTY PREC	SECT NAME	TRACT BLCK SECT
27	<u>FAYETTE</u>		

27

1	FAYETTE	B105	BROOKHAVEN		
2	FAYETTE	B110	<u>FAIRWAY</u>		
3	FAYETTE	B111	GAINESWAY		
4	FAYETTE	BIJI	GAINESWAY	003405 102	
5	FAYETTE	B111	GAINESWAY	003405 103	
6	FAYETTE	B111	GAINESWAY	003405 301	0301
7	FAYETTE	B111	GAINESWAY	003405 323	
8	FAYETTE	<u>B111</u>	GAINESWAY	003405 324	
9	FAYETTE	B111	GAINESWAY	003405 325	
10	FAYETTE	B112	GLENDOVER		
11	EAYETTE	B119	LAKESHORE		
12	FAYETTE	B120	LANSDOWNE		
13	FAYETTE	<u> </u>	<u>LEAWOOD</u>		
14	FAYETTE	B123	MC DOWELL		
15	FAYETTE	B125	MALABU		
16	FAYETTE	B127	MERRICK		
17	FAYETTE	B128	CHINOE VILLAGE		
18	FAYETTE	B135	SEVEN PARKS		
19	FAYETTE	B135	SEVEN PARKS	0024 105	<u>0201</u>
20	FAYETTE	B135	SEVEN PARKS	0024 106	
21	FAYETTE	B135	SEVEN PARKS	0024 501	
22	<u>FAYETTE</u>	B135	SEVEN PARKS	0024 502	
23	FAYETTE	B135	SEVEN PARKS	0024 503	
24	FAYETTE	B135	SEVEN PARKS	0024 504	
25	FAYETTE	B135	SEVEN PARKS	0024 505	
26	FAYETTE	B135	SEVEN PARKS	0024 506	0302
27	FAYETTE	B135	SEVEN PARKS	0024 510	

1	<u>FAYETTE</u>	B137	SHADELAND	
2	<u>FAYETTE</u>	B138	SHADY LANE	
3	FAYETTE	<u>B139</u>	SHRINE	
4	<u>FAYETTE</u>	B143	TATES CREEK	
5	FAYETTE	B143	TATES CREEK	003404 201
6	FAYETTE	B143	TATES CREEK	003404 202
7	FAYETTE	B143	TATES CREEK	003404 203
8	FAYETTE	B143	TATES CREEK	003404 204
9	FAYETTE	B143	TATES CREEK	003404 206
10	FAYETTE	B147	ZANDALE	
11	FAYETTE	B151	BLAIRMORE	
12	FAYETTE	B152	EDGEWATER	
13	FAYETTE	B155	ASCOT	
14	FAYETTE	B155	ASCOT	003405_313
15	FAYETTE	B158	PARK HILLS	
16	FAYETTE	<u>B166</u>	LAKEVIEW	
17	FAYETTE	B167	TURKEY FOOT	
18	FAYETTE	B168	MONTAVESTA	
19	FAYETTE	B169	MT. RAINIER	
20	FAYETTE	B171	BUCKHORN	
21	FAYETTE	B171	BUCKHORN	003403 203 0201
22	FAYETTE	B171	BUCKHORN	003403 207
23	FAYETTE	<u> 8171</u>	BUCKHORN	003403 208 0301
24	FAYETTE	B171	BUCKHORN	003403 208 0303
25	FAYETTE	B171	BUCKHORN	003403 209
26	FAYETTE	B171	BUCKHORN	003403 210
27	FAYETTE	B171	BUCKHORN	003403 211 0303

1	FAYETTE	<u>B180</u>	CENTURY HILLS			
2	FAYETTE	B180	CENTURY HILLS	00340	3 211	<u>0301</u>
3	FAYETTE	B181	TABORLAKE			
4	EAYETTE	<u>C113</u>	CHEVY CHASE			
5	<u>FAYETTE</u>	C120	DUKE			
6	FAYETTE	C122	ELLERSLIE			
7	FAYETTE	C134	MT. VERNON			
8	FAYETTE	C150	BEAVER CREEK			
9	FAYETTE	CISI	COVE LAKE			
10	<u>FAYETTE</u>	C156_	MT. TABOR			
11	FAYETTE	C157	RICHMOND RD.			
12	FAYETTE	C164	EAST HILLS			
13	SECTIO	N 76. KRS	5.276 IS REPEALED AN	D REENAC	TED TO	READ A
14	FOLLOWS:					
15	The Seventy-si	xth Represen	tative District shall consist	of the follow	in <i>e territ</i> i	orv:
16		•		Ma	-CENSU	
17	COUNTY	PREC SE	CT_NAME		BLCK	
18	FAYETTE		E EA EE	The state of the s	B C R	NEW 7
19						
20	RAYRTTR	A 146	TDIANGI E PADE			
44	FAYETTE	A146	TRIANGLE PARK	0001	620	0202
	FAYETTE	A146	TRIANGLE PARK	0001	520	0202
21	FAYETTE FAYETTE	A146	TRIANGLE PARK TRIANGLE PARK	0001	521	0201
21 22	FAYETTE FAYETTE	A146 A146	TRIANGLE PARK	0001	100	
21	FAYETTE FAYETTE	A146	TRIANGLE PARK TRIANGLE PARK	0001	521	<u>0201</u>
21 22	FAYETTE FAYETTE	A146 A146	TRIANGLE PARK TRIANGLE PARK TRIANGLE PARK	0001	521 522	<u>0201</u>
21 22 23	FAYETTE FAYETTE FAYETTE	A146 A146 A146	TRIANGLE PARK TRIANGLE PARK TRIANGLE PARK TRIANGLE PARK	0001 0001	521 522 617	<u>0201</u>
21 22 23 24	FAYETTE FAYETTE FAYETTE FAYETTE FAYETTE	A146 A146 A146 A146	TRIANGLE PARK TRIANGLE PARK TRIANGLE PARK TRIANGLE PARK TRIANGLE PARK	0001 0001 0001	521 522 617 619	<u>0201</u>
21 22 23 24 25	FAYETTE FAYETTE FAYETTE FAYETTE FAYETTE FAYETTE	A146 A146 A146 A146 A146 A146	TRIANGLE PARK TRIANGLE PARK TRIANGLE PARK TRIANGLE PARK TRIANGLE PARK TRIANGLE PARK	0001 0001 0001 0001	521 522 617 619 620	<u>0201</u>

05/16/2022

1	FAYETTE	A146	TRIANGLE PARK	0001	623	
2	FAYETTE	A146	TRIANGLE PARK	0001	624	
3	FAYETTE	A146	TRIANGLE PARK	0001	625	
4	FAYETTE	A146	TRIANGLE PARK	0001	717	
5	FAYETTE	A146	TRIANGLE PARK	0001	718	
6	FAYETTE	B144	TOWERS			
7	FAYETTE	C103	ASHLAND AVENUE			
8	FAYETTE	C105	AYLESFORD			
9	FAYETTE	<u>C109</u>	BRYAN STATION			
10	<u>FAYETTE</u>	C109	BRYAN STATION	0032	215	0202
11	FAYETTE	C109	BRYAN STATION	0032	217	0303
12	FAYETTE	C109	BRYAN STATION	0032	219	
13	EAVIETTE	C109	BRYAN STATION	0032	220	
14	FAYETTE	C109	BRYAN STATION	0032	221	
15	<u>FAYETTE</u>	C110	BUNKER			
16	FAYETTE	C110	BUNKER	0009	416	0202
17	<u>FAYETTE</u>	CIIO	BUNKER	0009	417	
18	FAYETTE	C110	BUNKER	0009	418	
19	FAYETTE	C110	BUNKER	0009	419	0202
20	FAYETTE	CIH	BUNKER	0009	420	0202
21	FAYETTE	CI12	CASTLEWOOD			
22	EAYETTE	C112	CASTILEWOOD	0014	101	
23	FAYETTE	CH2	CASTLEWOOD	0014	102	
24	FAYETTE	C112	CASTURNOOD	0014	104	
25	FAYETTE	CH2	CASTLEWOOD	0014	107	
26	FAYETTE	C112	CASTLEWOOD	0014	108	
27	FAYETTE	C112	CASTLEWOOD	0014	102	

1	FAYETTE	C112	CASTLEWOOD	0014 110	
2	FAYETTE	C112	CASTLEWOOD	0014 111	
3	FAYETTE	C112	CASTLEWOOD	0014 112	
4	FAYETTE	C112	CASTLEWOOD	0014 201	
5	FAYETTE	C112	CASTLEWOOD	0014 202	
6	FAYETTE	C112	CASTLEWOOD	0014 203	
7	FAYETTE	C112	CASTLEWOOD	0014 204	
8	FAYETTE	C112	CASTLEWOOD	0014 205	
9	FAYETTE	C112	CASTLEWOOD	0014 206	
10	FAYETTE	<u>C112</u>	CASTLEWOOD	0014 _207	
11	FAYETTE	<u>C112</u>	CASTLEWOOD	0014 208	
12	FAYETTE		CASTLEWOOD	0014 209	
13	FAYETTE	C112	CASTLEWOOD	<u>0014 210</u>	
14	FAYETTE	C112	CASTLEWOOD	0014 211	
15	FAYETTE	C112	CASTLEWOOD	0014 212	
16	FAYETTE	C112	CASTLEWOOD	0014 301	
17	FAYETTE	C112	CASTLEWOOD	0014 406	
18	FAYETTE	C112	CASTLEWOOD	0014 601	
19	FAYETTE	C112	CASTLEWOOD	0014 602	
20	FAYETTE	C114	CHILESBURG		
21	<u>FAYETTE</u>	C114	CHILESBURG	003901 115	0302
22	FAYETTE	C114	CHILESBURG	003901 116	
23	FAYETTE	C114	CHILESBURG	003901 201	
24	FAYETTE	C114	CHILESBURG	003901 203	0201
25	FAYETTE	C114	CHILESBURG	003903 401	0301
26	FAYETTE	C114	CHILESBURG	003903 402	
27	FAYETTE	CI14	CHILESBURG	003903 403	
			Dogo 202 of 282		

1	FAYETTE	C114	CHILESBURG	003903_404
2	FAYETTE	C114	CHILESBURG	003903 405
3	FAYETTE	C114	CHILESBURG	003903 406
4	FAYETTE	C114	CHILESBURG	003903 407
5	<u>FAYETTE</u>	C114	CHILESBURG	003903 410
6	FAYETTE	C114	CHILESBURG	003903 411
7	FAYETTE	C114	CHILESBURG	003903 414
8	FAYETTE	C114	CHILESBURG	003903 415
9	FAYETTE	C114	CHILESBURG	003903 416
10	FAYETTE	C114	CHILESBURG	003903_417
11	FAYETTE	C114	CHILESBURG	003903 418
12	FAYETTE	C114	CHILESBURG	003903 419
13	FAYETTE	C114	CHILESBURG	063903 421 0202
14	FAYETTE	C114_	CHILESBURG	003903 422
15	FAYETTE	C114	CHILESBURG	003903 423
16	<u>FAYETTE</u>	C114	CHILESBURG	003903 424
17	FAYETTE	C114	CHILESBURG	003903 425
18	FAYETTE	C114	CHILESBURG	003903 604
19	<u>FAYETTE</u>	C115	CLIFTON	
20	FAYETTE	C119	<u>DIXIE</u>	
21	<u>FAYETTE</u>	C119	DIXIE	0033 117
22	FAYETTE	C119	DIXIE	0033 120
23	FAYETTE	C119	DIXIE	0033 121
24	FAYETTE	<u>C119</u>	DIXIE	0033 132
25	FAYETTE	C119	DIXIE	0033 <u>133</u>
26	FAYETTE	C119	DIXIE	0033 134
27	FAYETTE	C119	DIXIE	<u>0033 135</u>

05/16/2022

Filed

1	FAYETTE	C119	DIXIE	0033 136	
2	FAYETTE	C119	DIXIE	0033 138	<u>_0303</u>
3	FAYETTE	C119	DIXIE	0033 142	
4	FAYETTE	C119	DIXIE	0033 143	
5	<u>FAYETTE</u>	C119	DIXIE	0033 147	
6	FAYETTE	C119	DIXIE	0033 148	0202
7	FAYETTE	C119	DIXIE	0033 149	0202
8	FAYETTE	C121	<u>EASTLAND</u>		
9	FAYETTE	C121	EASTLAND	0033 107	
10	EAYETTE		EASTLAND	0033 110	
11	FAYETTE	C[2]	<u>EASTLAND</u>	0033 111	
12	<u>FAYETTE</u>	C121	EASTLAND	0033 112	
13	FAYETTE	<u> </u>	EASTLAND	0033 113	
14	FAYETTE	<u>C121</u>	EASTLAND	0033 115	
15	FAYETTE	C121	<u>EASTLAND</u>	0033 116	
16	<u>FAYETTE</u>	_C121	EASTLAND	0033 138	0301
17	FAYETTE		EASTLAND	0033 139	0201
18	FAYETTE	C121	EASTLAND	0033 141	
19	FAYETTE		EASTLAND	0033 148	<u> 0201</u>
20	FAYETTE	C121	EASTLAND	0033 149	0201
21	FAYETTE	C121	EASTLAND	0033 150	
22	FAYETTE	C121	<u>EASTLAND</u>	0033 151	
23	FAYETTE	<u>C121</u>	EASTLAND	0033 152	
24	FAYETTE	<u>C121</u>	<u>EASTLAND</u>	0033 153	
25	FAYETTE	C121	EASTLAND	0033 154	
26	FAYETTE	C121	EASTLAND	0033 155	
27	FAYETTE	C121	EASTLAND	0033 156	
21	**************************************		Page 294 of 382		
			Page /44 OT 18/		

HERMITAGE

HERMITAGE

HERMITAGE

FAYETTE

FAYETTE

FAYETTE

C127

C127

C127

303

304

307

0032

0032

0032

0202

0202

0202

25

26

27

21

1	FAYETTE	C127	HERMITAGE	0032	316	0202
2	<u>FAYETTE</u>	C128	HOLLYWOOD			
3	<u>FAYETTE</u>	C129	IDLE HOUR			
4	<u>FAYETTE</u>	C130	KENWICK			
5	FAYETTE	C131	LAWRENCE			
6	FAYETTE	C131	LAWRENCE	0001	616	
7	FAYETTE	C131	LAWRENCE	0001	618	
8	FAYETTE	C131	LAWRENCE	0001	701	
9	<u>FAYETTE</u>	C131	LAWRENCE	0001	702	
10	FAYETTE	C131	LAWRENCE	0001	707	
11	<u>FAYETTE</u>	C131	LAWRENCE	0001	716	
12	FAYETTE	<u> </u>	LAWRENCE	0001	<u>719</u>	
13	FAYETTE	C131	LAWRENCE	0008	<u> 101</u>	
14	FAYETTE	C131	LAWRENCE	0008	205	
15	FAYETTE	<u>C131</u>	LAWRENCE	0008	206	
16	FAYETTE	C131	LAWRENCE	0008	209	
17	FAYETTE	C131	LAWRENCE	0008	210	
18	FAYETTE	C131	LAWRENCE	0009	210	
19	FAYETTE	C131	LAWRENCE	0009	211	
20	FAYETTE	C131	LAWRENCE	0009	212	
21	FAYETTE	C[3]	LAWRENCE	0009	301	
22	FAYETTE		LAWRENCE	0009	<u> 302</u>	
23	FAYETTE		LAWRENCE	0009	303	
92	FAYETTE		LAWRENCE	0009	304	
24	FAYETTE		LAWRENCE	0009	<u> 305</u>	
25		C131	LAWRENCE	0009	<u> 306</u>	
26	FAYETTE	C131	LAWRENCE	0009	<i>307</i>	
27	<u>FAYETTE</u>				_	
d	22-CI-0	0047 05/10	5/2022 Page 296 01 38 2 2	n, Franklin Circu	iit Clerk	

22-CI-00047

05/16/2022

1	FAYETTE	C131	LAWRENCE	0009	<u> 308</u>	
2	FAYETTE	C131	LAWRENCE	0009	309	
3	FAYETTE	C131	LAWRENCE	0009	401	
4	FAYETTE	C131	LAWRENCE	0009	402	
5	FAYETTE	C131	LAWRENCE	0009	403	
6	FAYETTE	C]31	LAWRENCE	0009	404	
7	FAYETTE	C131	LAWRENCE	0009	405	
8	<u>FAYETTE</u>	C131	LAWRENCE	0009	406	
9	FAYETTE	C131	LAWRENCE	0009	409	
10	FAYETTE	<u>C131</u>	LAWRENCE	0009	410	
11	FAYETTE	C131	LAWRENCE	0009	411	
12	FAYETTE	C131	LAWRENCE	0009	<u>412</u>	
13	FAYETTE	C131	LAWRENCE	0009	<u>413</u>	
14	FAYETTE	C131	LAWRENCE	0009	414	
15	FAYETTE	C131	LAWRENCE	0009	<u>415</u>	
16	FAYETTE	C131	LAWRENCE	0009	416	0201
17	FAYETTE	C131	LAWRENCE	0009	419	0201
18	FAYETTE	C131	LAWRENCE	0009	420	0201
19	FAYETTE	C132	LIBERTY HEIGHTS			
20	FAYETTE	C135	NORTHERN			
21	FAYETTE	C†35	NORTHERN	0032	204	0201
22	FAYETTE	C135	NORTHERN	0032	205	
23	FAYETTE	C135	NORTHERN	0032	211	0201
24	FAYETTE	C135	NORTHERN	0032	212	0201
25	FAYETTE	C135	NORTHERN	0032	213	0201
26	<u> FAYETTE</u>	C135	NORTHERN	0032	214	
27	EAYETTE	C135	NORTHERN	0032		0301

Filed

1	FAYETTE	C135	NORTHERN	0032	222	
2	FAYETTE	C135	NORTHERN	0032	303	0201
3	<u>FAYETTE</u>	C135	NORTHERN	0032	304	0201
4	FAYETTE	C135	NORTHERN	0032	307	0201
5	<u>FAYETTE</u>	C135	NORTHERN	0032	316	0201
6	FAYETTE	C135	NORTHERN	0032	317	
7	FAYETTE	C135	NORTHERN	0032	318	
8	<u>FAYETTE</u>	C135	NORTHERN	0032	320	
9	FAYETTE	C135	NORTHERN	0032	321	
10	FAYETTE	C135	NORTHERN	0032	322	
11	FAYETTE	C135	NORTHERN	0032	<u> 323</u>	
12	<u>FAYETTE</u>	C135	NORTHERN	0032	<u> 324</u>	
13	<u>FAYETTE</u>	C135	NORTHERN	_0032	325	
14	FAYETTE	C135	NORTHERN	0032	326	
15	<u>FAYETTE</u>	C137	ROOKWOOD			
16	FAYETTE	C138	VICTORY			
17	FAYETTE	C140	WALTON			
18	FAYETTE	C141	WARFIELD PLACE			
19	<u>FAYETTE</u>	C141	WARFIELD PLACE	0015	101	0202
20	FAYETTE	C141	WARFIELD PLACE	0015	105	0201
21_	FAYETTE	C141	WARFIELD PLACE	0015	203	0201
22	FAYETTE	- C141	WARFIELD PLACE	0015	204	0201
23	FAYETTE	C141	WARFIELD PLACE	0015	205	0202
24	FAYETTE	<u> </u>		0015		
25	FAYETTE	C141		0015	301	0201
26	FAYETTE		WARFIELD PLACE		302	
27			WARFIELD PLACE			
21	FAILLIE					

22-CI-00047

1	<u>FAYETTE</u>	C141	WARFIELD PLACE	0015 304	
2	FAYETTE	C141_	WARFIELD PLACE	0015 305	
3	FAYETTE	C141	WARFIELD PLACE	0015 306	
4	<u>FAYETTE</u>	C141	WARFIELD PLACE	0015 307	
5	FAYETTE	C141	WARFIELD PLACE	0015 308	
6	FAYETTE	C141	WARFIELD PLACE	0015 309	
7	<u>FAYETTE</u>	C141	WARFIELD PLACE	0015 310	
8	<u>FAYETTE</u>	C141	WARFIELD PLACE	0015 311	
9	FAYETTE	<u>C141</u>	WARFIELD PLACE	0015 312	
10	<u>FAYETTE</u>	C141	WARFIELD PLACE	0015 313	
11	FAYETTE	C141	WARFIELD PLACE	0015 314	
12	FAYETTE	C141	WARFIELD PLACE	0015 315	
13	FAYETTE	C141	WARFIELD PLACE	0015 316	
14	FAYETTE	C141	WARFIELD PLACE	0015 317	
15	FAYETTE	C141	WARFIELD PLACE	0015 318	
16	FAYETTE	C141	WARFIELD PLACE	0015 319	
17	<u>FAYETTE</u>	C141	WARFIELD PLACE	0016 101	
18	FAYETTE	C141	WARFIELD PLACE	0016 102	
19	FAYETTE	C141	WARFIELD PLACE	0016 103	0201
20	FAYETTE	C141	WARFIELD PLACE	0016 109	0201
21	FAYETTE	C141	WARFIELD PLACE	0016 112	0201
22	FAYETTE	C141	WARFIELD PLACE	0016 113	<u>0201</u>
23	FAYETTE	C141	WARFIELD PLACE	0016 114	
24	FAYETTE	C142	WOODLAND		
25	FAYETTE	C143	WOODSPOINT		
26	<u>FAYETTE</u>	C144	ALSAB		
27	FAYETTE	C145	AUGUSTA		

1	FAYETTE	C145	AUGUSTA	0033	105	
2	FAYETTE	C145	AUGUSTA	0033	106	
3	FAYETTE	C145	AUGUSTA	0033	109	
4	FAYETTE	C]45	AUGUSTA	0033	114	
5	FAYETTE	C145	AUGUSTA	0033	<u>137</u>	
6	FAYETTE	C145	AUGUSTA	0033	138	0302
7	FAYETTE	C145	AUGUSTA	0033	139	0202
8	FAYETTE	<u>C145</u>	AUGUSTA	0033	140	
9	<u>FAYETTE</u>	C148	DELAWARE			
10	FAYETTE	C165	JERRICO			
11	<u>FAYETTE</u>	C165	JERRICO	003901	115	0303
12	FAYETTE	C165	JERRICO	003901	202	
13	FAYETTE	C165	JERRICO	003901	203	0202
14	FAYETTE	C167	RIO DOSA			
15	SECTION	N 77. KRS	5.277 IS REPEALED AND F	EENACTI	ED TO	READ AS
16	FOLLOWS:					
17	The Seventy-se	venth Repres	entative District shall consist o	f the follo	ving te	rritory:
18					CENSU	<u>S</u>
19	COUNTY	PREC_SE	CT_NAME	TRACT	BLCK	SECT
20	FAYETTE					
21	FAYETTE	A[04	BELL SCHOOL HOUSE			
22	FAYETTE	A104	BELL SCHOOL HOUSE	0037	232	
23	FAYETTE	A104	BELL SCHOOL HOUSE	0037	233	
24	FAYETTE	A104	BELL SCHOOL HOUSE	0037	234	
25	FAYETTE	A104	BELL SCHOOL HOUSE	0037	256	
26	FAYETTE	A104	BELL SCHOOL HOUSE	0037	257	
27	FAYETTE	A104	BELL SCHOOL HOUSE	0037	322	
41	PAUELIE	A				

1	8
-	75 of 000530
	53FF - 0003
	FISGRESOF
	JEDO AR11.
	7262-5707
	ARAG

,
L V CCC
TOPO LINE
2000

ш
111213

1	FAYETTE	A104	BELL SCHOOL HOUSE	0037	323	
2	FAYETTE	A104	BELL SCHOOL HOUSE	0037	324	
3	FAYETTE	A104	BELL SCHOOL HOUSE	0037	<u>343</u>	
4	FAYETTE	A104	BELL SCHOOL HOUSE	0037	<u> 344</u>	
5	FAYETTE	A107	DAVIDSON COURT			
6	FAYETTE	A109	DOUGLAS-WASHINGTON			
7	FAYETTE	A109	DOUGLAS-WASHINGTON	0011	105	
8	FAYETTE	A109	DOUGLAS-WASHINGTON	0011	106	
9	FAYETTE	A109	DOUGLAS-WASHINGTON	0011	107	
10	FAYETTE	A109	DOUGLAS-WASHINGTON	0011	108	
11	<u>FAYETTE</u>	A109	DOUGLAS-WASHINGTON	0011	109	
12	FAYETTE	A109	DOUGLAS-WASHINGTON	0011	117	0202
13	FAYETTE	A109	DOUGLAS-WASHINGTON	0011	201	
14	FAYETTE	A109	DOUGLAS-WASHINGTON	0011	202	
15	FAYETTE	A109	DOUGLAS-WASHINGTON	0011	203	
16	FAYETTE	A109	DOUGLAS-WASHINGTON	0011	204	
17	FAYETTE	A109	DOUGLAS-WASHINGTON	0011	205	
18	FAYETTE	A109	DOUGLAS-WASHINGTON	0011	206	
19	FAYETTE	A109	DOUGLAS-WASHINGTON	0011	207	
20	FAYETTE	A109	DOUGLAS-WASHINGTON	0011	208	
21	FAYETTE	A109	DOUGLAS-WASHINGTON	0011		
22	FAYETTE	A109	DOUGLAS-WASHINGTON	0011		
			DOUGLAS-WASHINGTON	0011		
23	<u>FAYETTE</u>	A109				
24	FAYETTE	_A109	DOUGLAS-WASHINGTON	0011		
25	<u>FAYETTĒ</u>	A109	DOUGLAS-WASHINGTON	0011		
26	FAYETTE	_A109	DOUGLAS-WASHINGTON	0011		7
27	<u>FAYETTE</u>	A109	DOUGLAS-WASHINGTON	0011		
	22-CI-00047	05/16	/2022 Ama Feldman, Frank	din Circui	t Clerk	

1	<u>FAYETTE</u>	A109	DOUGLAS-WASHINGTON	0011	312	
2	FAYETTE	A109	DOUGLAS-WASHINGTON	0011	<i>313</i>	
3	FAYETTE	A109	DOUGLAS-WASHINGTON	0011	327	
4	FAYETTE	A109	DOUGLAS-WASHINGTON	0011	329	
5	FAYETTE	A109	DOUGLAS-WASHINGTON	0012	116	0201
6	FAYETTE	A109	DOUGLAS-WASHINGTON	0012	117	0201
7	FAYETTE	A109	DOUGLAS-WASHINGTON	0012	119	0201
8	FAYETTE	AIII	FAIRLAWN			
9	FAYETTE	AII2	FAYETTE PARK			
10	FAYETTE	A115	GREEN ACRES			
11	FAYETTE	A116	GREENDALE			
12	FAYETTE	A117	HAMPTON COURT			
13	FAYETTE	A119	ARLINGTON-IMPERIAL			
14	FAYETTE	A120	<u>IULIUS MARKS</u>			
15	FAYETTE	A126	MARLBORO			
16	FAYETTE	A130	OAKWOOD			
17	FAYETTE	A133	PRESTON INN			
18	FAYETTE	A133	PRESTON INN	0001	101	
19	FAYETTE	A133	PRESTON INN	0001	102	
20	<u>FAYETTE</u>	A133	PRESTON INN	0001	105	
21	FAYETTE	A133	PRESTON INN	0001	106	
22	FAYETTE	A133	PRESTON INN	0001	110	
23	FAYETTE	A133	PRESTON INN	0001	111	
24	FAYETTE	A133	PRESTON INN	_0001	112	
25	FAYETTE	A133	PRESTON INN	0001	114	
26	FAYETTE		PRESTON INN	0001	<u>115</u>	
-0 27	FAYETTE	A133	PRESTON INN	0001	204	0201
_,						

48A67362-5797-4699-AB11-E436BF2C53FF: 0003777 of 000530

EXH: 000305 of 000384

1	FAYETTE	A133	PRESTON INN	0002 601
2	FAYETTE	A133	PRESTON INN	0002 602
3	FAYETTE	A133	PRESTON INN	0002 603
4	FAYETTE	A133	PRESTON INN	0002 604
5	FAYETTE	A133	PRESTON INN	0002 606
6	FAYETTE	A133	PRESTON INN	0002 607
7	<u>FAYETTE</u>	A133	PRESTON INN	0002 608
8	FAYETTE	A134	<u>RADCLIFFE</u>	
9	FAYETTE	A135	ST. MARTINS	
10	FAYETTE	<u>A]44</u>	WINBURN	
11	FAYETTE	A146	TRIANGLE PARK	
12	FAYETTE	A146	TRIANGLE PARK	0001 116
13	<u>FAYETTE</u>	A146	TRIANGLE PARK	0001 120
14	FAYETTE	A146	TRIANGLE PARK	0001 121
15	FAYETTE	A146	TRIANGLE PARK	0001 201
16	FAYETTE	A146	TRIANGLE PARK	0001 202
17	FAYETTE	A146	TRIANGLE PARK	0001 203
18	FAYETTE	A146	TRIANGLE PARK	0001 204 0202
19	FAYETTE	A146	TRIANGLE PARK	0001 205
20	<u>FAYETTE</u>	A146	TRIANGLE PARK	0001 206
21	FAYETTE	A146	TRIANGLE PARK	0001 211
22	FAYETTE	A146	TRIANGLE PARK	0001 212
23	FAYETTE	A146	TRIANGLE PARK	0001 213
24	<u>FAYETT</u> E	A146	TRIANGLE PARK	0001 214
25	FAYETTE	A146	TRIANGLE PARK	0001 215
26	FAYETTE	A146	TRIANGLE PARK	0001216
27	FAYETTE	A146	TRIANGLE PARK	0001 305

Filed

05/16/2022

1	<u>FAYETTE</u>	A146	TRIANGLE PARK	0001	<u> 306</u>	
2	FAYETTE	A146	TRIANGLE PARK	0001	<u> 307</u>	
3	FAYETTE	A146	TRIANGLE PARK	0001	308	
4	FAYETTE	A146	TRIANGLE PARK	0001	<u> 309</u>	
5	FAYETTE	A146	TRIANGLE PARK	0001	310	
6	FAYETTE	A146	TRIANGLE PARK	0001	311	0201
7	FAYETTE	A146	TRIANGLE PARK	0001	316	
8	FAYETTE	A146	TRIANGLE PARK	0001	404	0302
9	FAYETTE	A146	TRIANGLE PARK	0001	406	
10	FAYETTE	A146	TRIANGLE PARK	0001	407	
11	FAYETTE	A146	TRIANGLE PARK	0001	408	
12	FAYETTE	A146	TRIANGLE PARK	0001	_411	
13	FAYETTE	A146	TRIANGLE PARK	0001	412	
14	FAYETTE	A146	TRIANGLE PARK	0001	413	
15	FAYETTE	A146	TRIANGLE PARK	0001	414	
16	FAYETTE	A146	TRIANGLE PARK	0001	415	
17	FAYETTE	A146	TRIANGLE PARK	0001	421	
18	FAYETTE	A146	TRIANGLE PARK	0001	510	
19	FAYETTE	A146	TRIANGLE PARK	0001	<i>511</i>	
20	<u> FAYETTE</u>	A148	ALABAMA			
21	FAYETTE	A149	ASPENDALE-BLUEGRASS			
22	<u>FAYETTE</u>	A150	CAMPSIE			
23	FAYETTE	A152	HIGHLANDS			
24	FAYETTE	A155	OHIO-WALNUT			
25	FAYETTE	<u>C112</u>	CASTLEWOOD			
26	FAYETTE	C112	CASTLEWOOD	0003	101	
27	FAYETTE	C112	CASTLEWOOD	0003	102	

05/16/2022

1	FAYETTE	C112	CASTLEWOOD	0003	103
2	FAYETTE	C112	CASTLEWOOD	0003	107
3	FAYETTE	C112	CASTLEWOOD	0003	113
4	FAYETTE	C112	CASTLEWOOD	0003	114
5	FAYETTE	C112	CASTLEWOOD	0004	401
6	FAYETTE	C112	CASTLEWOOD	0004	405
7	FAYETTE	C112	CASTLEWOOD	0004	406
8	FAYETTE	C112	CASTLEWOOD	0014	401
9	FAYETTE	C112	CASTLEWOOD	0014	404
10	FAYETTE	C112	CASTLEWOOD	0014	405
11	FAYETTE	C112	CASTLEWOOD	0014	407
12	FAYETTE	C112	CASTLEWOOD	0014	408
13	FAYETTE	C112	CASTLEWOOD	0014	409
14	FAYETTE	C123	<u>EMERSON</u>		
15	FAYETTE	C123	EMERSON	0004	101
16	FAYETTE	C123	EMERSON	0004	102
17	FAYETTE	C123	EMERSON	0004	103
18	FAYETTE	C123	EMERSON	0004	104
19	FAYETTE	C123	EMERSON	0004	105
20	FAYETTE	C123	EMERSON	0004	106
21	FAYETTE	C123	EMERSON	0004	107
22	FAYETTE	C123	EMERSON	0004	108
23	FAYETTE	C123	EMERSON	0004	109
24	FAYETTE	C123	EMERSON	0004	110
25	FAYETTE	C123	EMERSON	0004	111
26	FAYETTE	C123	EMERSON	0004	402
27	FAYETTE	C123	EMERSON	0004	403

1	FAYETTE	C123	EMERSON	0004	<u>407</u>	
2	FAYETTE	C123	EMERSON	0004	408	
3	FAYETTE	C123	EMERSON	0004	409	
4	FAYETTE		EMERSON	0004	410	
5	FAYETTE	C123	EMERSON	0004	<u>411</u>	
6	FAYETTE	C123	EMERSON	0004	412	
7	<u>FAYETTE</u>	C123	EMERSON	0004	413	
8	FAYETTE	C123	EMERSON	0015	104	<u>0201</u>
9	FAYETTE	C127	<u>HERMITAGE</u>			
10	FAYETTE	C127	HERMITAGE	0032	<u> 301</u>	
11	FAYETTE	C127	HERMITAGE	0032	<u>302</u>	
12	FAYETTE	C127	HERMITAGE	0032	<u>312</u>	•
13	FAYETTE	C127	HERMITAGE	0032	313	
14	FAYETTE		HERMITAGE	0032	314	0202
15	FAYETTE	C135	NORTHERN			
16	FAYETTE	C135	<u>NORTHERN</u>	0032	314	0201
17	FAYETTE	C135	NORTHERN	0032	<u>319</u>	
18	<u>FAYETTE</u>	<u>C141</u>	WARFIELD PLACE			
19	FAYETTE	C141	WARFIELD PLACE	0015	104	0202
20	FAYETTE	<u>C149</u>	BLUE ACRES			
21	SECTION	78. KRS 5.:	278 IS REPEALED AND RE	ENACT	ED TO	READ AS
22	FOLLOWS:					
23	The Seventy-eigh	th Represent	ative District shall consist of t	<u>he follon</u>	ing terri	<u>югу:</u>
24				=	-CENSUS	
25	COUNTY	PREC SECT	NAME	TRACI	BLCK	SECT
26	<u>FAYETTE</u>					
27		_A101	ALEXANDRIA			

05/16/2022

1	FAYETTE	A103	BEAUMONT		
2	FAYETTE	A113	GARDEN SPRINGS		
3	FAYETTE	A114	GIBSON PARK		
4	FAYETTE	A114	GIBSON PARK	0019 109	
5	FAYETTE	A114	GIBSON PARK	0019 110	
6	FAYETTE	A114	GIBSON PARK	0019 112	
7	FAYETTE	A114	GIBSON PARK	0019 113	
8	FAYETTE	A114	GIBSON PARK	0019 121	0202
9	<u>FAYETTE</u>	AII4	GIBSON PARK	0019 124	
10	FAYETTE	A114	GIBSON PARK	0019 125	
11	FAYETTE	A114	GIBSON PARK	0019 126	
12	FAYETTE	All4	GIBSON PARK	0019 127	
13	FAYETTE	AII4	GIBSON PARK	0019 128	
14	FAYETTE	AII4	GIBSON PARK	0019 129	
15	FAYETTE	AII4	GIBSON PARK	0019 130	
16	FAYETTE	AII4	GIBSON PARK	0019 131	
17	FAYETTE	All4	GIBSON PARK	0026 101	0201
18	FAYETTE	A114	GIBSON PARK	0026 102	0202
19	FAYETTE	AII4	GIBSON PARK	0026 103	0201
20	FAYETTE	AII4	GIBSON PARK	0026 104	0201
21	<u>FAYETTE</u>	Á114	GIBSON PARK	0026 105	0201
22	<u>FAYETTE</u>	A114	GIBSON PARK	0026 106	0303
23	FAYETTE	AII4	GIBSON PARK	0026 109	
24	FAYETTE	A114	GIBSON PARK	0026 110	
25	FAYETTE	A114	GIBSON PARK	0026111	
26	FAYETTE	A114	GIBSON PARK	0026 112	
27	FAYETTE	AII4	GIBSON PARK	0026 113	
			· · · · · · · · · · · · · · · · · · ·		

1	FAYETTE	A121	<u>KEYS</u>	
2	FAYETTE	A123	LANE ALLEN	
3	FAYETTE	A132	PINE MEADOWS	
4	FAYETTE	A132	PINE MEADOWS	0019 105
5	FAYETTE	A132	PINE MEADOWS	0019 121 0201
6	FAYETTE	A132	PINE MEADOWS	0026 102 0201
7	FAYETTE	A132	PINE MEADOWS	0026 103 0202
8	FAYETTE	A132	PINE MEADOWS	0026 104 0202
9	<u>FAYETTE</u>	A132	PINE MEADOWS	0026 105 0202
10	FAYETTE	A132	PINE MEADOWS	0026 106 0302
11	FAYETTE	A132	PINE MEADOWS	0026 407 0202
12	FAYETTE	A132	PINE MEADOWS	0026 408 0202
13	FAYETTE	A132	PINE MEADOWS	0026 409 0303
14	FAYETTE	_A132	PINE MEADOWS	0026 501 0202
15	FAYETTE	A136	SKYCREST	
16	FAYETTE	A138	THE COLONY	
17	FAYETTE	A139	TURFLAND	
18	FAYETTE	A145	WOLF RUN	
19	FAYETTE	A145	WOLF RUN	0026 401 0201
20	<u>FAYETTE</u>	A145	WOLF RUN	0026 402 0201
21	FAYETTE	A145	WOLF RUN	0026 407 0201
22	<u>FAYETTE</u>	A145	WOLF RUN	0026 408 0201
23	FAYETTE	A145	WOLF RUN	0026 409 0301
24	FAYETTE	A145	WOLF RUN	0026 501 0201
25	FAYETTE	A151	CLAYS MILL	
26	FAYETTE	A156	<u>PERSHING</u>	
27	FAYETTE	A157	HARRODS HILL	

Filed

1	FAYETTE	AI58	ARMORY		
2	FAYETTE	A159	CAVE HILL		
3	FAYETTE	A159	CAVE HILL	004202 112	0202
4	FAYETTE	A159	CAVE HILL	004202 114	
5	<u>FAYETTE</u>	A159	CAVE HILL	004202 115	<u>0404</u>
6	FAYETTE	A159	CAVE HILL	004202 116	
7	FAYETTE	A159	CAVE HILL	004202 122	
8	FAYETTE	A159	CAVE HILL	004202 123	
9	FAYETTE	B101	CLEMENS HTS.		
10	FAYETTE	B101	CLEMENS HTS.	004203 310	<i>0303</i>
11	FAYETTE	B102	BARKLEY		
12	FAYETTE	B108	<u>DEERFIELD</u>		
13	FAYETTE	B113	GOODRICH		
14	FAYETTE	B114	HILL-N-DALE		
15	FAYETTE	B116	TWIN OAKS		
16	FAYETTE	B117	KEITHSHIRE		
17	<u>FAYETTE</u>	B117	KEITHSHIRE	0036 204	0201
18	FAYETTE	B117	KEITHSHIRE	0036 211	0401
19	FAYETTE	B117	KEITHSHIRE	0036 212	0202
20	FAYETTE	B117	<u>KEITHSHIRE</u>	0036 213	0201
21	FAYETTE	B117	KEITHSHIRE	0036 215	
22	FAYETTE	B117	KEITHSHIRE	0036 301	
23	FAYETTE	B117	KEITHSHIRE		0201
24	FAYETTE	B117	KEITHSHIRE	004203 310	777 77
25	FAYETTE	B117	KEITHSHIRE	004203 311	
26	FAYETTE	B118		VIPTAUS 311	
			LAFAYETTE		
27	<u>FAYETTE</u>	B129	<u>MONTICELLO</u>		

22-CI-00047

1	FAYETTE	B129	MONTICELLO	0036 111	0404
2	FAYETTE	B129	MONTICELLO	0036 112	0303
3	FAYETTE	B129	MONTICELLO	004204 101	
4	FAYETTE	B129	MONTICELLO	004204 102	
5	<u>FAYETTE</u>	B129	MONTICELLO	004204 103	
6	FAYETTE	B129	MONTICELLO	004204 104	
7	<u>FAYETTE</u>	B129	MONTICELLO	004204 105	
8	FAYETTE	B129	MONTICELLO	004204106	
9	FAYETTE	B129	MONTICELLO	004204 107	0202
10	<u>FAYETTE</u>	B129	MONTICELLO	004204 108	0202
11	FAYETTE	B129	MONTICELLO	004204 109	0202
12	<u>FAYETTE</u>	B129	MONTICELLO	004204 110	0202
13	FAYETTE	B129	MONTICELLO	004204 112	<u>0303</u>
14	FAYETTE	B129	MONTICELLO	004204_122	
15	FAYETTE	B129	MONTICELLO	004204 123	
16	<u>FAYETTE</u>	B129_	MONTICELLO	004204 124	
17	<u>FAYETTE</u>	B129	MONTICELLO	004204 128	0201
18	FAYETTE	B129	MONTICELLO	004204 129	
19	FAYETTE	<u>B129</u>	MONTICELLO	004204 130	
20	FAYETTE	B129	MONTICELLO	004204 131	
21	FAYETTE	B129	MONTICELLO	004204 132	
22	FAYETTE	B129	MONTICELLO	004204 201	
23	FAYETTE	<u>B130</u>	OPEN GATES		
24	FAYETTE	B132	PICADOME		
25	FAYETTE	B135	SEVEN PARKS		
26	FAYETTE	B135	SEVEN PARKS	0025 101	
27	FAYETTE	B135	SEVEN PARKS	0025 102	
41					

1	FAYETTE	B135	SEVEN PARKS	0025 103	
2	FAYETTE	B135	SEVEN PARKS	0025 104	
3	<u>FAYETTE</u>	B135	SEVEN PARKS	0025 105	
4	FAYETTE	B135	SEVEN PARKS	0025 106	
5	<u>FAYETTE</u>	B135	SEVEN PARKS	0025 107	
6	FAYETTE	B135	SEVEN PARKS	0025 108	
7	FAYETTE	B135	SEVEN PARKS	0025 109	
8	FAYETTE	B135	SEVEN PARKS	0025 110	
9	FAYETTE	B135	SEVEN PARKS	0025 111	
10	<u>FAYETTE</u>	B135	SEVEN PARKS	0025 119	0202
11	FAYETTE	B135	SEVEN PARKS	0025 120	
12	FAYETTE	B135	SEVEN PARKS	0025 121	
13	FAYETTE	B141	STONE		
14	FAYETTE	B141	STONE	004204 112	0302
15	FAYETTE	B141	STONE	004204 114	0302
16	FAYETTE	B141	STONE	004204 115	
17	FAYETTE	B141	STONE	004204 133	0201
18	<u>FAYETTE</u>	B141	STONE	004204 140	0201
19	FAYETTE	B142	STONEWALL		
20	<u>FAYETTE</u>	B150	ROBINWOOD		
21	FAYETTE	B154	TUDOR		
22	FAYETTE	B156	BAYSWATER		
23	FAYETTE	B156	BAYSWATER	0036 111	0401
24	FAYETTE	B156	BAYSWATER	0036 112	0301
25	FAYETTE	B156	BAYSWATER	0036 116	0201
26	FAYETTE	B156	BAYSWATER	0036 201	0201
27	<u> FAYETTE</u>	B156	BAYSWATER	0036 202	
	AA CT	0.5/2.5/0		111 01 1 01	

BR135900.100-1359

1	FAYETTE	B156	BAYSWATER	0036 203	
2	FAYETTE	B156	BAYSWATER	0036 204	0202
3	FAYETTE	B156	BAYSWATER	0036 205	
4	FAYETTE	B156	BAYSWATER	0036 206	0201
5	FAYETTE	B156	BAYSWATER	0036 208	0202
6	FAYETTE	B156	BAYSWATER	0036 210	0202
7	FAYETTE	B156	BAYSWATER	0036 211	0402
8	FAYETTE	B156	BAYSWATER	0036 211	0404
9	FAYETTE	B156	BAYSWATER	0036 212	0201
10	FAYETTE	B156	BAYSWATER	0036 213	0202
11	FAYETTE	B156	BAYSWATER	004204 111	0201
12	FAYETTE	B156	BAYSWATER	004204 114	0301
13	FAYETTE	B159	SOUTHVIEW		
14	FAYETTE	B163	<u>PLANTATION</u>		
15	FAYETTE	B163	PLANTATION	0036 307	0301
16	FAYETTE	B163	PLANTATION	0036 311	
17	FAYETTE	B163	PLANTATION	004203 301	
18	FAYETTE	B163	PLANTATION	004203 302	
19	FAYETTE	B163	PLANTATION	004203 303	
20	<u>FAYETTE</u>	B163	PLANTATION	004203 304	
21	FAYETTE	B163	PLANTATION	004203 305	
22	FAYETTE	B163	PLANTATION	004203 306	
23	FAYETTE	B163	PLANTATION	004203 307	
24	FAYETTE	B163	PLANTATION	004203 308	
25	FAYETTE	B163	PLANTATION	004203 309	
26	FAYETTE	B163	PLANTATION	004203 310	0301
27		B172			
-					

Filed

1	FAYETTE	B172	SHILLITO	004204	128	<u>0202</u>
2	FAYETTE	B172	SHILLITO	004204	133	<u>0202</u>
3	FAYETTE	C110	BUNKER			
4	FAYETTE	CHO	BUNKER	0018	<u> 101</u>	
5	<u> FAYETTE</u>	C110	BUNKER	0018	102	
6	FAYETTE	C110	BUNKER	0018	<u> 103</u>	
7	FAYETTE	C110	BUNKER	0018	<u> 104</u>	
8	FAYETTE	C110	BUNKER	0018	<u> 105</u>	
9	<u>FAYETTE</u>	C110	BUNKER	0018	106	
10	FAYETTE	C110	BUNKER	0018	107	
11	FAYETTE	<u>C110</u>	BUNKER	0018	108	
12	FAYETTE	_C110	BUNKER	0018	201	
13	FAYETTE	C110	BUNKER	0018	202	
14	<u>FAYETTE</u>	C110	BUNKER	0018	203	
15	FAYETTE	C110	BUNKER	0018	204	
16	SECTION	1 79. KRS	5.279 IS REPEALED	AND REENACT	ED TO F	EAD AS
17	FOLLOWS:					
18	The Seventy-ni	nth Represen	tative District shall con	nsist of the followi	ng territo	ry:
19				<u>=</u>	CENSUS-	<u></u>
20	COUNTY	PREC SE	CT_NAME	TRACT	BLCK	SECT
21	BRACKEN	-				
22	FLEMING					
23	MASON					
24	SECTION	1 80. KRS	5.280 IS REPEALED	AND REENACT	ED TO I	READ AS
25	FOLLOWS:					
26	The Eightieth I	Representativ	e District shall consist	of the following to	erritory:	
27					-CENSUS	

22	-U	T-0(004/
			1
			- 4

1 2	COUNTY MADISON MADISON	PREC_SECT	NAME	TRACT	BLCK	SECT
2	_					
	MADISON					
3		AIOI	BLUE LICK			
4	MADISON	A102	EAST BEREA			
5	MADISON	A103	GAY-STEPHENS			
6	MADISON	A104	NORTH BEREA			
7	MADISON	A105	SOUTH BEREA			
8	MADISON	A106	WEST BEREA			
9	MADISON	A107	CLAY			
10	MADISON	A108	MENALES-TODD			
11	MADISON	A109	BIG HILL			
12	MADISON	B107	BURNAM-HIGH POINT			
13	MADISON	B108	TEVIS-COTTONBURG			
14	MADISON	B108	TEVIS-COTTONBURG	0108	<u> 325</u>	
15	MADISON	B108	TEVIS-COTTONBURG	0108	326	
16	MADISON	B108	TEVIS-COTTONBURG	0108	<i>333</i>	
17	MADISON	B108	TEVIS-COTTONBURG	0108	<u> 334</u>	
18	MADISON	B108	TEVIS-COTTONBURG	0108	<i>335</i>	
19	MADISON	B108	TEVIS-COTTONBURG	0108	338	0302
20	MADISON	B108	TEVIS-COTTONBURG	0108	339	0301
21	MADISON	B108	TEVIS-COTTONBURG	0108	341	0201
22	MADISON	B108	TEVIS-COTTONBURG	0108	342	0301
23	MADISON	B108	TEVIS-COTTONBURG	0108	<u>343</u>	
24	MADISON	B108	TEVIS-COTTONBURG	0108	344	

TEVIS-COTTONBURG

0108

0108

0108

345

346

347

MADISON

MADISON

MADISON

B108

B108

B108

05/16/2022

25

26

27

05/16/2022

96 RS BR 1359

1	MADISON	B108	TEVIS-COTTONBURG	0108 348	
2	MADISON	B108	TEVIS-COTTONBURG	0108 349	
3	MADISON	<u>B</u> 108	TEVIS-COTTONBURG	0108 350	
4	MADISON	B108	TEVIS-COTTONBURG	0108 351	
5	MADISON	B108	TEVIS-COTTONBURG	0108 352	
6	MADISON	B108	TEVIS-COTTONBURG	0108 353	0202
7	MADISON	B108	TEVIS-COTTONBURG	0108 354	0201
8	<u>MADISON</u>	B108	TEVIS-COTTONBURG	0108 359	0201
9	MADISON	B108	TEVIS-COTTONBURG	0108 360	
10	MADISON	B108	TEVIS-COTTONBURG	0108 361	
11	MADISON	B108	TEVIS-COTTONBURG	0108 362	
12	MADISON	B109	CRUTCHER		
13	MADISON	B109	CRUTCHER	0108 228	
14	MADISON	B109	CRUTCHER	0108 229	0201
15	MADISON	B109	CRUTCHER	0108 244	0201
16	MADISON	B109	CRUTCHER	0108 338	0301
17	MADISON	B109	CRUTCHER	0108 338	0303
18	MADISON	B109	CRUTCHER	0108 339	0302
19	MADISON	B116	DEACON HILLS #38		
20	MADISON	B116	DEACON HILLS #38	0108 229	0202
21	MADISON	B116	DEACON HILLS #38	0108 230	
22	MADISON	B116	DEACON HILLS #38	0108 231	
23	MADISON	B116	DEACON HILLS #38	0108 232	
24	MADISON	B116	DEACON HILLS #38	0108 233	
25	MADISON	B116	DEACON HILLS #38	0108 234	
26	MADISON	B116	DEACON HILLS #38	0108 235	
27	MADISON	B116	DEACON HILLS #38	0108 236	

05/16/2022

22-CI-00047

1	MADISON	B116	DEACON HILLS #38	0108 244	0202
2	MADISON	<u>B116</u>	DEACON HILLS #38	0108 299	
3	MADISON	B116	DEACON HILLS #38	0108 339	0303
4	MADISON	B116	DEACON HILLS #38	0109 218	
5	MADISON	B116	DEACON HILLS #38	0109 219	
6	MADISON	B116	DEACON HILLS #38	0109 220	
7	MADISON	B116	DEACON HILLS #38	0109 221	
8	MADISON	B116	DEACON HILLS #38	0109 222	
9	MADISON	B116	DEACON HILLS #38	0109 223	
10	MADISON	C109	WACO		
11	MADISON	C109	WACO	0110 208	0202
12	MADISON	C109	WACO	0110 335	
13	MADISON	C109	WACO	0110 401	
14	MADISON	C109	WACO	0110 402	
15	MADISON	C109	WACO	0110 403	
16	MADISON	C109	WACO	0110 404	
17	MADISON	C109	WACO	0110 405	
18	MADISON	C109	WACO	0110 406	
19	MADISON	C109	WACO	0110 407	
20	MADISON	C109	WACO	0110 408	
21	MADISON	C109	WACO	0110 409	
22	MADISON	C109	WACO	0110 410	
23	MADISON	C109	WACO	0110 411	
24	MADISON	C109	WACO	0110 412	
25	MADISON	C109	WACO	0110 413	
26	MADISON	C109	WACO	0110 414	
27	MADISON	C109	WACO	0110 416	0202
			·		

1	MADISON	C109	WACO	0110	417	0202
2	MADISON	C109	WACO	0110	418	
3	MADISON	C109	WACO	0110	423	0202
4	MADISON	C111	<u>MOBERLY</u>			
5	MADISON	CIII	MOBERLY	0110	208	0201
6	MADISON	СШ	MOBERLY	0110	209	
7	MADISON	CIII	MOBERLY	0110	<u> 295</u>	
8	MADISON	СП	MOBERLY	0110	<u> 296</u>	
9	MADISON	<u>C111</u>	MOBERLY	0110	297	
10	MADISON	CIII	MOBERLY	0110	419	0202
11	MADISON	C111	MOBERLY	0110	420	0202
12	MADISON	D104	BRASSFIELD-BEARWALLOW			
13	MADISON	D105	<u>KINGSTON</u>			
14	MADISON	D106	BOBTOWN-RED LICK			
15	MADISON	D107	<u>DUNCANNON</u>			
16	MADISON	D107	DUNCANNON	0108	237	
17	MADISON	D107	DUNCANNON	0108	238	
18	MADISON	D107	DUNCANNON	0108	239	
19	<u>MADISON</u>	D107	DUNCANNON	0108	240	
20	MADISON	D107	DUNCANNON	0108	241	
21	MADISON	D107	DUNCANNON	0108	242	
22	MADISON	D107	DUNCANNON	0108	253	0201
23	MADISON	D107	DUNCANNON	0108	<u> 255</u>	
24	MADISON	D107	DUNCANNON	0108	256	
25	MADISON	D107	DUNCANNON	0108	257	
26	MADISON	D107	DUNCANNON	0108	<u> 258</u>	
27	MADISON	D107	DUNCANNON	0108	259	

05/16/2022

1	MADISON	D107	DUNCANNON	0109 301D	
2	<u>MADISON</u>	D107	DUNCANNON	0109 302	
3	MADISON	D107	DUNCANNON	0109 303	
4	MADISON	D107	DUNCANNON	0109 304	
5	MADISON	D107	DUNCANNON	0109 305	
6	MADISON	D107	DUNCANNON	0109 306	
7	MADISON	D107	DUNCANNON	0109 307	
8	MADISON	D107	DUNCANNON	0109 308	
9	MADISON	D107	DUNCANNON	0109 309	
10	MADISON	D107	DUNCANNON	0109 310	
11	MADISON	D107	DUNCANNON	0109 311	
12	MADISON	D107	DUNCANNON	0109 312	
13	MADISON	D107	DUNCANNON	0109 313	
14	MADISON	D107	DUNCANNON	0109 314	
15	MADISON	D107	DUNCANNON	0109 315	
16	MADISON	D107	DUNCANNON	0109316	
17	MADISON	D107	DUNCANNON	0109 317	
18	MADISON	D107	DUNCANNON	0109 318	
19	MADISON	D107	DUNCANNON	0109 319	
20	MADISON	_D107	DUNCANNON	0109 403	0201
21	MADISON	D107	DUNCANNON	0109 404	
22	MADISON	D107	DUNCANNON	0109 407	
23	MADISON	D107	DUNCANNON	0109 408	
24	MADISON	D107	DUNCANNON	0109 409	
25	MADISON	D107	DUNCANNON	0109 410	
26	MADISON	D107	DUNCANNON	0109 411	
27	MADISON	-	DUNCANNON	0109 417	
<i>41</i>	SERVINO	- WAVI	D 219 -£ 292	t ^c	
			Dags 210 of 202		

1	MADISON	D107	DUNCANNON	0109 418
2	MADISON	D107	DUNCANNON	0109 419
3	MADISON	D107	DUNCANNON	0109 420
4	MADISON	D107	DUNCANNON	0109 421
5	MADISON	D107	DUNCANNON	0109 422
6	MADISON	D107	DUNCANNON	0109 423
7	MADISON	D107	DUNCANNON	0109 424
8	MADISON	D107	DUNCANNON	0109 425
9	MADISON	D107	DUNCANNON	0109 426
10	MADISON	D107	DUNCANNON	0109 427
11	MADISON	D107	DUNCANNON	0109 428
12	MADISON	D107	DUNCANNON	0109 429
13	MADISON	D107	DUNCANNON	0109 430
14	MADISON	D107	DUNCANNON	0109 431
15	MADISON	D107	DUNCANNON	0109 432
16	MADISON	D107	DUNCANNON	0109 442
17	MADISON	D107	DUNCANNON	0109 443
18	MADISON	D107	DUNCANNON	0112 106
19	MADISON	D107	DUNCANNON	0112 116
20	MADISON	X001	BLUE GRASS ARMY DI	EPOT
21	ROCKCASTLE	22		
22	SECTION	81. KRS	5.281 IS REPEALED A	ND REENACTED TO READ AS
23	FOLLOWS:			
24	The Eighty-first	Representa	ive District shall consist	of the following territory:
25				CENSUS
26	COUNTY	PREC SE	CT NAME	TRACT BLCK SECT
27	<u>MADISON</u>			

Amy Feldman, Franklin Circuit Clerk

-CI-00	047
	3388

1	MADISON	B101	WATER TOWER			
2	MADISON	B102 0201	NORTH RICHMOND			
3	MADISON	B102 0202	NORTH RICHMOND			
4	MADISON	B103	BRECK			
5	MADISON	B104	<u>ROSEDALE</u>			
6	MADISON	B105	_CHENAULT			
7	MADISON	B106	WHITE HALL-DANIEL BOONE			
8	MADISON	B108	TEVIS-COTTONBURG			
9	MADISON	B108	TEVIS-COTTONBURG	0108	175	0202
10	MADISON	B108	TEYIS-COTTONBURG	0108	176	
11	MADISON	B108	TEVIS-COTTONBURG	0108	177	
12	MADISON	B108	TEVIS-COTTONBURG	0108	<u> 193</u>	
13	MADISON	B108	TEVIS-COTTONBURG	0108	194	
14	MADISON	B108	TEVIS-COTTONBURG	0108	<u> 195</u>	
15	MADISON	B108	TEVIS-COTTONBURG	0108	225	
16	MADISON	B108	TEVIS-COTTONBURG	0108	226	
17	MADISON	B108	TEVIS-COTTONBURG	0108	227	
18	MADISON	B108	TEVIS-COTTONBURG	0108	319	0202
19	MADISON	B108	TEVIS-COTTONBURG	0108	320	
20	MADISON	B108	TEVIS-COTTONBURG	0108	321	0202
21	MADISON	B108	TEVIS-COTTONBURG	0108	322	
22	MADISON	B108	TEVIS-COTTONBURG	0108	323	
23	MADISON	B108	TEVIS-COTTONBURG	0108	324	
24	MADISON	B108	TEVIS-COTTONBURG	0108	327	
_	MADISON	B108	TEVIS-COTTONBURG	0108	328	
25			TEVIS-COTTONBURG	0108	329	
26	<u>MADISON</u>	B108	TO THE CONTROL OF THE	VA VV		

TEVIS-COTTONBURG

MADISON

27

B108

0108

330

1	MADISON	B108	TEVIS-COTTONBURG	0108 331	
2	MADISON	B108	TEVIS-COTTONBURG	0108 336	
3	MADISON	B109	CRUTCHER		
4	MADISON	B109	CRUTCHER	0102 129	
5	MADISON	B109	CRUTCHER	0102 130	0301
6	MADISON	B109	CRUTCHER	0102 134	
7	MADISON	B109	CRUTCHER	0102 199	
8	MADISON	B109	CRUTCHER	0106 401	0202
9	MADISON	B109	CRUTCHER	0106 402	
10	MªDISON	B109	CRUTCHER	0106 403	
11	MADISON	B109	CRUTCHER	0106 404	0402
12	MADUSON	B109	CRUTCHER	0107 111	
: •	M. S. St. W.	B109	CRUTCHER	0107 112	
1.4	MALLIN	B109	CRUTCHER	0107 113	
15	$M_{N,0} = N$	B109	CRUTCHER	0107 114	
.6	MADISON	B109	CRUTCHER	0107 115	
17	MADISON	B109	CRUTCHER	0107 116	
i8	MADISON	B109	CRUTCHER	0107 117B	
19	MADISON	B109	CRUTCHER	0107 220	
20	MADISON	B109	CRUTCHER	0107 221	
21	MADISON	B109	CRUTCHER	0107 222	
22	MADISON	B109	CRUTCHER	0107 223	
23	MADISON	B109	CRUTCHER	0107 224	
24	MADISON	B109	CRUTCHER	0107 225	
25	MADISON	B109	CRUTCHER	0107 226	
26	MADISON	B109	CRUTCHER	0107 227	
27	MADISON	B109	CRUTCHER	0107 228	

1	MADISON	B109	CRUTCHER	0107 229
2	MADISON	B109	CRUTCHER	0107 230
3	MADISON	B109	CRUTCHER	0107 231
4	MADISON	B109	CRUTCHER	0107 232
5	MADISON	B109	CRUTCHER	0107 233 0201
6	MADISON	B109	CRUTCHER	0107 234
7	MADISON	B109	CRUTCHER	0107 235
8	MADISON	B109	CRUTCHER	0107 236
9	MADISON	B109	CRUTCHER	0107 237
10	MADISON	B109	CRUTCHER	0107 238
11	MADISON	B109	CRUTCHER	0107 239
12	MADISON	B109	CRUTCHER	0107 299 0201
13	MADISON	B109	CRUTCHER	0108 170 0303
14	MADISON	B109	CRUTCHER	0108 178 0201
15	<u>MADISON</u>	B109	CRUTCHER	0108 184
16	MADISON	B109	CRUTCHER	0108 185
17	MADISON	B109	CRUTCHER	0108 186
18	MADISON	B109	CRUTCHER	0108 187
19	MADISON	B109	CRUTCHER	0108 188
20	MADISON	B109	CRUTCHER	0108 189
21	MADISON	B109	CRUTCHER	0108 190
22	MADISON	B109	CRUTCHER	0108 191
23	MADISON	B109	CRUTCHER	0108 192
24	MADISON	B109	CRUTCHER	0108 209
25	MADISON	B109	CRUTCHER	0108 210
26	MADISON	B109	CRUTCHER	0108 211
27	MADISON	B109	CRUTCHER	0108 212

1	MADISON	B109	CRUTCHER	0108	213
2	MADISON	B109	CRUTCHER	0108	214
3	MADISON	B109	CRUTCHER	0108	215
4	MADISON	B109	CRUTCHER	0108	216
5	MADISON	B109	CRUTCHER	0108	217
6	<u>MADISON</u>	B109	CRUTCHER	0108	218
7	MADISON	B109	CRUTCHER	0108	219
8	MADISON	B109	CRUTCHER	0108	220
9	<u>MADISON</u>	B109	CRUTCHER	0108	221
10	MADISON	B109	CRUTCHER	0108	222
11	MADISON	B109	CRUTCHER	0108	223
12	<u>MADISON</u>	B109	CRUTCHER	0108	224
13	MADISON	B109	CRUTCHER	0108	260
14	MADISON	B109	CRUTCHER	0108	261
15	MADISON	B109	CRUTCHER	0108	<i>337</i>
16	MADISON	B110	POOSEY		
17	MADISON	B111	NEWBY-IONES		
18	MADISON	B112	VALLEY VIEW		
19	MADISON	B113	WEST RICHMOND #34		
20	MADISON	B114	COLLEGE		
21	MADISON	B115	GREENWAY		
22	MADISON	B116	DEACON HILLS #38		
23	MADISON	B116	DEACON HILLS #38	0107	118
24	MADISON	B116	DEACON HILLS #38	0107	119
25	MADISON	B116	DEACON HILLS #38	0107	120B
26	MADISON	B116	DEACON HILLS #38	0107	
27	MADISON_	B116	DEACON HILLS #38	0107	122

0005
Č
000398
٠
RF2C53FF
=136R
Ħ
7
ά
₽-
169
7
18A67362-5797-4699-AR1
62-
73
ΔA
2

r
Š
Š
-
i.
9
- (
0
О
a
Č
č
4.
ċ
Š
c
2
5
Ц
ш
Ш
ш
ē
3
u
7
C
č
Ù
-
٥
ш
U
ч
C
÷
ш
Ц
7
-
₹
۵
ш
٥
-
С
2
000
01
ч
₹
7
r
ċ
С
7
г
10
4
c
2.
Ü
õ
C
ĸ
г
01
100
0
-
0
v
₹
-

		٠	
ì	2	ζ	
i	ì	í	
Ċ		j	
Ę)	
9			
•	١	,	
į	S)	
	١	Į	
		?	
		Ś	

1	MADISON	B116	DEACON HILLS #38	0107	<u>123</u>	
2	MADISON	B116	DEACON HILLS #38	0107	124	
3	MADISON	B116	DEACON HILLS #38	0107	125	
4	MADISON	B116	DEACON HILLS #38	0107	<u> 199</u>	
5	MADISON	<u>B</u> 116	DEACON HILLS #38	0107	233	0202
6	MADISON	B116	DEACON HILLS #38	0107	299	0202
7	<u>MADISON</u>	B116	DEACON HILLS #38	0109	206B	
8	MADISON	<u> </u>	DEACON HILLS #38	0109	213B	
9	MADISON	B116	DEACON HILLS #38	0109	214	
10	MADISON	B116	DEACON HILLS #38	0109	<u>215</u>	
11	MADISON	B116	DEACON HILLS #38	0109	217	
12	MADISON	C101	COURT HOUSE			
13	MADISON	C102	CITY HALL			
14	MADISON	C103	FRANCIS			
15	MADISON	C104	DILLIANHAM			
16	MADISON	C105	RED HOUSE	0.		
17	MADISON	C106	MCCREARY			
18	MADISON	C107	KAVANAUGH			
19	MADISON	C108	COLLEGE HILL			
20	MADISON	C109	WACO			
21	MADISON	C109	WACO	0110	201	0202
22	MADISON	C109	WACO	0110	324	0201
23	MADISON	C109	WACO	0110	325	0201
24	MADISON		WACO	0110	328	
25	MADISON	C109	WACO	0110	329	
26	MADISON	C109	WACO	0110	330	
27	MADISON		WACO	0110	331	
			D 004 5000			

1	<u>MADISON</u>	C109	WACO	0110 332	_
2	MADISON	C109	WACO	0110 333	
3	MADISON	C109	WACO	0110 334	
4	MADISON	C109	WACO	0110 399B	0202
5	MADISON	C110	EAST RICHMOND	2.6	
6	MADISON	СШ	MOBERLY		
7	MADISON	CIII	MOBERLY	0101 368	0301
8	MADISON	СП	MOBERLY	0101 370	
9	MADISON	<u> </u>	MOBERLY	0110 101	
10	MADISON	<u>C111</u>	MOBERLY	0110 116	
11	MADISON	C111	MOBERLY	0110 117	
12	MADISON	C111	MOBERLY	0110 118	
13	MADISON	<u>C111</u>	MOBERLY	0110 119	
14	MADISON	CIII	MOBERLY	0110 120	
15	<u>MADISON</u>	C111	MOBERLY	0110 136	
16	MADISON	C111	MOBERLY	0110 137	0202
17	MADISON	СПІ	MOBERLY	0110 139	0202
18	MADISON	СП	MOBERLY	0110 199B	
19	MADISON		MOBERLY	0110 201	0201
20	<u>MADISON</u>	CIII	MOBERLY	0110 202	
21	MADISON	ciii	MOBERLY	0110 203	
22	MADISON	CIII	MOBERLY	0110 204	
23	<u>MADISON</u>	C111	MOBERLY	0110 205	
24	<u>MADISON</u>	C111	MOBERLY	0110 206	
25	<u>MADISON</u>	C111	MOBERLY	48	
26	MADISON	C112	CENTRAL NO 37	- 	
27	<u>MADISON</u>	D101	<u>EASTERN</u>		
			- -		

05/16/2022

Amy Feldman, Franklin Circuit Clerk 05/16/2022 22-CI-00047

1	MADISON	D102	CAMPUS			
2	<u>MADISON</u>	D103	<u>TELFORD</u>			
3	MADISON	D107	<u>DUNCANNON</u>			
4	MADISON	D107	DUNCANNON	0109	112 <u>B</u>	
5	MADISON	D107	DUNCANNON	0109	112C	
6	MADISON	D107	DUNCANNON	0109	<u>115</u>	
7	MADISON	D107	DUNCANNON	0109	116	
8	MADISON	D107	DUNCANNON	0109	201	
9	MADISON	D107	DUNCANNON	0109	202B	
10	MADISON	D107	DUNCANNON	0109	202C	
11	MADISON	D107	DUNCANNON	0109	216	
12	MADISON	D107	DUNCANNON	0109	226B	
13	MADISON	D107	DUNCANNON	0109	227	
14	MADISON	D107	DUNCANNON	0109	301C	
15	MADISON	D107	DUNCANNON	0109	401	
16	MADISON	D107	DUNCANNON	0109	402	
17	<u>MADISON</u>	D108	SOUTH RICHMOND #6B			
18	SECTION 8	32. KRS 5.2	282 IS REPEALED AND RE	ENACT	ED TO READ A	AS
19	FOLLOWS:					
20	The Eighty-secon	d Representa	tive District shall consist of th	e follow	ing territory:	
21		132	5	==	-CENSUS	
22	COUNTY	PREC SECT	NAME	TRACT	BLCK SECT	
23	<u>MCCREARY</u>					
24	WHITLEY					
25	WHITLEY	_A101	IELLICO CREEK			
26	WHITLEY	_A102	MID SPRINGS			
27	<u>WHITLEY</u>	A103	ROCKHOLD			

BR 1359	
<u>01</u>	

48A67362-5797-4699-AB11-E136BF2C53FF: 000401 of 000530

EXH: 000329 of 000384

1	WHITLEY	A104	WOFFORD		
2	WHITLEY	A106	HIGHLAND PARK		
3	WHITLEY	A107	<u>COURTHOUSE</u>		
4	WHITLEY	A108	GOLDBUG		
5	WHITLEY	A109	COLLEGE HILL		
6	WHITLEY	AII0	<u>LIBERTY</u>		
7	WHITLEY	AIII	MEADOW CREEK		
8	WHITLEY	B101	MARTIN SPRINGS		
9	WHITLEY	B103	WOODBINE		
10	WHITLEY	B103	WOODBINE	9802 428	
11	WHITLEY	B103	WOODBINE	9803 317	0201
12	WHITLEY	B103	WOODBINE	9803 318	
13	WHITLEY	B103	WOODBINE	9803 319	
14	WHITLEY	B103	WOODBINE	9803 320	
15	WHITLEY	B103	WOODBINE	9803 321	
16	WHITLEY	B103	WOODBINE	9803 322	
17	<u>WHITLEY</u>	B103	WOODBINE	9803 323	
18	WHITLEY	B103	WOODBINE	9803 324	
19	WHITLEY	B103	WOODBINE	9803 325	0202
20	WHITLEY	B103	WOODBINE	9803 326	
21	WHITLEY	B103	WOODBINE	9803 327	
22	<u>WHITLEY</u>	B103	WOODBINE	9803 328	
23	WHITLEY	B103	WOODBINE	9803 329	0202
24	WHITLEY	B103	WOODBINE	9803 333	0201
25	WHITLEY	B103	WOODBINE	9803 334	0202
26	WHITLEY	B103	WOODBINE	9803 403	
27	WHITLEY	B103	WOODBINE	9803 404	

1	WHITLEY	B103	WOODBINE	9803 405
2	WHITLEY	B103	WOODBINE	9803 406 0202
3	<u>WHITLEY</u>	B103	WOODBINE	9803 407
4	WHITLEY	B103	WOODBINE	9803 408
5	WHITLEY	B103	WOODBINE	9803 412
6	WHITLEY	B103	WOODBINE	9803 413
7	WHITLEY	B103	WOODBINE	9803 414
8	WHITLEY	B103	WOODBINE	9803 415
9	WHITLEY	B103	WOODBINE	<u>9803</u> 416
10	WHITLEY	B103	WOODBINE	<u>9803</u> 417
11	WHITLEY	B103	WOODBINE	9803 418
12	<u>WHITLEY</u>	B103	WOODBINE	<u>9803 419</u>
13	<u>WHITLEY</u>	<u>B103</u>	WOODBINE	9803 420
14	WHITLEY	B103	WOODBINE	9803 421
15	WHITLEY	B103	WOODBINE	9803 422
16	<u>WHITLEY</u>	B103	WOODBINE	9803 423
17	WHITLEY	B103	WOODBINE	9803 424
18	WHITLEY	B103	WOODBINE	9803 425
19	WHITLEY	B103	WOODBINE	9803 426
20	WHITLEY	B103	WOODBINE	9803 427
21	WHITLEY	B103	WOODBINE	9803 428
22	WHITLEY	B103	WOODBINE	9803 429
23	WHITLEY	<u>B103</u>	WOODBINE	9803 430
24	WHITLEY	B103	WOODBINE	9803 431
25	WHITLEY	B103	WOODBINE	9803 432
26	WHITLEY	B103	WOODBINE	9803 433
27	WHITLEY_		WOODBINE	9803 434
21				

1	WHITLEY	B103	WOODBINE	9803 435
2	WHITLEY	B103	WOODBINE	9803 436
3	WHITLEY	B103	WOODBINE	9803 437
4	<u>WHITLEY</u>	B103	WOODBINE	9803 438
5	WHITLEY	B103	WOODBINE	9803 439
6	WHITLEY	B103	WOODBINE	9803 440
7	WHITLEY	B103	WOODBINE	9803 441
8	WHITLEY	B103	WOODBINE	9803 442
9	WHITLEY	B103	WOODBINE	9803 443
10	WHITLEY	B103	WOODBINE	9803 444
11	WHITLEY	B103	WOODBINE	9803 445
12	WHITLEY	B103	WOODBINE	9803 446
13	WHITLEY	B103	WOODBINE	9803 447
14	WHITLEY	B103	WOODBINE	9803 448
15	WHITLEY	B103	WOODBINE	9803 449
16	WHITLEY	B103	WOODBINE	9803 450
17	WHITLEY	B103	WOODBINE	9803 451
18	WHITLEY	B103	WOODBINE	9803 452
19	WHITLEY	B103	WOODBINE	9803 453
20	WHITLEY	B103	WOODBINE	<u>9803 454</u>
21	WHITLEY	B103	WOODBINE	9803 45 <u>5</u>
22	WHITLEY	B103	WOODBINE	9803 456
23	WHITLEY	B103	WOODBINE	
24	WHITLEY	B103	WOODBINE	9804 232 020
25	WHITLEY	B103	WOODBINE	9805 116 0207
26	WHITLEY	B103	WOODBINE	9805 117
27	WHITLEY	B107	BARTON	AND AND
~,	-1 444 4 444		- Williams	

1	WHITLEY	B107	BARTON	9803 101B
2	WHITLEY	B107	BARTON	9803 102B
3	WHITLEY	B107	BARTON	9803 103
4	WHITLEY	B107	BARTON	9803 104B
5	<u>WHITLEY</u>	B107	BARTON	9803 105
6	WHITLEY	B107	BARTON	9803 106
7	WHITLEY	B107	BARTON	9803 107
8	WHITLEY	B107	BARTON	9803 108
9	WHITLEY	B107	BARTON	9803 109
10	WHITLEY	B107	BARTON	9803 110
11	WHITLEY	B107	BARTON	9803 111
12	<u>WHITLEY</u>	B107	BARTON	9803 112
13	WHITLEY	B107	BARTON	9803 113B
14	WHITLEY	B107	BARTON	9803 114
15	WHITLEY	B107	BARTON	9803 115
16	WHITLEY	B107	BARTON	9803 116
17	WHITLEY	B107	BARTON	9803 117
18	WHITLEY	B107	BARTON	9803 118
19	WHITLEY	B107	BARTON	9803 119
20	WHITLEY	B107	BARTON	9803 120 0202
21	WHITLEY	B107	BARTON	9803 121
22	WHITLEY	B107	BARTON	9803 122
23	WHITLEY	B107	BARTON	9803 123
24	WHITLEY	_B107_	BARTON	9803 124
25	WHITLEY	B107	BARTON	9803 125
26	WHITLEY	B107		9803 126
27	WHITLEY		BARTON	9803 127
41	THE LAST			

05/16/2022

96 RS BR 1359

1	<u>WHITLEY</u>	B107	BARTON	9803 128	B
2	WHITLEY	B107	BARTON	9803 129	
3	WHITLEY	B107	BARTON	9803 130	
4	WHITLEY	B107	BARTON	9803 131	
5	WHITLEY	B107	BARTON	9803 199	0202
6	WHITLEY	B107	BARTON	9803 201	0201
7	WHITLEY	B107	BARTON	9803 202	0202
8	WHITLEY	B107	BARTON	9803 203	0202
9	WHITLEY	B107	BARTON	9803 299	
10	WHITLEY	B111	<u>SPRUCEBURG</u>		
11	WHITLEY	B111	SPRUCEBURG	9803 120	0201
12	WHITLEY	B111	SPRUCEBURG	9803 199	0201
13	WHITLEY	B111	SPRUCEBURG_	9803 201	0202
14	WHITLEY	B111	SPRUCEBURG	9803 202	0201
15	WHITLEY	B111	SPRUCEBURG	9803 203	0201
16	WHITLEY	B111	SPRUCEBURG	9803 204	
17	WHITLEY	B111	SPRUCEBURG	9803 205	
18	WHITLEY	B111_	SPRUCEBURG	9803 206	
19	WHITLEY	B111	SPRUCEBURG	9803 207	
20	WHITLEY	B111	SPRUCEBURG	9803 208	0202
21	WHITLEY	B111	SPRUCEBURG	9803 209	
22	WHITLEY	BIII	SPRUCEBURG	9803 210	
23	WHITLEY	B111	SPRUCEBURG	9803 211	
24	WHITLEY	<u> </u>	SPRUCEBURG	9803 299	
25	WHITLEY	B111	SPRUCEBURG	9803 299	
26			SPRUCEBURG	9803 3011	ı
27			SPRUCEBURG	-	•

05/16/2022

1	<u>WHITLEY</u>	B111	SPRUCEBURG	9803 303	
2	WHITLEY	B111	SPRUCEBURG	9803 304	
3	WHITLEY	B111	SPRUCEBURG	9803 305	
4	WHITLEY	B111	SPRUCEBURG	9803 306	
5	WHITLEY	B111	SPRUCEBURG	9803 307	
6	WHITLEY	BIII	SPRUCEBURG	9803 308	0202
7	WHITLEY	B111	SPRUCEBURG	9803 316	0202
8	WHITLEY	BIII	SPRUCEBURG	9803 317	0202
9	WHITLEY	BIII	SPRUCEBURG	9803 406	0201
10	WHITLEY	B111	SPRUCEBURG	9803 410B	
11	WHITLEY	B111	SPRUCEBURG	9803 411	
12	WHITLEY	C104	BOSTON		
13	WHITLEY	C105	<u> </u>		
14	WHITLEY	C106	SAXTON		
15	WHITLEY	C106	SAXTON	9807 314	
16	WHITLEY	C106	SAXTON	9807 31 <u>5</u>	
17	WHITLEY	C106	SAXTON	9807 316	
18	WHITLEY	C106	SAXTON	9807 317	
19	WHITLEY	C106	SAXTON	9807 318	
20	WHITLEY	C106	SAXTON	9807319	
21	WHITLEY	C106	SAXTON	9807 326	0202
22	WHITLEY	C106	SAXTON	9807 341	
23	WHITLEY	C106	SAXTON	<u>9807 346</u>	
24	WHITLEY	C106	SAXTON	9807 347	
25	WHITLEY	C106	SAXTON	<u>9807 348</u>	
26	WHITLEY	C107	PLEASANT VIEW		
27	WHITLEY	C109	DEPOT		
	 				

		1			
1	WHITLEY	C110	SAVOY		
2	WHITLEY	C110	SAYOY		21
3	WHITLEY		SAVOY	9805 517B 020	21
4	WHITLEY	CIIO	SAVOY	9805 535 020	22
5	WHITLEY	C110	SAVOY	9805 599A 020	2
6	WHITLEY	CIIO	SAVOY	9805 599B	
7	WHITLEY	C110	SAVOY	9806 301	
8	WHITLEY	C110	SAVOY	9806 302A	
9	WHITLEY	<u>C110</u>	SAVOY	9806 302B	
10	WHITLEY	C110	SAVOY	9806 303	
11	WHITLEY	<u>C110</u>	SAVOY	9806 304	
12	WHITLEY	C110	SAVOY	9806 305	
13	WHITLEY	C110	SAVOY	9806 306	
14	WHITLEY	C110	SAVOY	9806 307	
15	WHITLEY	C110	SAVOY	<u>9806 308</u>	
16	WHITLEY	C110	SAVOY	<u> 9806 309</u>	
17	WHITLEY	C110	SAVOY	9806 310	
18	WHITLEY	C110	SAVOY	9806 311	
19	WHITLEY	C110	SAVOY		
20	WHITLEY	C110	SAVOY	9806 324	
21	WHITLEY	<u>C110</u>	SAVOY	9806 325	
22	WHITLEY	C110	SAVOY	9806 326	
23	WHITLEY	C110	SAVOY	9806 327	
24	WHITLEY	C110	SAVOY	9806 328	
25	WHITLEY	C110	SAVOY	9806 329A	
26	WHITLEY	C110	SAVOY	9806 329R	
27	WHITLEY	C110	SAVOY	9806 330A	
				7777	

1	WHITLEY	C110	SAVOY	9806 330B	
2	<u>WHITLEY</u>	C110	SAVOY	9806 331A	
3	WHITLEY	C110	SAVOY	9806 331B	
4	WHITLEY	C110	SAVOY	9806 332	
5	WHITLEY	C110	SAVOY	9806 333	
6	WHITLEY	C110	SAVOY	9806 334	
7	WHITLEY	C110	SAVOY	9806 335	
8	WHITLEY	C110	SAVOY	9806 399A	
9	WHITLEY	C110	SAVOY	9806 399 B	
10	WHITLEY	C110	SAVOY	9806 412	
11	WHITLEY	C110	SAVOY	9806 <u>413</u>	
12	WHITLEY	C110	SAVOY	9806 512	0201
13	WHITLEY	C110	SAVOY	9806 513	
14	WHITLEY	C110	SAVOY	9806 514A	
15	WHITLEY	C110	SAVOY	9806 514B	
16	<u>WHITLEY</u>	C110	SAVOY	9806 515A	
17	WHITLEY	C110	SAVOY	9806 515B	
18	WHITLEY	C110	SAVOY	9806 523	0201
19	WHITLEY	C110	SAVOY	9806 524	0202
20	WHITLEY	C110	SAVOY	9806 525	
21	WHITLEY	<u> </u>	SAVOY	9806 526	0403
22	WHITLEY	C110	SAVOY	9806 527	
23	WHITLEY	C110	SAVOY	9806 528	
24	WHITLEY	C110	SAVOY	9806 529	
25	WHITLEY	C110	SAVOY	9806 530	
26	WHITLEY	C110	SAVOY	9807 301	0404
27	WHITLEY	CIII	EMLYN		

05/16/2022

1	WHITLEY	CIII	EMLYN	9806	526	0404
2	WHITLEY	СШ	EMLYN	9807	301	<u>0403</u>
3	WHITLEY	СП	EMLYN	9807	302	
4	WHITLEY	СШ	EMLYN	9807	303	
5	WHITLEY	<u> </u>	<u>EMLYN</u>	9807_	304	
6	WHITLEY	C111	EMLYN	9807	<u> 305</u>	
7	WHITLEY	<u> </u>	EMLYN	9807	<u> 306</u>	
8	WHITLEY	CIII	EMLYN	9807	308	
9	WHITLEY	C112	CITY SCHOOL			
10	SECTIO	N 83. KRS	5.283 IS REPEALED AT	ND REENACT	TED TO	READ A
11	FOLLOWS:					
12	The Eighty-th	<u>ird Represent</u>	utive District shall consist	of the followin	g territo	Pry:
13				=	CENSU	<u>S</u>
14	COUNTY	PREC SE	CT_NAME	TRAC	BLCK	SECT
15	<u>PULASKI</u>					
16	<u>PULASKI</u>	A102	SOMERSET-5B			
17	PULASKI	A103	SALINE			
18	PULASKI	A105	NANCY			
19	PULASKI	B101	GRIDER			
20	PULASKI	B102	<u>CLIFTY</u>			
21	PULASKI	B102	CLIFTY	9902	212B	0303
22	PULASKI	B102	CLIFTY	9902	305	0202
23	PULASKI	B102	СЦГТҮ	9902	309	040]
24	PULASKI	B102	CLIFTY	9902	310	0301
25	PULASKI	B102	CLIFTY	9902	311	0202
26	PULASKI	B102	CLIFTY	9902	312	
27	PULASKI	B102	CLIFTY	9902	324	0201

22-CI-00047

ı	PULASKI	B102	CUFTY	9902 325	0201
2	PULASKI	B102	CLIFTY	9902 467	0202
3	PULASKI	B102	CLIFTY	9902 469	
4	<u>PULASĶI</u>	B102	CLIFTY	9904 101	
5	<u>PULASKI</u>	B102	CLIFTY	9904102	
6	PULASKI	B102	CLIFTY	9904 103	
7	PULASKI	B102	CLIFTY	9904 107	0201
8	<u>PULASKI</u>	B102	CLIFTY	9904 111	
9	PULASKI	B102	CLIFTY	9904 112	
10	PULASKI	<u>B104</u>	SCIENCE HILL#22		
11	PULASKI	B104	SCIENCE HILL#22	9902 125A	
12	<u>PULASKI</u>	B104	SCIENCE HILL#22	9902 140A	
13	PULASKI	B104	SCIENCE HILL#22	9902 141	
14	PULASKI	<u>B104</u>	SCIENCE HILL #22	9902 142A	
15	PULASKI	<u>B104</u>	SCIENCE HILL #22	9902 142B	
16	PULASKI	B104	SCIENCE HILL#22	9902 143A	
17	PULASKI	B104	SCIENCE HILL #22	9902 143B	
18	PULASKI	B104	SCIENCE HILL #22	9902 203	
19	PULASKI	B104	SCIENCE HILL #22	9902 204	
20	PULASKI	B104	SCIENCE HILL #22	9902 205A	
21	PULASKI	B104	SCIENCE HILL #22	9902 205B	0202
	PULASKI	B104	SCIENCE HILL #22	9902 206	
22		B104	SCIENCE HILL #22	9902 207	
23	PULASKI	B104	SCIENCE HILL #22	9902 208	
24	PULASKI	B104	SCIENCE HILL #22	9902 209	
25	PULASKI		SCIENCE HILL #22	9902 210	
26	PULASKI	B104	SCIENCE HILL #22	9902 211	
27	<u>PULASKI</u>	<u>B104</u>	SCIENCE MILETIA		

1	<u>PULASKI</u>	B104	SCIENCE HILL #22	9902 212A	
2	<u>PULASKI</u>	B104	SCIENCE HILL #22	9902 212B	0301
3	<u>PULASKI</u>	B104	SCIENCE HILL #22	9902 213	
4	<u>PULASKI</u>	B104	SCIENCE HILL #22	9902 214	
_{//} .5	<u>PULASKI</u>	B104	SCIENCE HILL #22	9902 215	
6	PULASKI	B104	SCIENCE HILL #22	9902 216	
7	<u>PULASKI</u>	B104	SCIENCE HILL #22	9902 217	
8	PULASKI	B104	SCIENCE HILL #22	9902 218	
9	<u>PULASKI</u>	B104	SCIENCE HILL #22	9902 219	
10	PULASKI	B104	SCIENCE HILL #22	9902 220	
11	PULASKI	B104	SCIENCE HILL #22	9902 221	
12	PULASKI	B104	SCIENCE HILL #22	9902 222 <u>A</u>	
13	PULASKI	B105	SCIENCE HILL #23		
14	<u>PULASKI</u>	B105	SCIENCE HILL #23	9901 351	0201
15	PULASKI	B105	SCIENCE HILL #23	9901 366	<u>0303</u>
16	PULASKI	B105	SCIENCE HILL#23	9902 119	0202
17	PULASKI	B105	SCIENCE HILL #23	9902 144	
18	PULASKI	B105	SCIENCE HILL #23	9902 145	
19	<u>PULASKI</u>	B105	SCIENCE HILL #23	9902 146	
20	PULASKI	B105	SCIENCE HILL #23	9902 147	
21	PULASKI	B105	SCIENCE HILL #23	9902148	
22	PULASKI	B105	SCIENCE HILL #23	9902 149	
23	PULASKI	B105	SCIENCE HILL #23	9902 150	
24	PULASKI	B105	SCIENCE HILL #23	9902 151	
25	PULASKI	B105	SCIENCE HILL #23	9902 201	
26	PULASKI	B105	SCIENCE HILL #23	9902 202	
27	PULASKI	B105	SCIENCE HILL #23	9902 224	
			Dog 227 - 5290 -		

1	PULASKI	B105	SCIENCE HILL #23	9902	225	0202
2	<u>PULASKI</u>	B105	SCIENCE HILL #23	9902	226	0202
3	PULASKI	B105	SCIENCE HILL #23	9902	227	
4	<u>PULASKI</u>	B107	BUNCOMBE			
5	<u>PULASKI</u>	B107	BUNCOMBE	9901	366	0302
6	<u>PULASKI</u>	B107	BUNCOMBE	9902	119	0201
7	PULASKI	B112	VAUGHT			
8	PULASKI	C101	<u>ESTESBURG</u>			
9	PULASKI	C101	ESTESBURG	9901	130	0201
10	PULASKI	C101	ESTESBURG	9901	133	0201
11	<u>PULASKI</u>	C101	ESTESBURG	9901	153	0202
12	PULASKI	C102	GOODHOPE			
13	PULASKI	C103	HAZEL DALE			
14	PULASKI	C104	<u>MAYFIELD</u>			
15	PULASKI		CANEY FORK			
16	PULASKI	C106	PRICE			
17	PULASKI	C107	MARK			
18	PULASKI	C108	CATRON			
19	PULASKI	C109	DALLAS			
20	PULASKI	C110	<u> </u>			
21	PULASKI	D101	PARKER#9			
22	<u>PULASKI</u>	D102	SOMERSET #6			
23	PULASKI	D103	SOMERSET #7			
24	PULASKI	D104	RUSH BRANCH			
25	PULASKI	D105	FERGUSON			
26	PULASKI	D106	MT VICTORY			
27	PULASKI	D107	DYKES			
	11					

553FF: 000413 of 000530
I-E136BF2C5
7-46 99-AB 1
48A67362-5797

EXH: 000341 of 000384

1	PULASKI	D108	COLO		
2	PULASKI	E104	BOURBON WEST		
3	<u>PULASKI</u>	E104	BOURBON WEST	9905 229A	0202
4	PULASKI	E104	BOURBON WEST	9905 229B	
5	<u>PULASKI</u>	E104	BOURBON WEST	9905 229D	
6	PULASKI	E104	BOURBON WEST	9905 229E	
7	PULASKI	E104	BOURBON WEST	9905 229F	
8	PULASKI	E104	BOURBON WEST	9905 301B	0202
9	PULASKI	E104	BOURBON WEST	9905 308	0202
10	PULASKI	E104	BOURBON WEST	9905 311A	
11	PULASKI	E104	BOURBON WEST	9905 311B	
12	PULASKI	E104	BOURBON WEST	9905 311C	0202
13	<u>PULASKI</u>	E104	BOURBON WEST	9905 312A	
14	PULASKI	E104	BOURBON WEST	9905 312B	
15	<u>PULASKI</u>	E104	BOURBON WEST	9905 3 <u>13</u>	
16	<u>PULASKI</u>	E104	BOURBON WEST	9905 399	0202
17	<u>PULASKI</u>	E104	BOURBON WEST	9905 401A	
18	PULASKI	E104	BOURBON WEST	9905 401B	
19	<u>PULASKI</u>	E104	BOURBON WEST	9905 402	
20	PULASKI	E104	BOURBON WEST	9905 403	0202
21	PULASKI	E104	BOURBON WEST	9905 404	
22	<u>PULASKI</u>	E104	BOURBON WEST	9905 40 <u>5</u>	
23	PULASKI	E104	BOURBON WEST	9905 406	
24	PULASKI	E104	BOURBON WEST	9905 407	
25	PULASKI	E104	BOURBON WEST	9905 408	0201
26	PULASKI	E104	BOURBON WEST	9905 409	
27	PULASKI	E104	BOURBON WEST	9905 410	

BR135900.100-1359

1	PULASKI	E104	BOURBON WEST	9905 411	0201
2	<u>PULASKI</u>	E104	BOURBON WEST	9905 412	_0201
3	PULASKI	E104	BOURBON WEST	9905413	
4	<u>PULASKI</u>	E104	BOURBON WEST	9905 414	
5	<u>PULASKI</u>	E104	BOURBON WEST	9905 415	
6	PULASKI	E104	BOURBON WEST	9905 416	
7	PULASKI	E104	BOURBON WEST	9905 423	0202
8	PULASKI	E105	BURNSIDE		
9	<u>PULASKI</u>	E109	BOURBON EAST		
10	PULASKI	E110	BURNSIDE COUNTY		
11	PULASKI	F101	SOMERSET 1		
12	PULASKI	F102	SOMERSET 2		
13	PULASKI	F103	SOMERSET 3A		
14	PULASKI	F104	SOMERSET 3B		
15	PULASKI	F105	SOMERSET 4A		
16	PULASKI	F106	SOMERSET 4B		
17	PULASKI	F107	SOMERSET 5A		
18	SECTION	84. KRS	5.284 IS REPEALED AN	D REENACTED TO	READ AS
19	FOLLOWS:				
20	The Eighty-four	th Represen	tative District shall consist	of the following terri	tory:
21		9		CENSU	<u>'S</u>
22	COUNTY	PREC SE	ECT_NAME	TRACT BLCK	<u>SECT</u>
23	ESTILL				
24	<u>JACKSON</u>				
25	<u>LAUREL</u>				
26	LAUREL	C105	MAPLESVILLE	W 64	
27	LAUREL	C105	MAPLESVILLE	9701 162	

05/16/2022

1	LAUREL	C105	MAPLESVILLE	9701 163	
2	LAUREL	C105	MAPLESVILLE	9701 164	
3	LAUREL	<u>C105</u>	MAPLESVILLE	9701 165	0202
4	LAUREL	C105	MAPLESVILLE	9701 167	
5	LAUREL	C105	MAPLESVILLE	<u>9701 168</u>	
6	LAUREL	C105	MAPLESVILLE	9701 239	0201
7	<u>LAUREL</u>	C105	MAPLESVILLE	9701 240	0202
8	LAUREL	C105	MAPLESVILLE	9701 241	0201
9	LAUREL	C105	MAPLESVILLE	9701 242	
10	LAUREL	C105	MAPLESVILLE	970 <u>1 245</u>	
11	LAUREL	C105	MAPLESVILLE	9701 246	
12	<u>LAUREL</u>	C105	MAPLESVILLE	9701 247	
13	LAUREL	C105	MAPLESVILLE	9701 248	0201
14	LAUREL	C105	MAPLESVILLE	9701 277	
15	LAUREL	C105	MAPLESVILLE	9701 278	
16	LAUREL	C106	JOHNSON		
17	LAUREL	C106	JOHNSON	9701 221	0202
18	LAUREL	C106	JOHNSON	9701 226	
19	LAUREL	C106	JOHNSON	9701 227	0202
20	LAUREL	C106	JOHNSON .	9701 228	020 <u>1</u>
21	LAUREL	C106	JOHNSON	9701 229	
22	LAUREL	C106	JOHNSO <u>N</u>	9701 243	
23	LAUREL	C106	JOHNSON	9701 244	
24	LAUREL	C106	IOHNSON	9701 248	0202
25	LAUREL	C106		9701 249	
26	LAUREL	C106	IOHNSON	970I 252	
27	LAUREL	C106	IOHNSON	9701 253	

1	LAUREL	C106	<u>IOHNSON</u>	9701	<u> 254</u>
2	LAUREL	C106	JOHNSON	9701	<u> 255</u>
3	LAUREL	C106	<u> </u>	9701	256
4	LAUREL	C106	JOHNSON	9701	<u> 257</u>
5	LAUREL	C106	JOHNSON	9701	<u> 258</u>
6	LAUREL	C106	<u> </u>	9701	<u> 261</u>
7	LAUREL	C107	RACCOON		
8	LAUREL	C108	<u>MCWHORTER</u>		
9	LAUREL	D102	EAST BERNSTADT #2		
10	LAUREL	D102	EAST BERNSTADT #2	9702	219
11	LAUREL	D102	EAST BERNSTADT #2	9702	327
12	LAUREL	D102	EAST BERNSTADT #2	9702	<u>328</u>
13	LAUREL	D102	EAST BERNSTADT #2	9702	<u>330</u>
14	LAUREL	D102	EAST BERNSTADT #2	9702	332
15	LAUREL	D102	EAST BERNSTADT #2	9702	<i>333</i>
16	LAUREL	D102	EAST BERNSTADT #2	9702	<u>334</u>
17	<u>LAUREL</u>	D103	VIVA		
18	LAUREL	D103	VIVA	9701	<u>156</u>
19	LAUREL	D103	VIVA	9701	<u>157</u>
20	LAUREL	D103	VIVA	9701	<u> 158</u>
21	LAUREL	D103	VIVA	9701	159
22	LAUREL	D103	VIVA	9702	209
23	LAUREL	D103	VIVA	9702	210
24	LAUREL	D103	VIVA	9702	211
25	LAUREL	D103	VIVA	9702	212
26	LAUREL	D103	VIVA	9702	213
27	LAUREL		VIVA	9702	215

05/16/2022

96 RS BR 1359 1 LAUREL D103 VIVA 9702 216 2 LAUREL D103 VIVA 9702 217 3 D103 LAUREL **VIVA** 9702 218 4 LAUREL D103 **VIVA** 9702 220 5 LAUREL D103 VIVA 9702 221 6 LAUREL VIVA D103 9702 222 7 LAUREL VIVA D103 9702 223 8 VIVA LAUREL D103 9702 224 9 LAUREL D103 VIVA 9702 225 10 LAUREL D103 VIVA 9702 226 11 LAUREL D103 VIVA 9702 227 12 LAUREL **VIVA** D103 9702 228 LAUREL VIVA 13 D103 9702 229 14 LAUREL D104 OAKLEY 15 LAUREL D105 CROSS ROADS **PITTSBURG** 16 LAUREL E101 17 LAUREL E101 **PITTSBURG** 9701 160 LAUREL E101 18 **PITTSBURG** 9701 <u> 161</u> 19 LAUREL E101 <u>PITTSBURG</u> *9701* 165 0201 20 LEE SECTION 85. KRS 5.285 IS REPEALED AND REENACTED TO READ AS 21 22 **FOLLOWS:** The Eighty-fifth Representative District shall consist of the following territory: 23 24 ---CENSUS---25 COUNTY PREC SECT NAME TRACT BLCK SECT

LAUREL 26

22-CI-00047 BR135900.100-1359

27 Alol LONDON #1 **LAUREL**

1	LAUREL	A102	LONDON #2				
2	LAUREL	A103	LONDON #3				
3	LAUREL	A104	LONDON #4				
4	LAUREL	A106	LONDON #6	••			
5	LAUREL	A107	LONDON #7				
6	LAUREL	B101	<u>FARISTON</u>				
7	LAUREL	B102	LILY				
8	LAUREL	B103	CAMP GROUND				
9	LAUREL	B104	MCHARGUE				
10	LAUREL	B105	STANSBERRY				
11	LAUREL	B106	SUBLIMITY				
12	LAUREL	C101	BLACKWATER				
13	LAUREL	C102	BUSH				
14	LAUREL	C103	LAKE				
15	LAUREL	C104	ROUGH CREEK				
16	LAUREL	C105	MAPLESVILLE				
17	LAUREL		MAPLESVILLE		9701	166	0202
18	LAUREL	C105	MAPLESVILLE		9701	276	0201
19	LAUREL	C105	MAPLESVILLE		9701	279	0201
20	LAUREL	C105	MAPLESVILLE		9701	280	0201
21	LAUREL	C105	MAPLESVILLE		9701	281	0201
22	LAUREL	C105	MAPLESVILLE		9705	126	0202
23	LAUREL	C105	MAPLESVILLE		9705	127	0202
24	LAUREL	C105	MAPLESVILLE		9705	128	
25	LAUREL	C106					
26	LAUREL	C106	<u> </u>		9701	250	
27	LAUREL	C106	JOHNSON		9701	<u> 251</u>	
21							

1	LAUREL	C106	JOHNSON	9701	262	
2	LAUREL	C106	JOHNSON	9701	267	
3	LAUREL	C106	JOHNSON	9701	268	
4	LAUREL	C106	JOHNSON	9701	272	
5	LAUREL	C106	JOHNSON	9701	<u> 274</u>	
6	LAUREL	C106	JOHNSON	9701	275	
7	LAUREL	C106	JOHNSON	9701	276	0202
8	LAUREL	C106	JOHNSON	9701	279	0202
9	LAUREL	C106	JOHNSON	9701	280	0202
10	LAUREL	C106_	JOHNSON	9701	281	0202
11	LAUREL	C106	JOHNSON	9701	283	0202
12	LAUREL	C106	JOHNSON	9701	285	
13	LAUREL	C106	<u> IOHNSON</u>	9701	286	
14	LAUREL	C106	JOHNSON	9701	<u> 287</u>	
15	LAUREL	C106	JOHNSON	9701	288	
16	LAUREL	C106	JOHNSON	9701	289	
17	LAUREL	C106	JOHNSON	9701	290	
18	LAUREL	C106	JOHNSON	9701	291	
19	LAUREL	C106	JOHNSON	9708	<u> 101</u>	
20	LAUREL	C106	JOHNSON	9708	102	
21	LAUREL	C106	IOHNSON	9708	<u> 103</u>	
22	LAUREL	C106	JOHNSON	9708	106	0303
23	LAUREL	C106	IOHNSON	9708		
24	LAUREL	C106	IOHNSON	9708	108	
25	LAUREL	C106	<u> IOHNSON</u>	9708	109	
26	LAUREL	C106	<u>IOHNSON</u>	9708	_110B	0202
27	LAUREL	D101	EAST BERNSTADT #1			

1	LAUREL	D102	EAST BERNSTADT #2		
2	LAUREL	D102	EAST BERNSTADT #2	9702 331	
3	LAUREL	D102	EAST BERNSTADT #2	9702 335	
4	LAUREL	D102	EAST BERNSTADT #2	9702 336	
5	LAUREL	D102	EAST BERNSTADT #2	9702501	
6	LAUREL	D102	EAST BERNSTADT #2	9702 502	
7	LAUREL	D102	EAST BERNSTADT #2	9702 511	
8	LAUREL	D102	EAST BERNSTADT #2	9702 512	
9	LAUREL	D102	EAST BERNSTADT #2	9702 513	
10	LAUREL	D102	EAST BERNSTADT #2	9702 514	
11	LAUREL	D102	EAST BERNSTADT #2	9702 515	
12	LAUREL	D102	EAST BERNSTADT #2	9702 516	
13	LAUREL	D102	EAST BERNSTADT #2	9702 517	
14	LAUREL	D102	EAST BERNSTADT #2	9702 520	
15	LAUREL	D102	EAST BERNSTADT #2	<u>9702 528</u>	
16	LAUREL	D102	EAST BERNSTADT #2	9702 529	
17	LAUREL	D102	EAST BERNSTADT #2	9702 548	
18	LAUREL	D102	EAST BERNSTADT #2	9702 549	
19	LAUREL	D103	VIVA		
20	LAUREL	D103	VIVA	9702 518	
21	LAUREL	D103	VIVA	9702 519	0202
22	LAUREL	E101	<u> PITTSBURG</u>		
23	LAUREL	E101	PITTSBURG	9702 519	0201
24	LAUREL	E101	PITTSBURG	9702 521	
25	LAUREL	E101	PITTSBURG	9702 522	
26	LAUREL	E101	PITTSBURG	9702 523	
27	LAUREL	E101	PITTSBURG	9702 524	

1	LAUREL	E101	PITTSBURG	9702	<u>525</u>
2	LAUREL	E101	PITTSBURG	9702	526
3	LAUREL	E101	<u> PITTSBURG</u>	9702	527
4	LAUREL	E101	PITTSBURG	9702	<i>530</i>
5	LAUREL	E101	PITTSBURG	9702	<u>534</u>
6	LAUREL	E101	PITTSBURG	9702	<i>535</i>
7	LAUREL	E101	<u>PITTSBURG</u>	9702	<u>536</u>
8	LAUREL	E101	PITTSBURG	9702	<i>537</i>
9	LAUREL	E101	PITTSBURG	9702	538
10	LAUREL	E101	PITTSBURG	9702	<u>539</u>
11	LAUREL	E101	PITTSBURG	9702	540
12	LAUREL	E101	PITTSBURG	9702	541
13	LAUREL	E101	PITTSBURG	9702	542
14	LAUREL	E101	PITTSBURG	9702	543
15	LAUREL	E101	PITTSBURG	9702	544
16	LAUREL	E101	PITTSBURG	9702	<u>545</u>
17	LAUREL	E101	PITTSBURG	9702	546
18	LAUREL	E101	PITTSBURG	9702	<u>547</u>
19	LAUREL	E101	PITTSBURG	9704	101
20	LAUREL	E101	PITTSBURG	9704	103
21	LAUREL	E101	PITTSBURG	9705	<u> 101</u>
22	LAUREL	E101	PITTSBURG	9705	102
23	LAUREL	E101	PITTSBURG	9705	103
24	LAUREL	E101	PITTSBURG	9705	105
25	LAUREL	E101	PITTSBURG	9705	106
26	LAUREL	E101	PITTSBURG	9705	107
27	LAUREL	E101	PITTSBURG	9705	108

Amy Feldman, Franklin Circuit Clerk

1	LAUREL	E101	PITTSBURG	<u>9705 109</u>
2	LAUREL	E101	PITTSBURG	9705 110
3	LAUREL	E101	PITTSBURG	9705 111
4	LAUREL	E101	PITTSBURG	9705 112 0201
5	LAUREL	E101	PITTSBURG	9705 113 0202
6	LAUREL	E101	PITTSBURG	9705 117
7	LAUREL	E101	PITTSBURG	9705 118
8	LAUREL	E101	PITTSBURG	9705 <u>119</u>
9	LAUREL	E101	PITTSBURG	9705 120
10	LAUREL	<u>E101</u>	PITTSBURG	<u>9705 152</u>
11	LAUREL	E101	PITTSBURG	9705 153
12	LAUREL	E102	LIBERTY	
13	LAUREL	E103	COLONY	
14	LAUREL	E104	ROCK HOUSE	
15	LAUREL	E105	_HART	
16	LAUREL	E106	LONDON 5	
17	LAUREL	F101	CAMPBELL	
18	LAUREL	F102	COLD HILL	
19	LAUREL	F103	INDEPENDENCE	
20	LAUREL	F104	LEVEL GREEN	
21	LAUREL	F105	NEWCOMB	2
22	LAUREL	F106	FELTS	
23	LAUREL	F106	FELTS	9710 309
24	LAUREL	F106	FELTS	9710 310
25	LAUREL	F106		9710 311
26	LAUREL	F106	FELTS	9710 312
27	LAUREL	F106	FELTS	9710 313
		-		

1	LAUREL	F106	FELTS	9710 314	
2	LAUREL	F106	FELTS	9710 315	
3	LAUREL	F106	FELTS	9710 316	
4	LAUREL	F106	FELTS	9710 317	
5	LAUREL	F106	FELTS	9710 318	
6	LAUREL	F106	FELTS	9710 320	
7	LAUREL	F106	FELTS	9710 321	
8	LAUREL	F106	FELTS	9710 399	<u>0301</u>
9	LAUREL	F106	FELTS	9710 406	
10	LAUREL	F106	FELTS	9710 407	
11	LAUREL	F106	FELTS	9710 408	
12	LAUREL	F106	FELTS	9710 40 <u>9</u>	
13	LAUREL	F106	FELTS	9710 410	
14	LAUREL	F106	FELTS	9710 411	
15	LAUREL	F106	FELTS	9710 412	
16	LAUREL	F106	FELTS	9710 413	
17	LAUREL	F106	FELTS	<u>9710 414</u>	
18	LAUREL	F106	FELTS	<u>9710 415</u>	
19	LAUREL	F106	FELTS	9710 416	
20	LAUREL	F106	FELTS	9710 417	
21	LAUREL	F106	FELTS	9710 418	
22	LAUREL	F106	FELTS	9710 419	
23	LAUREL	F106	FELTS	9710 420	
24	LAUREL	F106	FELTS	9710 421	
25	LAUREL	F106	FELTS	9710 425	
26	LAUREL	F106	FELTS	9710 426	
27	LAUREL	F106	FELTS	9710 427	

1	LAUREL	F106	FELTS	9710 429
2	LAUREL	F106	FELTS	9710 506
3	LAUREL	F106	FELTS	9710 507
4	LAUREL	F106	FELTS	9710 508
5	LAUREL	F106	FELTS	9710 509
6	LAUREL	F106	FELTS	9710 510
7	LAUREL	F106	FELTS	9710 511
8	LAUREL	F106	FELTS	9710 512
9	LAUREL	F106	FELTS	9710 513
10	LAUREL	F106	FELTS	9710 514
11	LAUREL	F106	FELTS	9710 515
12	LAUREL	F106	FELTS	9710 516
13	LAUREL	F106	FELTS	9710 517
14	LAUREL	F106	FELTS	9710 518
15	LAUREL	<u>F106</u>	FELTS	9710 519
16	LAUREL	F106	FELTS	9710520
17	LAUREL	F106	FELTS	9710 521 0201
18	LAUREL	F106	FELTS	9710 528 <u>0201</u>
19	LAUREL	F106	FELTS	9710 529
20	LAUREL	F106	FELTS	9710530
21	LAUREL	F106	FELTS	9710 531
22	LAUREL	F106	FELTS	9710 533
23	LAUREL	F106	FELTS	9710 534
24	LAUREL	F106	FELTS	9710 535
25	LAUREL	F106	FELTS	9710 536
26	LAUREL	F106	FELTS	9710 537
27	SECTIO	N 86. KRS	5.286 IS REPI	EALED AND REENACTED TO READ AS

1	FOLLOWS:					
2	The Eighty-sixt	h Representativ	e District shall consist of the	following	territoi	<u>rv:</u>
3					CENSUS	
4	COUNTY	PREC SECT	NAME	TRACT	BLCK	SECT
5	KNOX					
6	LAUREL					
7	LAUREL	F106	FELTS			
8	LAUREL	F106	FELTS	9710	606	
9	LAUREL	F107	SOUTH LAUREL			
10	<u>WHITLEY</u>					
11	WHITLEY	B102	CORBIN #7			
12	WHITLEY	B103	WOODBINE			
13	WHITLEY	B103	WOODBINE	9802	425	0202
14	WHITLEY	B103	WOODBINE	9802	426	0202
15	WHITLEY	B103	WOODBINE	9802	427C	<i>0301</i>
16	WHITLEY	B103	WOODBINE	9802	427C	0303
17	WHITLEY	B103	WOODBINE	9802	427E	<u>0503</u>
18	<u>WHITLEY</u>	B103	WOODBINE	9803	<u>401</u>	
19	WHITLEY	B103	WOODBINE	9803	402	
20	WHITLEY	B104	SOUTH CORBIN			
21	<u>WHITLEY</u>	B105	CORBIN SO. SCHOOL WARD			
22	WHITLEY	B106	<u>MASTERTOWN</u>	-		
23	WHITLEY	B107	BARTON			
24	WHITLEY	B107	BARTON	9803	101A	
25	WHITLEY	B107	BARTON	9803	102A	
26	WHITLEY	B107	BARTON	9803	104A	
27	WHITLEY	B107	BARTON	9803	_113A	

WHITLEY

27

1	WHITLEY	B107	BARTON	9803	128A	
2	WHITLEY	B108	<u>CORBIN #40</u>			
3	WHITLEY	B109	CORBIN#41			5
4	WHITLEY	BIIO	CORBIN #45			3 8
5	WHITLEY	BIII	<u>SPRUCEBURG</u>			
6	WHITLEY	B111	SPRUCEBURG	9802	427E	0501
7	WHITLEY	<u>B]11</u>	SPRUCEBURG	9802	433	0201
8	WHITLEY	B111	SPRUCEBURG	9803	301A	
9	WHITLEY	B111	SPRUCEBURG	9803	409	
10	WHITLEY	_B111	SPRUCEBURG	9803	410A	
11	SECTION	87. KRS 5.2	287 IS REPEALED AND RE	ENACT	ED TO I	READ AS
12	FOLLOWS:					
13	The Eighty-seven	th Represent	ative District shall consist of th	re follow	ing terri	tory:
14					CENSUS	
15	COUNTY	PREC SECT	NAME	TRACT	BLCK	SECT
16	<u>BELL</u>					
17	WHITLEY					
18	WHITLEY	A105	<u>LEVEL GREEN</u>			
19	WHITLEY	C101	POPLAR CREEK			
20	WHITLEY	C102	SOUTH AMERICA			
21	WHITLEY	C103	PINE MOUNTAIN			
22	WHITLEY	C106	_SAXTON	•		
23	WHITLEY	C106	SAXTON	<i>9807</i>	220	<u>0201</u>
24	WHITLEY	C106	SAXTON	9807	225	_0201
25	WHITLEY	C106	SAXTON	9807_	226	, - ·
26						
	WHITLEY	C106	SAXTON	9807	227	
27	WHITLEY WHITLEY		SAXTON SAXTON	9807 9807	<u>227</u> _228	

1	WHITLEY	C106	SAXTON	9807 229	0201
2	WHITLEY	C106	SAXTON	9807 230	0201
3	WHITLEY	C106_	SAXTON	9807 231	
4	WHITLEY	C106	SAXTON	9807 232	
5	WHITLEY	C106	SAXTON	9807 233	
6	WHITLEY	C106	SAXTON	9807 234	
7	WHITLEY	C106	SAXTON	9807 235	
8	WHITLEY	C106	SAXTON	9807 236	
9	WHITLEY	C106	SAXTON	9807 237	
10	WHITLEY	C106	SAXTON	9807 238	
11	WHITLEY	C106	SAXTON	9807 239	
12	WHITLEY	C106	SAXTON	9807 240	
13	WHITLEY	C106	SAXTON	9807 241	
14	WHITLEY	C106	SAXTON	9807 242	
15	WHITLEY	C106	SAXTON	9807 401	
16	WHITLEY	C106	SAXTON	9807 402	
17	WHITLEY	C106	SAXTON	9807 <u>403</u>	
18	WHITLEY	C106	SAXTON	9807 404	
19	WHITLEY	C106	SAXTON	9807 <u>405</u>	
20	WHITLEY	C106	SAXTON	9807 406	
21	WHITLEY	C106	SAXTON	9807 407	
22	<u>WHITLEY</u>	C106	SAXTON	9807 408	
23	WHITLEY	C106	SAXTON	9807 409	
24	WHITLEY	C106	SAXTON	9807 410	
25	WHITLEY	C106	SAXTON	9807 411	
26	WHITLEY	C106	SAXTON	9807 412	0202
27	WHITLEY	C106	SAXTON	9807 41 <u>3</u>	

1	WHITLEY	C106	SAXTON	9808 258	0201
2	WHITLEY	C108	VERNE		
3	WHITLEY	C110	SAVOY		
4	WHITLEY	C110	SAVOY	9807 101	
5	<u>WHITLEY</u>	C110	SAVOY	9807 102	
6	WHITLEY	C110	SAVOY	9807 103	
7	WHITLEY	C110	SAVOY	9807 104	
8	WHITLEY	<u>C110</u>	SAVOY	9807 105	
9	WHITLEY	CIIO	SAVOY	9807 106	
10	WHITLEY	C110	SAVOY	9807 <u>107</u>	0.1
11	WHITLEY	C110	SAVOY	9807 108	0201
12	WHITLEY	C110	SAVOY	9807 123	0301
13	WHITLEY	C110	SAVOY	9807 125	
14	WHITLEY	C110	SAVOY	9807 126	
15	WHITLEY	C110	SAVOY	9807 127	
16	WHITLEY	C110	SAVOY	9807 128	
17	WHITLEY	C110	SAVOY	9807 129	
18	WHITLEY	СШ	<u>EMLYN</u>		
19	WHITLEY	<u> </u>	EMLYN	9807 108	0202
20	WHITLEY	CIII	EMLYN	9807 109	
21	WHITLEY	CIII	<u>EMLYN</u>	9807 110	
22	WHITLEY	CIII	EMLYN	9807 111	
23	WHITLEY	<u> </u>	EMLYN	9807112	
24	WHITLEY	СП	EMLYN	9807 113	
25	WHITLEY	CIII	EMLYN	9807 114	
26	WHITLEY		EMLYN	9807 115	
27	WHITLEY	C111	EMLYN	9807 116	

05/16/2022

1	WHITLEY	CHI	EMLYN		117		
2	WHITLEY	<u> </u>	EMLYN	9807	118		
3	WHITLEY	<u> </u>	EMLYN	9807	119		
4	WHITLEY	C111	EMLYN	9807	120		
5	WHITLEY	<u> </u>	EMLYN	9807	121		
6	WHITLEY	<u> </u>	EMLYN	9807	122		
7	WHITLEY	CIII	EMLYN	9807	123	0302	
8	WHITLEY	СШ	EMLYN	9807	<u> 204</u>		
9	WHITLEY	сш	EMLYN	9808	220	0402	
10	WHITLEY	C111	EMLYN	9808	223	0202	
11	WHITLEY	CIII	EMLYN	9808	228	0302	
12	WHITLEY	C111	EMLYN	9808	230	0201	
13	WHITLEY	СШ	EMLYN	9808	<u> 231</u>		
14	WHITLEY	C113	<u>NEVISDALE</u>				
15	SECTION	N 88. KRS	5.288 IS REPEALE	ED AND REENACT	ED TO	READ	AS
16	FOLLOWS:						
17	The Eighty-eig	hth Represen	tative District shall	consist of the follow	ing terri	tory:	
18					-CENSU	<u>S</u>	
19	COUNTY	PREC SE	CT_NAME	TRACT	BLCK	SECT	
20	<u>HARLAN</u>						
21	SECTION	89. KRS	5.289 IS REPEALE	ED AND REENACT	ED TO	READ	AS
22	FOLLOWS:			•			
23	The Eighty-nin	th Representa	ative District shall c	onsist of the followin	g territa	ory:	
24				•	-CENSU	S	
25	COUNTY	PREC SEC	CT NAME			SECT	
26	OWSLEY						
27	PERRY						
·							

SECTION 90.	KRS 5.290 IS REPEALED AND REENACTED TO READ A	S
-------------	---	---

2	FOLLOWS:					
3	The Ninetieth Rep	resentative D	istrict shall consist of the fol	lowing te	rritory:	
4			ş	. =	CENSUS	
5	COUNTY	PREC SECT	NAME	TRACT	BLCK	SECT
6	BREATHITT					
7	<u>FLOYD</u>					
8	FLOYD	C105	GEARHEART			
9	FLOYD	C105	GEARHEART	9809	316	0201
10	FLOYD	C105	GEARHEART	9809	<u>317</u>	
11	FLOYD	C105	GEARHEART	9809	<u>320</u>	
12	FLOYD	C105	GEARHEART	9809	321	0301
13	FLOYD	C105	GEARHEART	9809	321	0303
14	FLOYD	C105	GEARHEART	9809	322	
15	FLOYD	C105	GEARHEART	9809	323	0202
16	FLOYD	C105	GEARHEART	9809	324	0202
17	FLOYD	C105	GEARHEART	9809	<u>325</u>	
18	FLOYD	C106	CLEAR CREEK			
19	FLOYD	C106	CLEAR CREEK	9809	321	0302
20	FLOYD	C106	CLEAR CREEK	9809	323	0201
21	FLOYD	C106	CLEAR CREEK	9809	324	0201
22	FLOYD	C106	CLEAR CREEK	9809	332	0201
23	FLOYD	C106	CLEAR CREEK	9809	333	0201
24	FLOYD	C106	CLEAR CREEK	9809	<u>334</u>	
25	FLOYD	C106	CLEAR CREEK	9809	<u>335</u>	
26	FLOYD	C106	CLEAR CREEK	9809	<u>336</u>	

Page 356 of 382

CLEAR CREEK

FLOYD

C106

9809

337

27

1	FLOYD	<u> </u>	CLEAR CREEK	9809 338	
2	FLOYD	C106	CLEAR CREEK	9809 339	
3	FLOYD	C106	CLEAR CREEK	9809 340	
4	FLOYD	C106	CLEAR CREEK	9809 341	0302
5	FLOYD	C106	CLEAR CREEK	9809 342	
6	FLOYD	C106	CLEAR CREEK	9809 343	0202
7	FLOYD	C106	CLEAR CREEK	9809 344	0202
8	FLOYD	C106	CLEAR CREEK	9809 346	0202
9	FLOYD	C106	CLEAR CREEK	9809 347	0202
10	FLOYD	C106	CLEAR CREEK	9809 352	
11	FLOYD	C106	CLEAR CREEK	9809 353	
12	FLOYD	C106	CLEAR CREEK	9809 354	
13	FLOYD	C106	CLEAR CREEK	9809 355	
14	FLOYD	C106	CLEAR CREEK	9809 356	
15	FLOYD	C106	CLEAR CREEK	9810 203	0201
16	FLOYD	C106	CLEAR CREEK	9810 204	0201
17	FLOYD	C106	CLEAR CREEK	9810 205	0301
18	FLOYD	C106	CLEAR CREEK	9810 206	
19	FLOYD	C106	CLEAR CREEK	9810 207	
20	FLOYD	C106	CLEAR CREEK	9810 208	
21	FLOYD	C106	CLEAR CREEK	9810 209	
22	FLOYD	C106	CLEAR CREEK	9810 210	
23	FLOYD	C106	CLEAR CREEK	9810 211	
24	FLOYD	C106	CLEAR CREEK	9810 212	0202
25	FLOYD	C106	CLEAR CREEK	9810 213	
26	FLOYD	C106	CLEAR CREEK	9810 214	
27	FLOYD	C106	CLEAR CREEK	9810 215	
٥,			- VALUE VALUE AND		

1	<u>FLOYD</u>	C106	CLEAR CREEK	9810	219	0202
2	FLOYD	C106	CLEAR CREEK	9810	220	
3	FLOYD	C106	CLEAR CREEK	9810	226	0201
4	FLOYD_	C107	JACKS CREEK			
5	FLOYD	C108	LEE HALL			
6	FLOYD	C109	<u>MELVIN</u>			
7	FLOYD	C110	WEEKSBURY			
8	FLOYD	C112	FRASURES CREEK			
9	FLOYD	C112	FRASURES CREEK	9809	316	0202
10	FLOYD	C112	FRASURES CREEK	9809	332	0202
11	FLOYD	C112	FRASURES CREEK	9809	333	0202
12	KNOTT					
13	SECTIO	N 91. KRS 5.2	291 IS REPEALED AND	REENACT	ED TO	READ A
	SECTIO FOLLOWS:	N 91. KRS 5.2	291 IS REPEALED AND	REENACT	ED TO	READ A
14	FOLLOWS:		291 IS REPEALED AND 2 District shall consist of			
14 15	FOLLOWS:			the following		ry:
14 15 16	FOLLOWS:		e District shall consist of	the following 	<u>territo</u> -CENSU	ry:
14 15 16 17	FOLLOWS: The Ninety-five	st Representative	e District shall consist of	the following 	<u>territo</u> -CENSU	
14 15 16 17	FOLLOWS: The Ninety-fin	st Representative	e District shall consist of	the following 	<u>territo</u> -CENSU	
14 15 16 17 18	FOLLOWS: The Ninety-fine COUNTY LETCHER	st Representative	e District shall consist of	the following 	<u>territo</u> -CENSU	
14 15 16 17 18 19 20	FOLLOWS: The Ninety-fix COUNTY LETCHER PIKE	rst Representative PREC SECT	Pistrict shall consist of NAME	the following 	territor CENSU BLCK	
14 15 16 17 18 19 20	FOLLOWS: The Ninety-fit COUNTY LETCHER PIKE PIKE	rst Representative PREC SECT	OLD SHELBY	the following	territor -CENSU BLCK	
16 17 18 19 20 21	FOLLOWS: The Ninety-fine COUNTY LETCHER PIKE PIKE PIKE	PREC SECT	OLD SHELBY	the following TRACT	cterritor CENSU BLCK	
14 15 16 17 18 19 20 21 22 23	FOLLOWS: The Ninety-fit COUNTY LETCHER PIKE PIKE PIKE PIKE	PREC SECT B103 B103 B103	OLD SHELBY OLD SHELBY	the following TRACT	c territor CENSU BLCK	
14 15 16 17 18 19 20 21 22 23 24	FOLLOWS: The Ninety-fin COUNTY LETCHER PIKE PIKE PIKE PIKE PIKE PIKE	PREC SECT B103 B103 B103 B103	OLD SHELBY OLD SHELBY OLD SHELBY OLD SHELBY	9906 9907		
14 15 16 17 18 19 20 21 22 23 24 25	FOLLOWS: The Ninety-fit COUNTY LETCHER PIKE PIKE PIKE PIKE PIKE PIKE	PREC SECT B103 B103 B103 B103 B103 B103	Postrict shall consist of NAME OLD SHELBY OLD SHELBY OLD SHELBY OLD SHELBY OLD SHELBY	9906 9907 9907		
14 15 16 17 18 19 20 21 22 23 24	FOLLOWS: The Ninety-fin COUNTY LETCHER PIKE PIKE PIKE PIKE PIKE PIKE	PREC SECT B103 B103 B103 B103 B103	OLD SHELBY OLD SHELBY OLD SHELBY OLD SHELBY OLD SHELBY OLD SHELBY	9906 9907 9907	217 	

1	PIKE	B103	OLD SHELBY	9907 116
2	PIKE	B103	OLD SHELBY	9907 117
3	PIKE	B103	OLD SHELBY	9907 118
4	PIKE	B103	OLD SHELBY	9907 119
5	PIKE	B103	OLD SHELBY	9907 120
6	PIKE	B103	OLD SHELBY	9907 121
7	PIKE	B103	OLD SHELBY	9907 122
8	PIKE	B103	OLD SHELBY	9907 123
9	PIKE	B103	OLD SHELBY	9907 124
10	PIKE	B103	OLD SHELBY	9907 125
11	PIKE	B103	OLD SHELBY	9907 126
12	PIKE	B103	OLD SHELBY	9907 127
13	PIKE	B103	OLD SHELBY	9907 128
14	PIKE	B103	OLD SHELBY	9907 129
15	PIKE	B103	OLD SHELBY	9907 130
16	PIKE	B103	OLD SHELBY	9907201
17	PIKE	B103	OLD SHELBY	9907 202
18	PIKE	B103	OLD SHELBY	9908 104 0302
19	PIKE	B103	OLD SHELBY	9908 105 0201
20	PIKE	B103	OLD SHELBY	9908 106
21	PIKE	B103	OLD SHELBY	9908 107
22	PIKE	B103	OLD SHELBY	9908 108
23	PIKE	B103	OLD SHELBY	9908 109
24	PIKE	B103	OLD SHELBY	9908 111 0201
25	PIKE	B103	OLD SHELBY	9908 123 0201
23	LIRE	DIUJ	VLU SRELBI	

LONG FORK

DORTON

PIKE

PIKE

B104

B105

26

27

1	PIKE	<u>B106</u>	<u>ELWOOD</u>				
2	PIKE	C103	ELKHORN CITY HALL				
3	<u>PIKE</u>	C103	ELKHORN CITY HALL	9909	101	0202	*
4	PIKE	C103	ELKHORN CITY HALL	9909	118	0202	
5	PIKE	C103	ELKHORN CITY HALL	9909	119	0201	
6	PIKE	C105	<u>ASHCAMP</u>				
7	PIKE	D105	ROCKHOUSE				
8	<u>PIKE</u>	D105	ROCKHOUSE	9910	127	0202	
9	<u>PIKE</u>	D105	ROCKHOUSE	9910	324	0303	
10	PIKE	D108	HENRY CLAY				
11	PIKE	D109	HELLIER	3			
12	SECTION	N 92. KRS	5.292 IS REPEALED AND	REENACT	ED TO	READ A	AS
13	FOLLOWS:						
						24	
14	The Ninety-sec	<u>ond Represei</u>	ntative District shall consist of	the follow	ing terr	uory:	
14 15	The Ninety-sec	<u>ond Represer</u>	ntative District shall consist of		ung terr CENSU		
	The Ninety-sec	-	ntative District shall consist of	=	CENSU		
15		-		=	CENSU	<u> S</u>	
15 16	COUNTY	-		=	CENSU	<u> S</u>	
15 16 17	COUNTY CLAY	PREC SE		= <i>TRAC</i>	CENSU T <u>BLCK</u>	SECT	AS
15 16 17 18	COUNTY CLAY LESLIE	PREC SE	CT NAME	= <i>TRAC</i>	CENSU T <u>BLCK</u>	SECT	AS
15 16 17 18 19	CLAY LESLIE SECTION FOLLOWS:	PREC SE	CT NAME	TRAC	CENSU T BLCK	SECT READ	AS
15 16 17 18 19 20	CLAY LESLIE SECTION FOLLOWS:	PREC SE	5.293 IS REPEALED AND	TRACI REENACI	CENSU T BLCK	SECT READ	AS
15 16 17 18 19 20 21 22	COUNTY CLAY LESLIE SECTION FOLLOWS: The Ninety-this	PREC SE N 93. KRS	5.293 IS REPEALED AND	TRACI	-CENSU	SECT READ	AS
15 16 17 18 19 20 21 22 23	COUNTY CLAY LESLIE SECTION FOLLOWS: The Ninety-this	PREC SE N 93. KRS	5.293 IS REPEALED AND	TRACI	-CENSU	SECT READ OFY:	AS
15 16 17 18 19 20 21 22 23 24	COUNTY CLAY LESLIE SECTION FOLLOWS: The Ninety-this COUNTY PIKE	PREC SE N 93. KRS rd Represente	5.293 IS REPEALED AND ative District shall consist of the second	TRACI	-CENSU	SECT READ OFY:	AS
15 16 17 18 19 20 21 22 23 24 25	COUNTY CLAY LESLIE SECTION FOLLOWS: The Ninety-thi COUNTY PIKE PIKE	PREC SE N 93. KRS rd Represente PREC SE	5.293 IS REPEALED AND ative District shall consist of the SECT NAME BESSIE RIDDLE ARNOLD	TRACI	-CENSU	SECT READ OFY:	AS
15 16 17 18 19 20 21 22 23 24 25 26	COUNTY CLAY LESLIE SECTION FOLLOWS: The Ninety-this COUNTY PIKE PIKE PIKE	PREC SE N 93. KRS TA Representa PREC SE A101 A102	5.293 IS REPEALED AND ative District shall consist of the second	TRACT	CENSU T BLCK	SECT READ OTY: SECT	AS
15 16 17 18 19 20 21 22 23 24 25	COUNTY CLAY LESLIE SECTION FOLLOWS: The Ninety-thi COUNTY PIKE PIKE	PREC SE N 93. KRS rd Represente PREC SE	5.293 IS REPEALED AND ative District shall consist of the SECT NAME BESSIE RIDDLE ARNOLD	TRACI	-CENSU TED TO	SECT READ OFY:	AS

1359

				No.		
						96 RS BR 1
I	PIKE	A102	META	9912	<u> 309</u>	0202
2	PIKE	A103	RATLIFFS CREEK			
3	PIKE	A104	LOWER PIKE			
4	PIKE	A105	CITY WATER PLANT			
5	PIKE	A107	KINZER BLG. ISLAND CREEK	K		
6	PIKE	A108	MULLINS SCHOOL			
7	<u>PIKE</u>		<u>HURRICANE</u>			
8	PIKE	B101	CANEY			
9	PIKE	B102	YEAGER			
10	PIKE	B103	OLD SHELBY			
11	PIKE	B103	OLD SHELBY	9906	108	0201
12	PIKE	B103	OLD SHELBY	9906	216	0401
13	PIKE	B103	OLD SHELBY	9907	101	0201
14	PIKE	B103	OLD SHELBY	9907	102	
15	PIKE	B103	OLD SHELBY	9907	103	
16	PIKE	B103	OLD SHELBY	9907	<u> 104</u>	
17	PIKE	B103	OLD SHELBY	9907	105	
18	PIKE	B103	OLD SHELBY	9907	106	
19	PIKE	B103	OLD SHELBY	9907	107	
20	PIKE	B103	OLD SHELBY	9907	108	
21	PIKE	B103	OLD SHELBY	9907	109	
22	PIKE	B107	_BY PASS			
23	PIKE	B108	<u>YORK</u>			

PIKE **MOUTHCARD** 25 C102 PIKE

C101

26 C103

PIKE 27 C103 ELKHORN CITY HALL 9909

102

24

Filed

Amy Feldman, Franklin Circuit Clerk

1	PIKE	C103	ELKHORN CITY HALL	9909	120	
2	PIKE	C103	ELKHORN CITY HALL	9919	224B	
3	PIKE	C103	ELKHORN CITY HALL	9919	225A	
4	PIKE	C103	ELKHORN CITY HALL	9919	225C	0201
5	PIKE	C103	ELKHORN CITY HALL	9919	226	
6	PIKE	C103	ELKHORN CITY HALL	9919	227	
7	PIKE	C103	ELKHORN CITY HALL	9919	235	
8	PIKE	C103	ELKHORN CITY HALL	9919	236A	
9	PIKE	C103	ELKHORN CITY HALL	9919	236B	
10	PIKE	C103	ELKHORN CITY HALL	9919	237	
11	PIKE	C103	ELKHORN CITY HALL	9919	238A	
12	PIKE	C103	ELKHORN CITY HALL	9919	238B	
13	PIKE	C103	ELKHORN CITY HALL	9919	401	
14	PIKE	<u>C103</u>	ELKHORN CITY HALL	9919	402	
15	PIKE	C103	ELKHORN CITY HALL	9919	<u>403</u>	
16	PIKE	C103	ELKHORN CITY HALL	9919	404	
17	PIKE	C103	ELKHORN CITY HALL	9919	405	
18	PIKE	C103	ELKHORN CITY HALL	9919	406	
19	PIKE	C103	ELKHORN CITY HALL	9919	407	
20	PIKE	C103	ELKHORN CITY HALL	9919	<u>408</u>	
21	PIKE	C103	ELKHORN CITY HALL	9919	<u>409</u>	
22	PIKE	C103	ELKHORN CITY HALL	9919	410	
23	PIKE	C103	ELKHORN CITY HALL	9919	411	
24	PIKE	C103	ELKHORN CITY HALL	9919	412	
25	PIKE	C103	ELKHORN CITY HALL	9919	413	
26	PIKE	C103	ELKHORN CITY HALL	9919	414	
27	PIKE	C103	ELKHORN CITY HALL	9919	415	

1	PIKE	C103	ELKHORN CITY HALL	9919	416
2	PIKE	C103	ELKHORN CITY HALL	9919	417
3	PIKE	C103	ELKHORN CITY HALL	9919	418
4	<u>PIKE</u>	<u>C103</u>	ELKHORN CITY HALL	9919	419
5	PIKE	C103	ELKHORN CITY HALL	9919	420
6	PIKE	C103	ELKHORN CITY HALL	9919	421
7	PIKE	C103	ELKHORN CITY HALL	9919	516
8	PIKE	C103	ELKHORN CITY HALL	9919	<u>517</u>
9	PIKE	C103	ELKHORN CITY HALL	9919	_520
10	PIKE	C103	ELKHORN CITY HALL	9919	522A
11	PIKE	C103	ELKHORN CITY HALL	9919	522 <u>B</u>
12	PIKE	C103	ELKHORN CITY HALL	9919	<u>523</u>
13	PIKE	C103	ELKHORN CITY HALL	9919	<u>524</u>
14	PIKE	C103	ELKHORN CITY HALL	9919	<u>525</u>
15	PIKE	C103	ELKHORN CITY HALL	9919	<u>526</u>
16	PIKE	C103	ELKHORN CITY HALL	9919	527
17	PIKE	C103	ELKHORN CITY HALL	9919	<u>528</u>
18	PIKE	C103	ELKHORN CITY HALL	9919	529
19	PIKE	C103	ELKHORN CITY HALL	9919	530
20	PIKE	C103	ELKHORN CITY HALL	9919	<i>531</i>
21	PIKE	C103	ELKHORN CITY HALL	9919	532
22	PIKE	C103	ELKHORN CITY HALL	9919	533
23	PIKE	C104	BELCHER	(2.1)	
24	PIKE	C106	_RASNICK		
25	PIKE	C107	LICK CREEK		
26	PIKE	C108	GRAPEVINE		
27	PIKE	C109	FEDS CREEK		

1	PIKE	C109	FEDS CREEK	9917 319	
2	PIKE	C109	FEDS CREEK	9918 111	0201
3	PIKE	C109	FEDS CREEK	9918 112	
4	PIKE	C109	FEDS CREEK	9918 113	
5	<u>PIKE</u>	C109	FEDS CREEK	9918 114	
6	PIKE	C109	FEDS CREEK	9918 115	
7	PIKE	C109	FEDS CREEK	9918 116	
8	PIKE	C109	FEDS CREEK	9918 201	
9	PIKE	C109	FEDS CREEK	9918 208	0202
10	PIKE	C109	FEDS CREEK	9918 209	
11	PIKE	C109	FEDS CREEK	9918 215	
12	PIKE	C109	FEDS CREEK	9918 216	
13	PIKE		FEDS CREEK	9918 217	
14	PIKE	C109	FEDS CREEK	9918 218	
15	PIKE	C109	FEDS CREEK	9918 301	
16	PIKE	C109	FEDS CREEK	9918 302	0302
17	PIKE	C109	FEDS CREEK	9918 303	
18	PIKE	C109	FEDS CREEK	9918 401	
19	PIKE	C109	FEDS CREEK	9918 402	
20	PIKE	C109	FEDS CREEK	9918 404	
21	PIKE	C109	FEDS CREEK	9918 405	
22	PIKE	C109	FEDS CREEK	9918 406	
23	PIKE	C109	FEDS CREEK	9918 407	
24	PIKE	C109	FEDS CREEK	9918 408	
25	PIKE	<u>C109</u>	FEDS CREEK	9918 409	
26	<u>PIKE</u>	C109	FEDS CREEK	9918 410	
27	PIKE		FEDS CREEK	9918 411	

1	PIKE	C109	FEDS CREEK	9918 412	
2	PIKE	C109	FEDS CREEK	9918 413	
3	PIKE	C109	FEDS CREEK	9918 414	<u> 0201</u>
4	PIKE	C109	FEDS CREEK	9918 415	
5	PIKE	C109	FEDS CREEK	9918 416	
6	PIKE	C109	FEDS CREEK	9918 417	
7	PIKE	C109	FEDS CREEK	9918 418	0202
8	PIKE	C109	FEDS CREEK	9918 419	0202
9	PIKE	C109	FEDS CREEK	9918 420	
10	PIKE	C109	FEDS CREEK	9918 501	0202
11	PIKE	C109	FEDS CREEK	9918 502	
12	PIKE	C109	FEDS CREEK	9918 503	
13	PIKE	C109	FEDS CREEK	9918 504	0202
14	PIKE	C109	FEDS CREEK	9918 506	
15	PIKE	C109	FEDS CREEK	9918 507	
16	PIKE	C109	FEDS CREEK	9918 508	
17	PIKE	C110	LOONEY		
18	PIKE	D101	MILLARD		
19	PIKE	D102	GREASY CREEK		
20	PIKE	D103	UPPER CHLOE		
21	PIKE	D104	MARROWBONE		
22	PIKE	D105	ROCKHOUSE		
23	PIKE	D105	ROCKHOUSE	9910 102	0202
24	PIKE	D105	ROCKHOUSE	9910 103	<u>0201</u>
25	PIKE	D105	ROCKHOUSE	9910 105	
26	PIKE	D105	ROCKHOUSE	9910 106	
27	PIKE	D105	ROCKHOUSE	9910 107	

1	PIKE	D105	ROCKHOUSE	9910 108	
2	PIKE	D105	ROCKHOUSE	9910 109	
3	PIKE	D105	ROCKHOUSE	9910 110	
4	PIKE	D105	ROCKHOUSE	9910 111	
5	PIKE	D105	ROCKHOUSE	9910 112	
6	PIKE	D105	ROCKHOUSE	9910 113	
7	PIKE	D105	ROCKHOUSE	9910 114	0201
8	PIKE	D105	ROCKHOUSE	9910 117	
9	PIKE	D105	ROCKHOUSE	9910 118	
10	PIKE	D105	ROCKHOUSE	9910 119	
11	PIKE	D105	ROCKHOUSE	9910 120	
12	PIKE	D105	ROCKHOUSE	9910 121	
13	PIKE	D105	ROCKHOUSE	9910 122	
14	PIKE	D105	ROCKHOUSE	9910 123	
15	PIKE	D105	ROCKHOUSE	9910 124	
16	PIKE	D105	ROCKHOUSE	9910 125	
17	PIKE	D105	ROCKHOUSE	9910 126	
18	PIKE	D105	ROCKHOUSE	9910 308	0201
19	PIKE	D105	ROCKHOUSE	9910 317	
20	PIKE	D105	ROCKHOUSE	9910 318	
21	PIKE	D105	ROCKHOUSE	9910 319	
22	PIKE	D105	ROCKHOUSE	9910 320	
23			ROCKHOUSE		
24			ROCKHOUSE		
25			ROCKHOUSE		
26			ROCKHOUSE		
27			ROCKHOUSE		

Filed

1	PIKE	D105	ROCKHOUSE	9910	<u>327</u>		
2	PIKE	D105	ROCKHOUSE	9910	<u> 328</u>		
3	PIKE	D105	ROCKHOUSE	9910	329		1
4	PIKE	D105	ROCKHOUSE	9910	330		6
5	PIKE	D105	ROCKHOUSE	9910	<u>331</u>		
6	PIKE	D105	ROCKHOUSE	9910	332		
7	PIKE	_D105	ROCKHOUSE	9910	333		
8	PIKE	D105	ROCKHOUSE	9910	334		
9	PIKE	D105	ROCKHOUSE	9910	335		
10	PIKE	D105	ROCKHOUSE	9910	336		
11	PIKE	D105	ROCKHOUSE	9910	<u>337</u>		
12	PIKE	D105	ROCKHOUSE	9910	338		
13	PIKE	D105	ROCKHOUSE	9910	<u> 339</u>		
14	PIKE	D105	ROCKHOUSE	9910	340		
15	PIKE	D106	NEW SHELBY				
16	PIKE	D107	GARDEN VILLAGE				
17	PIKE	D110	RACCOON				
18	PIKE	D111	BURNING FORK				
19	PIKE	E103	<u>DESKINS</u>				
20	PIKE	E103	DESKINS	9918		0202	
21	PIKE	E105	MAJESTIC				
22	PIKE	E106	WOLFORD	-			
23	SECTIO	N 94. KRS	5.294 IS REPEALED AND	REENACI	ED TO	READ	AS
24	FOLLOWS:						
25	The Ninety-for	urth Represen	tative District shall consist (of the follow	ing terri	tory:	_
26				=	CENSU	<u>'S</u>	
27	COUNTY	PREC SE	CT NAME	TRACI	BLCK	SECT	

Amy Feldman, Franklin Circuit Clerk

1	<u>MARTIN</u>				
2	PIKE				
3	PIKE	A102	<u>META</u>		
4	PIKE	A102	META	9901 112	0403
5	PIKE	A102	META	9901 125	0201
6	PIKE	A102	META	9901 126	
7	PIKE	A102	META	9901 134	
8	PIKE	A102	META	9901 135	
9	PIKE	A102	META	9901 136	
10	PIKE	A102	META	9901 137	
11	PIKE	A102	META	9901 244	0302
12	PIKE	A102	META	9901 348	0202
13	PIKE	A102	META	9901 349	0303
14	PIKE	A102	META	9901 353	
15	PIKE	A102	<u> </u>	9901 354	
16	PIKE	A102	мета	9901 355	
17	PIKE	A102	<u>МЕТА</u>	9901 356	
18	PIKE	A102	мета	9901 357	
19	PIKE	A102	META.	9901 358	
20	PIKE	A102	META	9901 359	
21	PIKE	_A102_	META	9901 360	
22	PIKE	A102	META	9901 361	
23	PIKE	A102	META	9901 362	
24	PIKE	A102	META	9901 363	
25	PIKE	A102	META	9901 364	
26	PIKE	A102	META	9901 365	0202
		A102	META	9901 _367	
27	PIKE				

1	PIKE	A102	META	9901 368
2	PIKE	A102	META	9901 369
3	PIKE	A102	META	9901 370
4	PIKE	A102	META	9901 371
5	PIKE	A102	META	9901 372
6	PIKE	A102	META	9912 112 0201
7	PIKE	A102	META	9912 125
8	PIKE	A102	META	9912 126
9	PIKE	A102	META	9912 127
10	PIKE	A102	META	9912 128
11	PIKE	A102	META	9912 129
12	PIKE	A102	META	9912 130
13	PIKE	A102	META	9912 131
14	PIKE	A102	META	9912 132
15	PIKE	A102	META	9912 133
16	PIKE	A102	META	9912 134
17	PIKE	A102	META	9912 135
18	PIKE	A102	META	9912 136
19	PIKE	A102	META	9912 137
20	PIKE	A102	META	9912 138
21	PIKE	A102	META	9912 139
22	PIKE	A102	META	9912 201
23	PIKE	A102	META	9912 202
24	PIRE	A102	МЕТА	9912 203
25	PIKE	A102	META	9912 204
26	PIKE	A102	<u>META</u>	9912 205
27	PIKE	_A102	META	9912 206

Amy Feldman, Franklin Circuit Clerk

1	<u>PIKE</u>	A102	META	9912 207	
2	PIKE	A102	META	9912 208	
3	PIKE	A102	META	9912 209	
4	PIKE	A102	META	9912 210	
5	PIKE	A102	META_	9912 211	
6	PIKE	_A102	META	9912 212	
7	PIKE	A102	META	<u>9912 213</u>	
8	PIKE	A102	META	9912 214	
9	PIKE	A102	META	9912 215	
10	PIKE	A102	META	9912 216	
11	PIKE	A102	META	9912 217	
12	PIKE	A102	META	9912 218	
13	PIKE	A102	META	9912 219	
14	PIKE	A102	META	9912 220	
15	PIKE	A102	META	9912 221	
16	PIKE	A102	META	9912 222	
17	PIKE	A102	META	9912 223	
18	PIKE	A102	META	9912 224	
19	PIKE	A102	META	9912 225	
20	PIKE	A102	META	9912 226	
21	PIKE	A102	META	9912 227	
22	PIKE	A102	META	9912 228	
23	PIKE	A102	META	9912 229	
24	PIKE	A102	META	9912 230	0201
25	PIKE	A102	МЕТА	9912 233	0201
26	PIKE	A102	META	9912 234	0201
27	PIKE	A102	META	9912 23 7	
	_				

Filed

1	PIKE	A #02	META	9912	<u> 305</u>	
2	PIKE	A102	META	9912	<u>317</u>	
3	PIKE	A102	META	9912	<u>318</u>	
4	PIKE	A102	META	9913	308	0201
5	PIKE	A102	META	9913	<i>334</i>	
6	PIKE	A102	META	9913	33 <u>5</u>	
7	PIKE	A106	COAL RUN			
8	PIKE	A109	BRUSHY			
9	PIKE	AIIO	LOWER JOHNS CREEK			
10	PIKE	C109	FEDS CREEK			
11	PIKE	C109	FEDS CREEK	9918	101	0202
12	PIKE	C109	FEDS CREEK	9918	202	0202
13	PIKE	E101	PHELPS .			
14	PIKE	E102	BLACKBERRY			
15	PIKE	E103	DESKINS			
16	PIKE	E103	DESKINS	9912	<u> 101</u>	
17	PIKE	E103	DESKINS	9912	102	
18	PIKE	E103	DESKINS	9912	<u> 103</u>	
19	PIKE	E103	DESKINS	9912	104	
20	PIKE	E103	DESKINS	9912	<u> 105</u> -	
21	PIKE	E103	DESKINS	9912	106	
22	PIKE	E103	DESKINS	9912	107	
23	PIKE	E103	DESKINS	9912	108	
24	PIKE	E103	DESKINS	9912	109	
25	PIKE	E103	DESKINS	9912	110	
26	PIKE	E103	DESKINS	9912		
27	PIKE	E103	DESKINS	9912	112	0202

Amy Feldman, Franklin Circuit Clerk

1	PIKE	E103	DESKINS	9912 113	
2	PIKE	E103	DESKINS	9912 114	
3	PIKE	E103	DESKINS	9912 115	
4	PIKE	E103	DESKINS	9912 116	
5	PIKE	E103	DESKINS	9912 117	
6	PIKE	E103	DESKINS	9912 118	
7	PIKE	E103	DESKINS	9912 119	
8	PIKE	E103	DESKINS	9912 120	
9	PIKE	E103	DESKINS	9912 121	
10	PIKE	E103	DESKINS	9912 122	
11	PIKE	E103	DESKINS	9912 123	
12	PIKE	E103	DESKINS	9912 124	
13	PIKE	_E103	DESKINS	9912 140	
14	PIKE	E103	DESKINS	9912 141	
15	PIKE	E103	DESKINS	9912 142	
16	PIKE	E103	DESKINS	9912 143	
17	PIKE	E103	DESKINS	9912 144	
18	PIKE	E103	DESKINS	9912 145	
19	PIKE	E103	DESKINS	9912 146	
20	PIKE	E103	DESKINS	9912 147	
21	PIKE	E103	DESKINS	9912 230	0202
22	PIKE	E103	DESKINS	9912 231	
23	PIKE	E103	DESKINS	9912 232	
24	PIKE	E103	DESKINS	9912 233	0202
25	PIKE	E103	DESKINS	9912 234	0202
26		E103		9912 235	
27			DESKINS	9912 236	

-1	1
•	000530
- (90
ı	1
	-00044
Į	12C53FF
	1-E436BF
	-4699-AB1
	67362-5797
	48A

	_	۳
a	_	
۲		1
	~	
	-	٠
	O	۰
	~	=
	ю	2
2		3
٩	7	Ę
	•	ø
	_	٠
	_	•
	-	
	7	
	4	
	Ť	
	7	
	75.05	
	75 06	
	275 Of	
	1275 OF	
	027E OF	
	3027E OF	
	00275 of	
	00027E OF	
	00027E OF	
	. 000275 of	
	. 000275 of	
	1 . 000275 of	
	1 . 000275 of	
	1 - 000275 of	

1	PIKE	E103	DESKINS	9912 238	
2	PIKE	E103	DESKINS	9912 239	
3	PIKE	E103	DESKINS	9912 240	
4	PIKE	E103	DESKINS	9912 241	
5	PIKE	E103	DESKINS	9912 242	
6	PIKE	E103	DESKINS	9912 243	
7	PIKE	E103	DESKINS	9912 244	
8	PIKE	E103	DESKINS	9912 245	
9	PIKE	E103	DESKINS	9912 246	
10	PIKE	E103	DESKINS	9912 247	
11	PIKE	E103	DESKINS	9912 248	
12	PIKE	E103	DESKINS	9912 249	
13	PIKE	E103	DESKINS	9912 250	
14	PIKE	E103	DESKINS	9912 251	
15	PIKE	E103	DESKINS	9918 101	0201
16	PIKE	E103	DESKINS	9918 102	0201
17	PIKE	E103	DESKINS	9918 103	
18	PIKE	E103	DESKINS	9918 104	
19	PIKE	E103	DESKINS	9918 10 <u>5</u>	
20	PIKE	E103	DESKINS	9918 106	
21	PIKE	E103	DESKINS .	9918107	
22	PIKE	E103	DESKINS	9918 108	
23	PIKE	E103	DESKINS	9918 109	
24	PIKE	E104	FREEBURN		
25	PIKE	F101	BELFERY		
26	PIKE	F102	LOWER BIG CREEK		
27	PIKE	F103	DR. J. E. JOHNSON		
			D 070 -C000		

1	PIKE	F104	BEVINS SCHOOL
2	PIKE	F105	RUNYON
3	PIKE	F106	TURKEY CREEK
4	PIKE	F107	HUDDY
5	PIKE	F108	OLD POND
6	SECTION 9	5. KRS 5.2	295 IS REPEALED AND REENACTED TO READ AS
7	FOLLOWS:		
8	The Ninety-fifth R	<u>epresentative</u>	e District shall consist of the following territory:
9			CENSUS
10	COUNTY	PREC SECT	NAME TRACT BLCK SECT
11	FLOYD		
12	FLOYD	A101	COURT HOUSE
13	FLOYD	A102	TRIMBLE BRANCH
14	FLOYD	A103	DEPOT
15	FLOYD	A104	RICHMOND
16	FLOYD	A105	CUFF
17	FLOYD	A106	PORTER
18	FLOYD	A107	AUXIER
19	FLOYD	A108	MIDDLE CREEK
20	FLOYD	A109	COW CREEK
21	FLOYD	AIII	JIM BANKS
22	FLOYD	A112	ROUGH & TOUGH
23	FLOYD	A113	ABBOTT
24	FLOYD	A114	JACK ALLEN
25	FLOYD	A116	CLIFF 2
26	FLOYD	B101	JOHN POSSUM

MAYTOWN

FLOYD

27

Filed

B102

1	FLOYD	B103	<u>BOSCO</u>			
2	FLOYD	B104	GARRETT/ROCK FORK			
3	FLOYD	B105	LACKEY/WAYLAND			
4	FLOYD	B108	BEECH GROVE			
5	FLOYD	B109	MOUTH OF BEAVER			
6	FLOYD_	B110	ALLEN-DWALE			
7	FLOYD	C101	<u>MARTIN</u>			
8	FLOYD	C102	<u>HALBERT</u>			
9	FLOYD	C103	DRIFT			
10	FLOYD	C104	JOHN ANT			
11	FLOYD	C105	<u>GEARHEART</u>			
12	FLOYD	C105	GEARHEART	9809	307	0303
13	FLOYD	C105	GEARHEART	9809	308	0202
14	FLOYD	C105	GEARHEART	9809	310	0201
15	FLOYD	C105	GEARHEART	9809	311	0202
16	FLOYD	C105	GEARHEART	9809	315	
17	FLOYD	C106	CLEAR CREEK			
18	FLOYD	C106	CLEAR CREEK	9810	201	0201
19	FLOYD	C111	ARKANSAS			
20	FLOYD	C112	FRASURES CREEK			
21	FLOYD	CH2	FRASURES CREEK	9808	419	0301
22	FLOYD	C112	FRASURES CREEK	9809	129	0202
23	FLOYD	C112	FRASURES CREEK	9809	307	0302
24	FLOYD	CI12	FRASURES CREEK	9809	318	
25	FLOYD	C112	FRASURES CREEK	9809	319	
26	FLOYD	C112	FRASURES CREEK	9809	326	
27	FLOYD	C112	FRASURES CREEK	9809	<u> 327</u>	

1	FLOYD	<u>C112</u>	FRASURES CREEK	9809 328	
2	FLOYD	C112	FRASURES CREEK	9809 329	
3	FLOYD	C112	FRASURES CREEK	9809 330	
4	FLOYD	C112	FRASURES CREEK	9809 331	
5	FLOYD	C112	FRASURES CREEK	9809 401	
6	FLOYD	C112	FRASURES CREEK	_9809402	
7	FLOYD	C112	FRASURES CREEK	9809 403	0202
8	FLOYD	C112	FRASURES CREEK	9809 410	0202
9	FLOYD	C112	FRASURES CREEK	9809 412	
10	FLOYD	C112	FRASURES CREEK	9809 413	
11	FLOYD	C112	FRASURES CREEK	9809 414	
12	FLOYD	C112	FRASURES CREEK	9809 415	
13	FLOYD	<u>C112</u>	FRASURES CREEK	9809 416	
14	FLOYD	C112	FRASURES CREEK	9809 417	
15	FLOYD	C112	FRASURES CREEK	9809 418	
16	FLOYD	C112	FRASURES CREEK	9809 419	
17	FLOYD	C112	FRASURES CREEK	9809 420	
18	FLOYD	C112	FRASURES CREEK	9809 421	
19	FLOYD	C112	FRASURES CREEK	9809 422	
20	FLOYD	C112	FRASURES CREEK	9809 423	
21	FLOYD	<u>C112</u>	FRASURES CREEK	9809 424	
22	FLOYD	D101	ANTIOCH		
23	FLOYD	D102	TICKEY	500	
24	FLOYD	D103	TOLER		
25	FLOYD	D104	MOUTH OF MUD		
26	FLOYD	D105	LITTLE MUD		
27	FLOYD	D106	<u>IYEL</u>		
					

48A67362-5797-4699-AB11-E136BF2C53FF: 000457 of 000530

EXH: 000379 of 000384

1

2

COUNTY

PREC SECT NAME

---CENSUS---

TRACT BLCK SECT

3	<u>BOYD</u>		
4	BOYD	A108	DURBIN-ASHLAND OIL
5	BOYD	A109	EAST FORK
6	BOYD	A118	FANNIN 1
7	BOYD	A119	FANNIN 2
8	BOYD	A121	CANNONSBURG
9	BOYD	C102	PRINCESS
0	BOYD	C103	GARNER
1	BOYD	C104	HOODS CREEK
2	BOYD	C105	FAIRVIEW
3	BOYD	C106	BUCKLEY #1
4	BOYD	C107	WESTWOOD
5	BOYD	C113	GREEN HILL
6	ELLIOTT		
7	LAWRENCE		
8	SECTION	1 100. KRS 5.	300 IS REPEALED AND REENACTED TO READ AS
9	FOLLOWS:		
20	The One Hund	redth Represent	ative District shall consist of the following territory:
1		9	CENSUS
22	COUNTY	PREC SECT	NAME TRACT BLCK SECT
23	<u>BOYD</u>		
4	BOYD	A101	COURTHOUSE
25	BOYD	A102	CITY BUILDING-ARGO
26	BOYD	A104	HAMPTON
27	BOYD	A107	ENGLAND HILL
	BR135900.100-1359I-00	047 05/16/20	Page 378 of 382 Amy Feldman, Franklin Circuit Clerk

1	BOYD	A110	ELMWOOD-HILL TOP
•	<u> </u>		

- 2 BOYD AIII GARTRELL
- 3 BOYD All3 GARTIN
- 4 BOYD A115 SOUTH ASHLAND
- 5 BOYD A116 RATCLIFF
- 6 BOYD AIIT OAKVIEW
- 7 BOYD B101 HERBST-GINN
- 8 <u>BOYD</u> <u>B104</u> <u>CARP</u>
- 9 BOYD B105 DEBORD-TANNERY
- 10 BOYD B107 VINCENT
- 11 BOYD B108 MT ADAMS
- 12 BOYD BIO9 PRICHARD
- 13 BOYD BIIO FOREST HILLS
- 14 BOYD BIII WRIGHT
- 15 BOYD B112 BRYSON
- 16 BOYD B113 SPRINGHILL
- 17 <u>BOYD</u> <u>B114</u> <u>BEECH</u>
- 18 BOYD BIIS GRAYSON ROADS
- 19 BOYD BII6 AVONDALE
- 20 BOYD B117 HILLENDALE
- 21 **BOYD B118 RICE # 1**
- 22 **BOYD B119 RICE # 2**
- 23 BOYD C108 MILLSEAT
- 24 BOYD C109 POLLARD
- 25 BOYD CI10 LEWIS
- 26 BOYD CIII BARBER
- 27 BOYD C112 MOORE

22-CI-00047

96 RS BR 1359

1	<u>BOYI</u>		CI14 MEADS I
2	BOYI		C115 ROCKDALE-SUMMITT
3	BOYI	<u> </u>	C116 WINSLOW-IRONVILLE
4	BOY		
5	<u>BOYI</u>)	W001 OHIO RIVER
6		Secti	on 101. KRS 5.010 is amended to read as follows:
7	For t	he pu	rpose of this chapter[legislative redistricting done by the Second Extraordinary
8	Sessi	on of	1991] :
9	(1)	The	boundaries of the legislative districts created by this chapter shall be those
10		show	n on the maps generated by the Legislative Research Commission's geographic
11		infor	mation system to accompany a [the] redistricting plan enacted into law, except
12		that,	notwithstanding provisions to the contrary in this chapter, the boundary
13		betw	een Tudor and Stonewall precincts in Fayette County shall be as it existed on
14		July	15, 1990, and as drawn on Fayette County precinct maps filed with the State
15		Boar	d of Elections. The official paper copies of these maps shall be on file with the
16		State	Board of Elections. A duplicate set of maps and associated population
17		infor	mation shall be retained by the Legislative Research Commission.
18	(2)	(a)	Designated precincts are those precincts in existence on July 15, 1990.
19			Precinct boundaries shown in the maps referred to in subsection (1) of this
20			section are taken from county precinct maps filed with the State Board of
21			Elections and verified and corrected by the Legislative Research Commission
22			staff in consultation with county election officials.
23		(b)	Census tracts and blocks shown in the maps referred to in subsection (1) of
24			this section are those utilized for the making of the 1990 United States Census.
25		(c)	Population data utilized for redistricting is the 1990 United States Census PL
26			94-171 population data that was deemed to be official by the United States
27			Secretary of Commerce on or before July 15, 1991, and election precinct

22-CI-00047 BR135900.100-1359

1	population data prepared by the Legislative Research Commission staff from
2	the official PL 94-171 population data.
3	SECTION 102. A NEW SECTION OF KRS CHAPTER 5 IS CREATED TO
4	READ AS FOLLOWS:
5	County boards of elections shall meet, immediately following the effective date of this
6	Act, for the purpose of reviewing the changes made to legislative district boundaries,
7	The county boards of elections shall redraw precinct boundaries so as to conform to
8	state legislative district boundaries established by the General Assembly in its 1996
9	Regular Session in order to minimize the number of split precincts. Any redrawing of
10	precinct boundaries required as a result of this redistricting shall be completed no later
11	than forty-five (45) days after the effective date of this Act, the provisions of KRS
12	117.055(3) notwithstanding.
13	Section 103. (1) A small number of precinct names have been abbreviated in a way
14	to preserve their identity while allowing them to fit in the space permitted for precinct
15	names. In codifying this Act, the Reviser of Statutes is directed to include the full name
16	from the State Board of Elections listing for any precinct whose name has been shown in
17	an abbreviated manner within this Act.
18	(2) In the tables for legislative districts given in this Act, the single listing of a
19	county or precinct within a county indicates that all of the territory of that county or
20	precinct is within the specified district. If the name of a county or precinct is given on a
21	separate line but the county is then repeated with precinct names on additional lines or the
22	precinct is then repeated with census track and block numbers on additional lines, this
23	indicates that only a portion of that county or precinct is within the specified district. In
24	codifying this Act, the Reviser of Statutes is directed to remove the separate line entries
25	for counties and precincts in those cases where the entire county or precinct is not within
26	the specified district.
27	Section 104. Whereas the Commonwealth is now prohibited by the decision in

22-CI-00047 BR135900.100-1359

- 1 Fischer v. State Board of Elections, Ky., 879 S.W.2d 475 (1994), from conducting
- 2 elections of members of the General Assembly, vacancies exist in some legislative seats,
- and the filing deadline for the 1996 elections is January 30, 1996, an emergency is
- 4 declared to exist and this Act takes effect upon its passage and approval by the Governor
- 5 or its otherwise becoming a law.

BR135900.100-1359

No. 16-1161

In The Supreme Court of the United States

BEVERLY R. GILL, ET AL.,

Appellants,

V.

WILLIAM WHITFORD, ET AL.,

Appellees.

On Appeal from the United States District Court for the Western District of Wisconsin

BRIEF OF AMICUS CURIAE THE NATIONAL REPUBLICAN CONGRESSIONAL COMMITTEE IN SUPPORT OF APPELLANTS

Jason Torchinsky
Counsel of Record
J. Michael Bayes
Shawn Toomey Sheehy
Phillip M. Gordon
Holtzman Vogel
Josefiak Torchinsky PLLC
45 North Hill Drive
Suite 100
Warrenton, VA 20186
(540) 341-8808
(540) 341-8809
Jtorchinsky@hvjt.law

P. Christopher Winkelman National Republican Congressional Committee 320 First Street, SE Washington, DC 20003 202-479-7000 202-484-2543

Counsel for Amicus Curiae

August 4, 2017

LANTAGNE LEGAL PRINTING 801 East Main Street Suite 100 Richmond, Virginia 23219 (800) 847-0477 Filed

i

TABLE OF CONTENTS

TAB	LE O	F AUTHORITIES	iii
STA		ENT OF INTEREST OF THE CUS CURIAE	1
SUM	IMA R	CY OF ARGUMENT	2
I.	Meth Com	'Efficiency Gap" is a Deeply Flawed nodology that Should Not Be a ponent of Any Judicially ageable Standard.	3
II.	for th	'Efficiency Gap" Does Not Account ne Natural Packing Effect of ical Geography	6
III.	Shap	Efficiency Gap" Requires Bizarrely ed Districts of The Kind That This t Previously Rejected	9
	A.	Examples from Illinois and Maryland Demonstrate the Efforts Undertaken to Account for the Democratic Party's Political Geography.	10
	В.	Wisconsin's Act 43 Districts Conform to Traditional Districting Criteria	19

05/16/2022

٠	•	

	C.	The EG, When Combined with Current Political Geography, Mathematically Forces	
		Resettlement of Voters into Non-	
			90
		Similar Voting Communities	40
	D.	The "Efficiency Gap" Generally	
		Fails to Recognize Democratic	
		Gerrymanders.	36
	E.	Appellees' "Efficiency Gap" Is	
		Biased Towards Democrats and Is	
		Likely to Cause Constitutional	
		Conflict with Section Two of The	
		Voting Rights Act	39
IV.	and	ers' Preferences Are Not Monolithic Unchanging, Contrary to the umptions of the "Efficiency Gap"	41
	A.	Wisconsin Voters, Much Like	
		Voters in the Rest of the United	
		States, are not Monolithic	50
V.		ellees Reliance on New, Yet	
	-	published, Research is Misguided	
		ause It Mischaracterizes Amicus'	
	_	uments and Ignores the	
		hodological Problems of the Research	
	Itsel	lf	56
CON	NCLU	JSION	60

iii

TABLE OF AUTHORITIES

CASES

Beer v. United States, 425 U.S. 130 (1976) 41
Bush v. Vera, 517 U.S. 952 (1996)passim
Colegrove v. Green, 328 U.S. 549 (1946)40
Comm. for a Fair & Balanced Map v. Ill. State Bd. of Elections, 835 F. Supp. 2d 563 (N.D. Ill. 2011)
Cooper v. Harris, 137 S. Ct. 1455 (2017)41
Davis v. Bandemer, 478 U.S. 109 (1986) 20, 27, 56
Fletcher v. Lamone, 831 F. Supp. 2d 887 (D. Md. 2011)
Gaffney v Cummings, 412 U.S. 735 (1973) 56, 58
Gomillion v. Lightfoot, 364 U.S. 339 (1960). 18, 20, 28
Hunt v. Cromartie, 526 U.S. 541 (1999)20, 27
Karcher v. Daggett, 462 U.S. 725 (1983) 20, 57
League of United Latin Am. Citizens v. Perry (LULAC), 548 U.S. 39955, 60
League of Women Voters of Fla. v. Detzner, 172 So. 3d 363, 369 (Fla. 2015)

iv

Shapiro v. McManus, 203 F. Supp. 3d 579 (D. Md. 2016) (denying motion to dismiss) (after remand from this Court in Shapiro v. McManus, 136 S.Ct. at 456 (2015))
Shaw v. Reno, 509 U.S. 630 (1993) passim
Vieth v. Jubelirer, 541 U.S. 267 (2004) 7, 40, 42, 60
Whitford v. Gill, 218 F. Supp. 3d 837, 947 (W.D. Wis. 2016)
OTHER AUTHORITIES
Andrew Mercer, Claudia Deane, & Kyley McGeeney, Why 2016 Election Polls Missed Their Mark, Pew Research Center (Nov. 9, 2016)
Ballotpedia, Governor of Wisconsin, https://ballotpedia.org/Governor_of_Wisconsin (last visited July 25, 2017)
Ballotpedia, New Jersey's 5 th Congressional District, https://ballotpedia.org/New_Jersey%27s_ 5th_Congressional_District (last visited July 26, 2017)

v

Barone & Ujifusa, Almanac of American Politics 199624, 25
Chris Tausanovitch & Christopher Warshaw, Representation in Municipal Government, Am. Pol. Sci. Rev. 605, 609 fig. 1
Courtney Kueppers, Trump Becomes First Republican Presidential Candidate Since 1984 to Win Wisconsin, Wisconsin Public Radio (Nov. 8, 2016)
David Nir, Daily Kos Elections' Presidential Results by Congressional District for the 2016 and 2012 Elections, Daily Kos, https://www.dailykos.com/stories/2012/11 /19/1163009/-Daily-Kos-Elections- presidential-results-by-congressional- district-for-the-2012-2008-elections (last visited July, 31 2017)
Election 2016, Maryland Results, N.Y. Times (Aug. 1, 2017, 11:22 AM)17
Expert Report of Sean P. Trende at ¶ 103, Common Cause v. Rucho, Nos. 16-1026, 2017 U.S. Dist. LEXIS 30242 (M.D.N.C. 2017)
Geoffrey Skelley, Just How Many Obama 2012-Trump 2016 Voters Were There?, Rasmussen Reports (June 01, 2017)

vi

Hope Kirwan, Ron Kind Running Unopposed For Congressional Seat, Wisconsin Public Radio (Nov. 3, 2016, 9:40 AM)
Jessica Taylor, The Counties that Flipped from Obama to Trump, in 3 Charts, National Public Radio (Nov. 15, 2016, 12:26 PM)
Jowei Chen & David Cottrell, Evaluating Partisan Gains from Congressional Gerrymandering: Using Computer Simulations to Estimate the effect of Gerrymandering in the U.S. House, 44 Electoral Stud. 329, 336 (2016)
Jowei Chen & Jonathan Rodden, <i>Don't Blame the Maps</i> , N.Y. Times (Jan. 24, 2014)
Jowei Chen & Jonathan Rodden, Unintentional Gerrymandering: Political Geography and Electoral Bias in Legislatures, 8 Q.J. of Pol. Sci. 239, 245 (2013)
Jowei Chen, The Impact of Political Geography on Wisconsin Redistricting: An Analysis of Wisconsin's Act 43 Assembly Districting Plan, Election L. J.: Rules, Pol., Pol'y (June 2017)
Kyle Bentle, In Illinois, Chicago-area Clinton Votes Overtook Rest of State, Chi. Trib. (Nov. 9, 2016)

vii

Malia Jones & Caitlin McKown, How and Where Trump Won Wisconsin in 2016, WisCONTEXT (Nov. 21, 2016, 3:00 PM). 32, 33
Mark Fahey & Nicholas Wells, <i>The Places</i> That Flipped and Gave the Country to Trump, CNBC,
http://www.cnbc.com/heres-a-map-of-the- us-counties-that-flipped-to-trump-from- democrats/
Md. Dept. of Planning, Maryland's 2011 Congressional Districts, available at http://planning.maryland.gov/PDF/Redis tricting/2010maps/Cong/Statewide.pdf
Mark Brown, <i>Illinois Gerrymandering</i> Doesn't Measure Up to Wisconsin, Chi. Sun Times (06/19/2017)
Micah Cohen, Growth of Suburban D.C. Is Felt Politically in Maryland, N.Y. Times, FiveThirtyEight (Sept. 27, 2012, 8:48 PM)
Michael Kang, <i>The Bright Side of Partisan</i> Gerrymandering, 14 Cornell J.L. & Pub. Pol'y 443, 464 (2005)
Nicholas Stephanopoulos & Eric McGhee, Partisan Gerrymandering and the Efficiency Gap, 82 U. Chi. L. Rev. 831, 853 (2015)

viii

Paul L. McKaskle, Of Wasted Votes and No Influence: An Essay on Voting Systems in the United States, 35 Hous. L. Rev. 1119,
1144-45 (1998)
Political Polarization in the American Public: Section 3: Political Polarization and
Personal Life, Pew Research Center (June 12, 2014)
Real Clear Politics, Polls: Georgia 6 th District Run-Off Election – Handel vs. Ossoff
(June 20, 2017)
Real Clear Politics, Polls, Wisconsin: Trump vs. Clinton, https://www.realclearpolitics.com/epolls/ 2016/president/wi/wisconsin_trump_vs_c linton-5659.html#polls (last visited July
17, 2017)
Saturday Night Live: The Bubble (NBC television broadcast November 19, 2016)7
Simone Pathe, It's Election Day in the Most Expensive House Race Ever, Roll Call (June 20, 2017 5:04 AM)
US Election Atlas, 1992 Presidential Election
Results - Wisconsin, http://uselectionatlas.org/RESULTS/stat e.php?year=1992&fips=55&f=0&off=0&e lect=0&minper=0 (last visited July 14,
2017)59

Filed

ix

USG	S, The National Map Small Scale: Illinois, Congressional Districts – 113 th Congress, available at https://nationalmap.gov/small_scale/prin
	table/congress.html35
Wis.	Elections Comm., 2014 Fall General Election Results, Ward-by-Ward Election Results for All Offices (2014)
Wis.	Elections Comm., 2016 Fall General Election Results, Ward by Ward Original and Recount President of the United States.xlsx (2016)
Wis.	Legislative Tech. Serv. Bureau, Statewide Congressional Maps, available at http://legis.wisconsin.gov/ltsb/ gis/maps/

STATEMENT OF INTEREST OF THE AMICUS **CURIAE**

The National Republican Congressional Committee ("NRCC") is the principal national political party committee focused on electing Republican candidates to the United States House of Representatives. Members of the NRCC include all incumbent Republican House Members. A Chairman and the Executive Committee, composed of the Republican House Members, govern the NRCC.¹ Most of the NRCC's Members—excluding only those from states with only one congressional districteach represent a single congressional district whose boundaries are re-established after each decennial census.2

Consequently, a ruling from this Court will directly impact amicus.

8A67362-5797-4699-AB11-E136BF2C53FF: 000467 of 000530

¹ No party's counsel authored any part of this brief. No person other than the amicus curiae made a monetary contribution intended to fund preparation or submission of this brief. On July 13 and July 17, 2017, counsel for Appellants and Appellees, respectively, provided consent to all timely filed amicus briefs. The parties' letters consenting to the filing of amicus briefs have been filed with the Clerk.

² The RNC and NRCC jointly filed a brief in this case at the jurisdictional statement stage, and the NRCC hereby readopts that brief.

Filed

05/16/2022

SUMMARY OF ARGUMENT

The so-called 'Efficiency Gap' is the latest in a series of quantitative measures put forward in order to attempt to convince Federal and State courts that the 'problem' of 'political gerrymandering' can be subjected to a manageable, mathematical standard. The 'Efficiency Gap' is in reality nothing more than an attempt to impose a state-wide proportional vote requirement for legislative bodies on the basis of statewide vote for candidates in individualized district by district contests who affiliate with a particular political party.

This proposed 'Efficiency Gap' measure, along with every other quantitative method so far presented, fails to prove a Constitutional and workable test.

First, the 'Efficiency Gap' fails because it does not account for natural political geography. The reality of population distribution in the United States today is that voters who support Democratic candidates tend to live in more densely populated areas. This presents a challenge to the Democratic Party as it seeks to win elections in districts drawn redistricting accordance with traditional principles - starting with equal population and compactness. We will illustrate this problem by further examining the political geography Wisconsin and other states.

Second, the remedy to meet the 'Efficiency Gap' test requires bizarrely shaped districts that carve up certain jurisdictions and pair far flung and

disparate communities into the same representative districts. In this case, the Wisconsin districts challenged complied with all of the traditional districting criteria and with the requirements of the Wisconsin Constitution. We will present this Court with examples of bizarrely shaped maps adopted by Democrat politicians attempting to preserve political power while eschewing traditional redistricting principles and carving up communities to create districts that they hope will achieve their political goals. While this choice was made in Illinois and Maryland, this Court should not impose such conditions a national and constitutional as requirement.

Third, the 'Efficiency Gap' assumes that voters are monolithic and unchanging in the candidates they support, and will only support candidates of a particular political party. This is simply not the case in the United States. We will present this Court with numerous examples of cases where voters changed candidate of the party they supported both from election cycle to election cycle, and even within the same election cycle.

Finally, the appellee's attempts to introduce new research to defend their case fails because it mischaracterizes arguments and ignores the other methodological problems identified herein.

I. The "Efficiency Gap" is a Deeply Flawed Methodology that Should Not Be a Component of Any Judicially Manageable Standard.

4

"[T]he court... is being asked to elevate the efficiency gap theory from the annals of a single nonpeer-reviewed law review article to the linchpin of constitutional elections jurisprudence. This request is made despite the efficiency gap's significant... limitations...." Whitford v. Gill, 218 F. Supp. 3d 837, 947 (W.D. Wis. 2016) (Griesbach, J., dissenting). In order to show these limitations, amicus has previously argued that the EG is a poor choice for a statistical model on multiple grounds. See Brief of Amici Curiae the Republican Nat'l Comm. & the Nat'l Republican Cong. Comm. in Support of Appellants at 3-8, Whitford v. Gill, (2017) (No. 16-1161) (hereinafter Jurisdictional Brief). First, the EG treats certain votes as "wasted" if they do not assist a candidate's victory. 3 Id. Second, the EG does not take into consideration the political geography of the United States as a whole and urban areas specifically. *Id.* Third, the EG assumes that proportional representation is constitutionally required. Id at 27-30.

Unsurprisingly there is an additional area where the efficiency gap fails. The math of the EG calculation can itself lead to some very strange

05/16/2022

³ As amicus stated in the jurisdictional brief, and it bears repeating here: "Labeling any vote as a 'wasted' vote is anathema to any conception of a representative form of government... no vote should ever be considered by the courts or by the people as 'wasted.' Every vote and every voter in every precinct plays a vital role in our system of government." *See Jurisdictional Brief* at 3-4 n.2.

05/16/2022

results.⁴ See Whitford, 218 F. Supp. 3d at 957 (Griesbach, J., dissenting) (noting that ultimately the logic of the efficiency gap is circular). For instance, Scenario 1. which isgerrymandered state ("State A") where the "packing" and "cracking" of voters was extreme. This hypothetical state has 4 districts. District 1 and 2 has a ratio of Democrats to Republicans of 70% to 30%. Districts 3 and 4 has a ratio of Democrats to Republicans of 30% to 70%. Assume that the vote total matched those same percentages. The result would be an EG of 0. Therefore, according to the Authors of the EG, there is no evidence in State A of a partisan gerrymander. Cf. id. at 959 (showing that a 75%-25% district results in no efficiency gap because the "wasted" votes cancel each other out.).

Now, imagine Scenario 2. Scenario 2 is a different state ("State B") and has been redistricted to have a nearly equal 50/50 split between Democrats and Republicans. Assume the election results are the following: All districts are closely contested but because of a variety of factors (none of which are factored in by the EG) the Democrats sweep every contest, winning by no more than 6% in any district. This election would result in an extremely large EG for State B even though each candidate was

⁴ As a reminder to the Court, the mathematical formula can be expressed in the following way, EG = Wr/n - Wd/n, where W = "wasted" votes, d and r= individual political parties, and n = total number of votes in the election. See Whitford, 218 F. Supp. 3d at 904 n.276.

05/16/2022

each district. The competitive in actual calculation for Scenario 2 would be as follows: District 1 had a vote of 53% Democrat to 47% Republican: District 2 and 3 each had a vote of 52% Democrat to 48% Republican; and District 4 was the closest contest with a vote of 51% Democrat to 49% Republican. The total EG of this very closely contested election is .47 or 47%. If Appellees succeed, then State A, with completely non-competitive elections, is a non-partisan redistricting and State B is an extremely aggressive Democratic partisan gerrymander that should be reviewed by the courts and found unconstitutional. This result is, of course, absurd. See id. at 956 ("[T]he efficiency gap is merely a somewhat more sophisticated way of saying that [a political party] won a large number of close elections."); see also id. ("[S]imply stating that there is a high gap does not tell us anything about gerrymandering... even if partisan intent is present; it simply means one side won significantly more close elections than the other.").

II. "Efficiency Gap" Does Not Account for the Natural Packing Effect of Political Geography.

In its Jurisdictional Brief, the RNC and NRCC argued that the political geography of the United States in general, and Wisconsin in particular, has a pronounced effect on the efficiency gap. See Jurisdictional Brief at 3-12. This is a phenomenon that the majority and dissent below and this Court have noted in prior cases. Whitford, 218 F. Supp. 3d at 919 ("Wisconsin's political geography affords Republicans a modest natural advantage in

7

05/16/2022

districting."); see also Vieth v. Jubelirer, 541 U.S. 267, 290 (2004) ("[P]olitical groups that tend to cluster (as is the case with Democratic voters in cities) would be systematically affected by what might be called a 'natural' packing effect."); id. at 309 (Kennedy, J., concurring) (citing a study on political geography stating that "[c]ompactness standards help Republicans because Democrats are more likely to live in high density regions.").5 Amicus further argued that the natural result of the EG as a justiciable standard is picking political winners and losers. See Jurisdictional Brief at 6.

Amicus has also argued that Republicans have a natural advantage in redistricting due to political geography. See Jurisdictional Brief at 8-14. This advantage is due to many factors. *Id.* First, Democrats are highly concentrated in cities while Republicans tend to be disbursed throughout more rural and exurban areas. Id. at 9-10; see also infra Figures 17, 18, 19, and 20. This is a phenomenon that repeats itself in Wisconsin. Jurisdictional Brief at 11. By using examples from other states, amicus argued that maintaining traditional districting criteria coupled with Democratic clustering in cities results in additional Republican seats. *Id* at 12-14.

⁵ This natural clustering effect is so widely known that it is accepted as fact in popular culture. See generally Saturday Night Live: The Bubble (NBC television broadcast November 19, 2016) (available at http://www.nbc.com/saturday-night-live/video/thebubble/3428577?snl=1) (comically describing Brooklyn New York as a progressive utopia of "likeminded freethinkers, and no one else").

05/16/2022

By way of example, amicus showed that, in Florida for the Bush-Gore presidential election, "Bush received over 80% of the vote in only 80 precincts. Gore received over 80% [of the vote] in almost 800 precincts." Jowei Chen & Jonathan Rodden, Unintentional Gerrymandering: Political Geography and Electoral Bias in Legislatures, 8 Q.J. of Pol. Sci. 239, 245 (2013). This same type of phenomenon exists at the ward level in Wisconsin.

For example, in the 2016 presidential election in Wisconsin, President Trump received 80% or more of the vote in 43 wards, Secretary Clinton received 80% or more of the vote in 260 wards. Wis. Elections Comm., 2016 Fall General Election Results, Ward by Ward Original and Recount President of the United States.xlsx (2016),availablehttp://elections.wi.gov/electionsvoting/results/2016/fall-general. This is not just limited to presidential elections. In the 2014 Wisconsin governor's race, Republican Scott Walker received 80% or more of the vote in 65 wards. Wis. Elections Comm., 2014 Fall General Election Results, Ward-by-Ward Election Results for All available Offices (2014),athttp://elections.wi.gov/elections-The voting/results/2014/fall-general. Democratic challenger received 80% or more of the vote in 248 wards. Id. Finally, there is the 2014 Secretary of State race in which Wisconsin elected a Democrat for Secretary of State but Republicans for all other statewide offices. See infra Table 5. The Republican Secretary of State challenger received 80% or more of the vote in 28 wards, compared to Democrat Doug La Follette receiving 80% or more of the vote in 257

wards. Wis. Elections Comm., 2014 Fall General Election Results, Ward-by-Ward Election Results for All Offices (2014). It is also interesting to note that Democratic candidate for Secretary of State, Doug La Follette, outperformed all other Democratic challengers in the 2014 statewide election. See infra Table 1.

2014 Wisconsin Statewide Democratic Candidate Performance				
Candidate	Office	Party	Vote %	Vote Total
Doug La Follette	Secretary of State	Democrat	50%	1,161,113
	Candidate for			
Mary Burke	Governor	Democrat	46.59%	1,122,913
	Candidate for			
Susan Happ	Attorney General	Democrat	45.39%	1,066,866
	Candidate for			
Davi Sartori	Treasurer	Democrat	44.73%	1,026,548

Table 1: Data retrieved from Wis. Elections Comm., 2014 Fall General Election Results, Statewide Summary Election Results for All Offices (2014), availableathttp://elections.wi.gov/electionsvoting/results/2014/fall-general.

There are more than 3,000 wards in Wisconsin. The data shows that, while Democratic candidate support is geographically concentrated, Republican support is geographically dispersed. Taken together, this is simply more evidence that Democrats are densely clustered while Republicans are spread out geographically.

III. The "Efficiency Gap" Requires Bizarrely Shaped Districts of The Kind That This Court Previously Rejected.

05/16/2022

Amicus previously argued that requiring states to apply the EG to their redistricting methodology would result in bizarrely shaped maps that this Court has attempted to avoid. See Jurisdictional Brief at 25-27. Amicus further argued that this Court should refuse to adopt the EG as it will only result in the Court choosing political winners and losers due to political geography. *Id* at 27.

A. Examples from Illinois and Maryland Demonstrate the Efforts Undertaken to Account for the Democratic Party's Political Geography.

Illinois has been cited as a partisan gerrymander. See Jowei Chen & Jonathan Rodden, Don't Blame the Maps, N.Y. Times (Jan. 24, 2014), https://www.nytimes.com/2014/01/26/opinion/sunday/ its-the-geography-stupid.html (hereinafter Chen, Don't Blame the Maps); see also Expert Report of Sean P. Trende at ¶ 103, Common Cause v. Rucho, Nos. 16-1026, 16-1164, 2017 U.S. Dist. LEXIS 30242 (M.D.N.C. 2017) ECF No. 73-1 (hereinafter Trende, Expert Report) (stating that Democrats sought to eliminate 5 Republican seats). One of the authors of the EG has stated that Illinois has "quite small efficiency gaps...." Mark Brown. IllinoisGerrymandering Doesn't Measure Up to Wisconsin, Sun Times (06/19/2017), http://chicago.suntimes.com/chicago-politics/illinoisgerrymandering-doesnt-measure-up-to-wisconsin/ (quoting Nicholas Stephanopoulos, stating that the EG for Illinois is "below 5 percent" and "they average out to very close to zero"); see also Trende,

05/16/2022

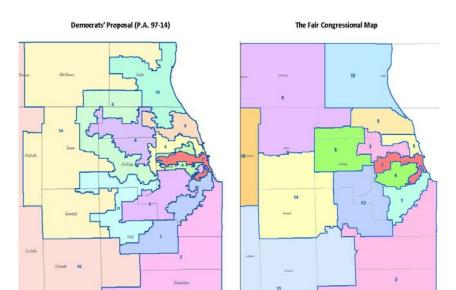
18A67362-5797-4699-AB11-E136BF2C53FF: 000477 of 000530

EXH: 000021 of 00007

Expert Report at ¶ 103 (noting that in some years the current Illinois redistricting plan has seen EG's that indicate the plan favors Republicans.). Comparing the Illinois congressional map to the Wisconsin map, it appears obvious that the reason the efficiency gap is so low in Illinois is because of the Democratic partisan gerrymander not despite it. See infra Figures 1, 7, & 21.

"By artfully dividing up Chicago into piesliced districts extending from Lake Michigan into the suburbs, the Illinois Democrats have done better for themselves than the outcome of... nonpartisan simulations." See Chen, Don't Blame the Maps. Furthermore, population alone does not force Chicago to be divided up like slices of pizza. A map can be, and has been, drawn that complies with traditional districting principals more so than the current Illinois map. See Comm. for a Fair & Balanced Map v. Ill. State Bd. of Elections, 835 F. Supp. 2d 563, app. C at 596 & app. E at 598. (N.D. Ill. Dec. 15, 2011) (three-judge court); see also infra Figure 1.

05/16/2022



This figure shows a side-by-side comparison of the Democratic Party gerrymander of Congressional districts in the Chicago area. The shows Illinois' the left Congressional Districts, which takes great pains to extruded pancake-like shapes reach from the center of Chicago into the suburbs and exurbs. This is in obvious contrast to the map presented by Plaintiffs Illinois challenging the alleged partisan gerrymander. The "Fair Congressional Map" more faithfully follows traditional districting principles. Pls.' Mot. for Prelim. Inj. & Expedited Disc. at 26, Comm. for a Fair & Balanced Map v. Ill. State Bd. of Elections, 835 F. Supp. 2d 563 (N.D. Ill. Dec. 15, 2011) (No. 1:11-cv-05065) ECF No. 24.

The same geographic concentrations that are present in other states are present in Illinois, as represented in the following graphic representations of votes received by the Democratic candidate for President in 2016:

05/16/2022

13

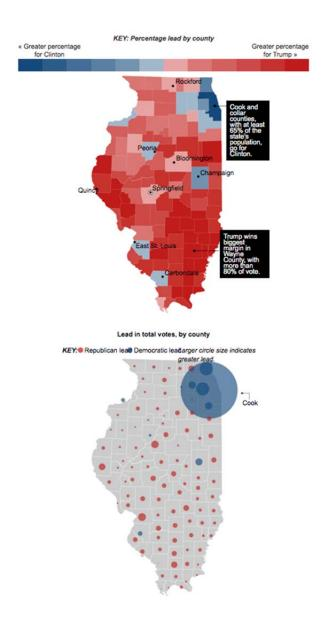


Figure 2: Kyle Bentle, In Illinois, Chicago-area Clinton Votes Overtook Rest of State, Chi. Trib. (Nov. 9, 2016).

http://www.chicagotribune.com/news/data/ct-illinois-president-results-20161108-htmlstory.html.

When the maps from figures 1 and 2 are compared, the reason for the tortured shapes in the enacted Illinois congressional map becomes clear. The Illinois map did exactly what the Plaintiffs in Wisconsin are asking this Court to impose as a constitutional requirement. See supra Figures 1 & 2. Essentially, these maps pancaked the Congressional Districts in northeastern Illinois to minimize the impact of the geographic concentration of regular Democratic Party voters across as many Congressional districts as possible.

Furthermore, in 2011, Maryland's Democrat controlled legislature adopted a similarly bizarrely shaped map. In the course of rejecting a political gerrymandering claim in Fletcher v. Lamone, Judge Titus' concurring opinion declared that the intent of Maryland's enacted congressional map was to disadvantage the incumbent Republican legislator. Fletcher v. Lamone, 831 F. Supp. 2d. 887, 905-06 (D. Md. 2011) (Titus, J., concurring). Judge Titus noted that the enacted congressional map added "several hundred thousand residents of far more densely populated Montgomery County... to the district[]" shattering communities of interest. See id. at 906 (emphasis added). Suburban and highly Democratic Montgomery County differs from rural Garrett County in that Garret County residents farm, mine, and work in paper mills, while Montgomery County

05/16/2022

residents "do not know what a coal mine or paper mill even looks like." *Id.* Judge Titus further explained, "The shape of congressional district three is almost impossible to describe. It includes a snippet of Baltimore City, portions of Baltimore County, a small segment of Montgomery County, a large chunk of Anne Arundel County, and an isolated snippet that includes Annapolis that is detached from the rest of the district and can only be reached by water." Id.

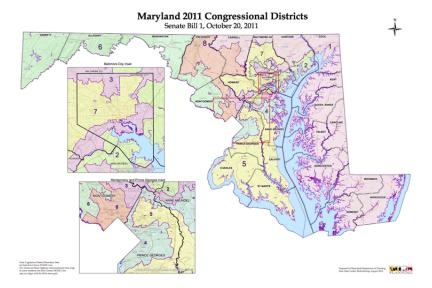


Figure 3: Md. Dept. of Planning, Maryland's 2011 Congressional Districts, availablehttp://planning.maryland.gov/PDF/Redistricting/201 0maps/Cong/Statewide.pdf.

Similar to Illinois, the far more densely populated Montgomery County has a substantially different partisan composition than the rural

Garrett County, the western-most county in Maryland.

The 2008 Vote in Maryland

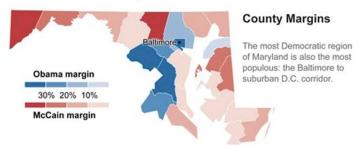


Figure 4: This map reflects the 2008 Presidential vote margins by county. Micah Cohen, *Growth of Suburban D.C. Is Felt Politically in Maryland*, N.Y. Times, FiveThirtyEight (Sept. 27, 2012, 8:48 PM), https://fivethirtyeight.blogs.nytimes.com/2012/09/27/growth-of-suburban-d-c-is-felt-politically-in-maryland/?mcubz=0.

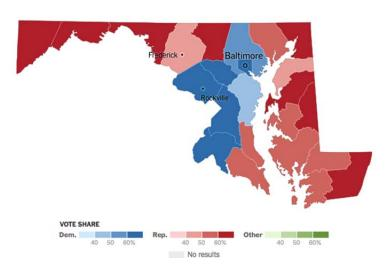


Figure 5: This map reflects the 2016 Presidential vote margins by county. Election 2016, Maryland Results, N.Y. Times (Aug. 1, 2017, 11:22 AM), https://www.nytimes.com/elections/results/maryland ?mcubz=0.

The Maryland congressional map is currently the subject of pending litigation in Shapiro v. McManus, 203 F. Supp. 3d 579 (D. Md. 2016) (denying motion to dismiss) (after remand from this Court in Shapiro v. McManus, 136 S.Ct. at 456 (2015)).

The maps in Maryland are yet another illustration of the types of maps and bizarrely shaped districts required for the Democratic Party to deal with their political geography problem when trying to apply traditional districting criteria particularly the equal population and compactness requirements.

> Wisconsin's General Assembly and

05/16/2022

congressional district maps by comparison lack any of the snakes, "sacred Mayan bird[s]," "Rorschach ink-blot test[s]," and "uncouth twenty-eight-sided figure[s]" that the Court has identified in other maps. See Shaw v. Reno, 509 U.S. 630, 635, 658 (1993); Gomillion v. Lightfoot, 364 U.S. 339, 340 (1960); Bush v. Vera, 517 U.S. 952, 974 (1996) (O'Connor, J., concurring); see also Figures 9-16; compare Whitford, 218 F. Supp. 3d at 939-40 (Griesbach, J., dissenting) (explaining that Appellees made no attempt to show that districting lines because Act 43 does not violate traditional districting criteria); with Figures 6-8.6

⁶ This is not to suggest that the states and Congress are powerless to devise limitations on the drafters of maps. States and Congress are free, with certain limitations, to develop and impose redistricting criteria. Congress has so far chosen not to exercise this power for congressional districts beyond requiring the use of single-member districts for seats in the U.S. House of Representatives and the Voting Rights Act. However, several states have imposed enforceable criteria pursuant to state constitutional or legislative authority. See, e.g., League of Women Voters of Fla. v. Detzner, 172 So. 3d 363, 369 (Fla. 2015) (describing Florida's 2010 constitutional amendment that prohibits the drawing of any district with the intent to favor or disfavor a political party or incumbent).

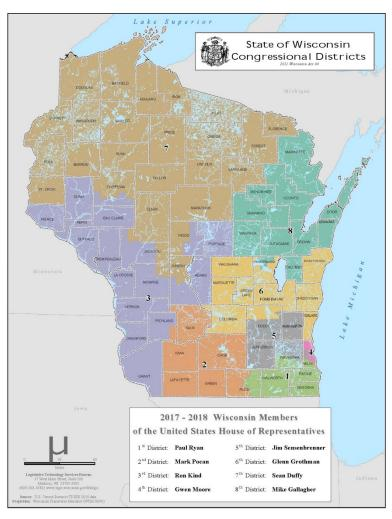


Figure 6: Wis. Legislative Tech. Serv. Bureau, Statewide Congressional Maps, available at http://legis.wisconsin.gov/ltsb/gis/maps/.

B. <u>Wisconsin's Act 43 Districts Conform to Traditional Districting Criteria.</u>

Compactness, contiguity, respect for jurisdictional boundaries, and incumbent protection

05/16/2022

have all been identified as traditional districting criteria by the courts. See, e.g., Karcher v. Daggett, 462 U.S. 725, 740 (1983). Act 43 meets all of the typical traditional districting criteria that are used as evidence to determine if specific districts are impermissible gerrymanders. See Whitford, 218 F. Supp. 3d at 940 (Griesbach, J., dissenting) ("Act 43 does not violate any of the redistricting principles that traditionally govern the districting process..."). Furthermore, Appellees did not even argue that Act 43's districts violated traditional districting criteria. *Id.* ("[Plaintiffs] conced[e] that the districts drawn by Act 43 are sufficiently compact, contiguous and respectful of political boundaries.").

Compare Figures 6, 7 and 8 to maps of districts more traditionally identified gerrymanders. See Vera, 517 U.S. at 987 app. A, 988 app. B, 989 app. C; Shaw, 509 U.S. at 635, 658 app.; Davis v. Bandemer, 478 U.S. 109, 180 n. 21, 183 n. 24 (1986); Hunt v. Cromartie, 526 U.S. 541, at 543, app. (1999); Gomillion, 364 U.S. at 340, app.; compare infra Figures 9-16; with supra Figure 6; and infra Figures 7-8. It is hard not to notice a significant difference between these various maps. The reasons shapes are important is not just visual preference but also so that legislators may identify potential gerrymanders. See Whitford, 218 F. Supp. 3d at 944-45 (Griesbach, J., dissenting). "[M]apmakers (and their critics) will immediately be able to detect when their efforts have produced unusual and suspicious visual results-dragons in flight, salamanders, sick chickens, or any other of the flamboyantly monikered chimeras that creative cartographers have conjured up over the decades." *Id*.

05/16/2022

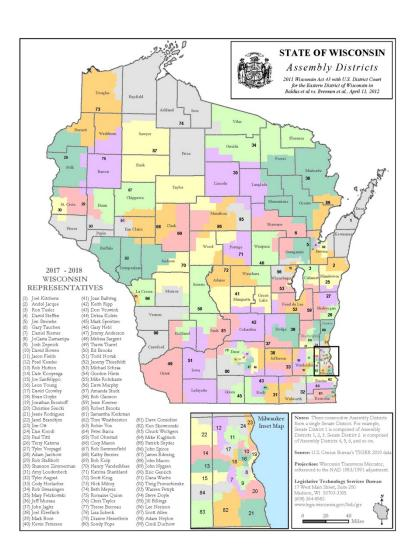


Figure 7: Wis. Legislative Tech. Serv. Bureau, Statewide Assembly Maps, availableathttp://legis.wisconsin.gov/ltsb/gis/maps/.

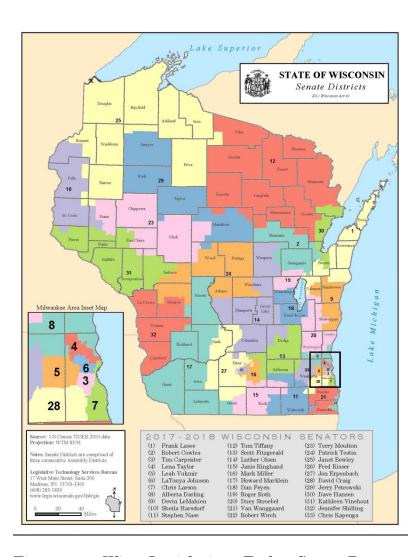


Figure 8: Wis. Legislative Tech. Serv. Bureau, Statewide Senate Maps, availablehttp://legis.wisconsin.gov/ltsb/gis/maps/.

22-CI-00047

TEXAS CONGRESSIONAL DISTRICT 30

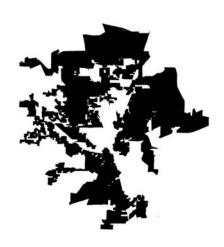
Figure 9: "District 30 shows substantial disregard traditionaldistricting principles compactness and regularity...." Vera, 517 U.S. at 966.

48A67362-5797-4699-AB11-E136BF2C53FF: 000489 of 000530

24

Apppendix B to opinion of O'CONNOR, J.

APPENDIX B TO OPINION OF O'CONNOR, J.



TEXAS CONGRESSIONAL DISTRICT 18

Figure 10: District 18 "has some of the most irregular boundaries of any congressional district in the country..." Vera, 517 U.S. at 973 (quoting Barone & Ujifusa, Almanac of American Politics 1996, at 1307). Taken together, "Districts 18 and 29 interlock 'like a jigsaw puzzle... in which it might be impossible to get the pieces apart." Id. (quoting Barone & Ujifusa, Almanac of American Politics 1996, at 1307-1308).

05/16/2022



TEXAS CONGRESSIONAL DISTRICT 29

Figure 11: District 29 "resembles 'a sacred Mayan bird, with its body running eastward along the Ship Channel from downtown Houston until the tail terminates in Baytown. Spindly legs reach south to Hobby Airport, while the plumed head rises northward almost to Intercontinental airport.... In the western extremity of the district, an open beak appears to be searching for worms in Spring Branch. Here and there, ruffled feathers jut out at odd angles." Vera, 517 U.S. 973-74 (quoting Barone & Ujifusa, Almanac of American Politics 1996, at 1335).

48A67362-5797-4699-AB11-E136BF2C53FF: 000491 of 000530

26

APPENDIX NORTH CAROLINA CONGRESSIONAL PLAN Chapter 7 of the 1991 Session Laws (1991 Extra Session)

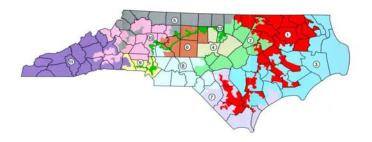


Figure 12: District 12 "winds in a snakelike fashion through tobacco country, financial centers, and manufacturing areas..." Shaw, 509 U.S. at 635.

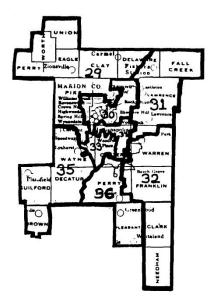


Figure 13: "[O]ne Democratic voter remarked when the Senate plan was unveiled: People who live near the [district line separating Senate districts 33 and

34] are going to need an Indian guide and a compass to figure out which district they're in." *Bandemer*, 478 U.S. at 183 n. 24 (Powell, J., concurring in part and dissenting in part) (internal quotations omitted).

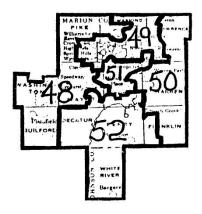


Figure 14: This map "shows... grotesque gerrymandering." *Bandemer*, 478 U.S. at 180 n. 21 (Powell, J., concurring in part).

APPENDIX TO OPINION OF THE COURT

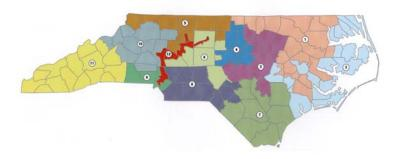


Figure 15: "[W]hile District 12 is wider and shorter than it was before, it retains its basic 'snakelike' shape..." *Cromartie*, 526 U.S. at 543, app.

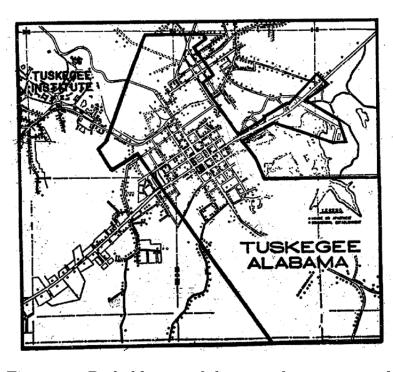


Figure 16: Probably one of the most famous example of gerrymandering is the "uncouth twenty-eightsided figure" in Gomillion v. Lightfoot. Gomillion, 364 U.S. at 340, app.

C. The EG, When Combined with Current Political Geography, Mathematically Forces Resettlement of Voters into Non-Similar Voting Communities.

As previously shown, Democratic voters tend to cluster in population centers and Republican voters tend to live in more rural areas. The question remains, is this phenomenon reflective of party affiliation or also political ideology? The data on the concentration of liberals in major urban areas is extensive. For example, in 50 of the 67 cities in the

48A67362-5797-4699-AB11-E136BF2C53FF: 000495 of 000530

EXH: 000039 of 000071

United States with a population of over 250,000, the people lean liberal in their political outlook. See Tausanovitch & Christopher Warshaw, Representation in Municipal Government, Am. Pol. Sci. Rev. 605, 609 fig. 1 (hereinafter Tausanovitch, $Municipal\ Government).$

05/16/2022

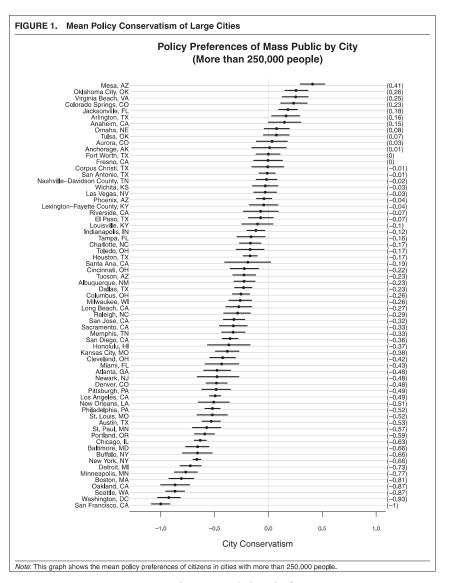


Figure 17: Tausanovitch, Municipal Government at fig. 1.

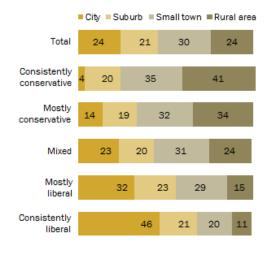
The underlying issue is not one of pure happenstance, but rather is a complex set of variables that includes history and personal

05/16/2022

preference. A study from 2014 asked individuals where they would prefer to live "if they could live anywhere in the U.S." Political Polarization in the American Public: Section 3: Political Polarization and Personal Life, Pew Research Center (June 12, 2014), http://www.peoplepress.org/2014/06/12/section-3-political-polarizationand-personal-life/; see infra Figure 18.

Conservatives Attracted to Small Towns, **Rural Areas: Liberals Prefer Cities**

If you could live anywhere in the U.S., would you prefer



Source: 2014 Political Polarization in the American Public Notes: Ideological consistency based on a scale of 10 political values questions (see Appendix A). Don't know responses not shown.

Figure 18: Id.

PEW RESEARCH CENTER

05/16/2022

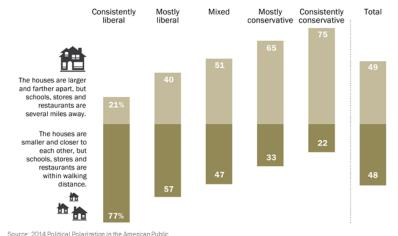
As amicus has shown, this result is not surprising given the current distribution of voters.

Of those individuals who consider themselves "consistently liberal" 66% of them prefer to live in urban or suburban environments. *Id*. Compare that to the 76% of people who consider themselves as consistently conservative who would choose to live in rural areas and small towns. *Id*.

Similarly, those who view themselves as "consistently conservative" prefer more space than those who identify as "consistently liberal." *Id.*; *see infra* Figure 19.

Liberals Want Walkable Communities, Conservatives Prefer More Room

Would you prefer to live in a community where...



Notes: Ideological consistency based on a scale of 10 political values questions (see Appendix A). "Don't know" responses not shown PEW RESEARCH CENTER

Figure 19: *Id*.

Wisconsin, for example, has its primary population centers to the east-southeast of the state. See Malia Jones & Caitlin McKown, How and Where Trump Won Wisconsin in 2016, WisCONTEXT (Nov. 21, 2016, 3:00 PM), https://www.wiscontext.org/how-and-where-trump-

won-wisconsin-2016 (hereinafter Jones, How and Where Trump Won); see infra Figure 20. The majority of Wisconsin is geographically rural. See Id. Only state legislatures are equipped to balance all of the various legal requirements of redistricting along with the needs of the people and their chosen communities.

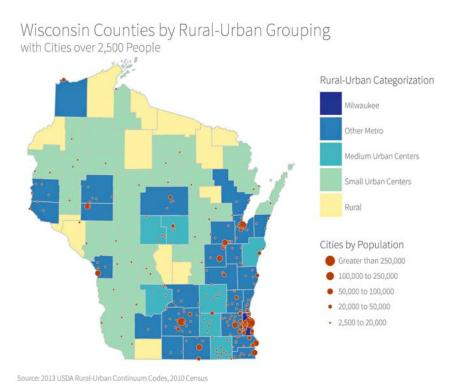


Figure 20: Jones, How and Where Trump Won.

Grouping people into compact districts is not an end in and of itself. Compact districts allow citizens to better engage in the political process. Whitford, 218 F. Supp. 3d at 944 (Griesbach, J., dissenting) (quoting Paul L. McKaskle, Of Wasted

Votes and No Influence: An Essay on Voting Systems in the United States, 35 Hous. L. Rev. 1119, 1144-45 (1998)). "Disregard of compactness... destroys some of the advantages of single-member districts, including a sense of community and an awareness of what areas a district includes.... Disregard of compactness also substantially impairs the ability of candidates to organize on a grass-roots basis." Id; see also id ("[L]iving in a bizarrely-shaped district is part of the injury a voter suffers in an unconstitutional gerrymander."). The EG does not factor into its calculations traditional districting criteria. natural result of the EG's mathematical formula is to create non-compact districts to achieve a lower EG, irrespective of how communities and political subdivisions are actually organized.

Thankfully, no state has as of yet been forced to redistrict in order to comply with the EG. However, one need look no further than Illinois to see what may result in a redistricting informed by the EG. The Illinois redistricting carved up Chicago into pie like slices in order to crack more suburban Republican voters. See Chen, Don't Blame the Maps; see also infra 35-36; infra Figure 21; supra Figure 1. Democrats did this because so much of their voting base is concentrated in Chicago. See supra Figure 2. Researchers have shown that non-partisan simulations result in more Republican seats than the current plan. See Chen, Don't Blame the Maps. However, Democrats show a small EG, likely due to the political geography of the state. See Trende, Expert Report at ¶ 103; see also supra pp. 10-19. It appears likely that, under the EG, densely populated Democratic strongholds in Dane and Milwaukee

48A67362-5797-4699-AB11-E136BF2C53FF: 000501 of 000530

Counties would be similarly carved up to spread Democratic influence to the more Republican outlying areas.



Figure 21: USGS, *The National Map Small Scale: Illinois*, Congressional Districts – 113th Congress, *available* at https://nationalmap.gov/small_scale/printable/congress.html.

By comparison, the Wisconsin districts are easily understandable because they are compact instead of being grotesquely shaped to account for the political geography of Democrats. It is easy to see, if one compares Illinois to Wisconsin, that the lines in Wisconsin are quite straight by comparison. Compare supra Figures 1, 2, & 21, with supra Figures 6-8 & 20. The districts, of course, very by size due to population considerations. However, the Wisconsin map generally keeps people who live in similar communities together. See supra Figures 6-8.

The EG does not "care about" voters - it simply groups voters based on votes cast in district-by-district elections aggregated statewide to satisfy a mathematical formula. "It may be worth pointing out that the Justices' desire for normal-looking districts is not a purely aesthetic conceit, or a "beauty contest." *Whitford*, 218 F. Supp. 3d at 944 (Griesbach, J., dissenting) (citing *Vera*, 517 U.S. at 977 (1996)). This Court should allow legislatures and not mathematical formulas decide how voters are grouped.

D. The "Efficiency Gap" Generally Fails to Recognize Democratic Gerrymanders.

A natural outgrowth of the current political geography of the United States is that the EG fails to regularly identify what are obvious Democratic gerrymanders. As has been previously noted, the EG results in some very strange outcomes due to how it is calculated and the fact that the EG ignores political geography only serves to amplify that fact.

05/16/2022

See supra pp. 4-6, 10-19. The EG has as its baseline for a completely even election at 0% EG, and essentially distributes all votes across any state into competitive districts. Nicholas Stephanopoulos & Eric McGhee, Partisan Gerrymandering and the Efficiency Gap, 82 U. Chi. L. Rev. 831, 853 (2015) (hereinafter Stephanopoulos, Efficiency Gap). If spatial clustering of voters exists, it places into question one of the EG's principal assumptions: should the baseline of the EG in a state with significant vote clustering be 0%?

The expert report of Sean P. Trende in Common Cause v. Rucho illustrates this concern. See Rucho, 2017 U.S. Dist. LEXIS 30242 (denying motion to dismiss political gerrymandering claim). Because of the natural clustering effect Democrats, an argument to minimize a Republican EG "effectively becomes a constitutional requirement for states to make 'make up calls' for inefficient vote distributions, rather than a remedy gerrymandering." Trende, Expert Report at ¶¶ 35-38. This is not simply a hypothetical phenomenon, one need only look at past gerrymanders to see this at work.

For example, the Illinois redistricting of 2011, where Democrats controlled the state legislature and the governor's office, created a map that was designed to eliminate up to six Republican seats. There, Republicans were blocked from participating drawing maps. For example, Republican legislators were prevented from receiving the "shape" files—the census block numbers—and thus Republicans were not able to effectively evaluate the

48A67362-5797-4699-AB11-E136BF2C53FF: 000504 of 000530

EXH: 000048 of 000071

Democrat proposed maps. Comm. for a Fair & Balanced Map v. Ill. State Bd. of Elections, 835 F. Supp. 2d 563, 572 (N.D. Ill. 2011) (three-judge court). The Democratic Congressional Campaign Committee communicated with Illinois Democrat legislators stating that the goal of its redistricting efforts was to maximize Democrat performance. See id. See also Trende, Expert Report at ¶ 102. Accordingly, "by artfully dividing up Chicago into pie-sliced districts extending from Lake Michigan into the suburbs, the Illinois Democrats have done better for themselves than the outcome of our nonpartisan simulations." Chen, Don't Blame the Maps; see supra Figure 1. However, "over the course of the plan's implementation, its efficiency gap has actually been negative, indicating Republican lean." Trende, Expert Report at ¶ 103. Ultimately, the three-judge court upheld the map from a partisan gerrymandering challenge because the plaintiffs failed to present a workable standard to adjudicate a partisan gerrymandering claim. See Comm. for a Fair & Balanced Map, 835 F. Supp. 2d at 567.

Another good example of this phenomenon is in North Carolina, shown in Figure 22. North Carolina's 1992 12th district, and the entire 1992 statewide map, is a rather infamous example of Democratic gerrymandering. See generally Shaw, 509 U.S. at 630. However, in 1994, this map produced \mathbf{EG} that shows a Republican an gerrymander. Trende, Expert Report at ¶ 126. Furthermore, the maps drawn in 1998 and 2000 both produce slight Republican EG's but the State sought to defend these maps in court, "in part on the

05/16/2022

grounds that they were a Democratic gerrymander." Id. at ¶ 129; see generally Shaw, 509 U.S. at 630.

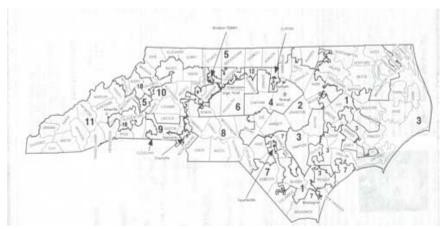


Figure 22: 1991 North Carolina Congressional District Map. Trende, *Expert Report* at ¶ 126.

The EG is a bad metric for attempting to determine partisan gerrymanders on many fronts. However, the most dangerous way the EG fails is at the same time its most insidious. Once again, due to political geography and compliance with traditional districting criteria the EG simultaneously overexaggerates Republican enacted maps, showing them as gerrymanders, and under-exaggerates Democrat enacted maps, showing them as nongerrymanders. A mathematical equation appears biased in its application cannot and should not be adopted by this Court.

E. Appellees' "Efficiency Gap" Is Biased Towards Democrats and Is Likely to Cause Constitutional Conflict with Section Two of The Voting Rights Act.

05/16/2022

Amicus has previously argued that adopting "efficiency gap" as a test for partisan the gerrymandering creates conflicts between districting plans and Section 2 of the Voting Rights Act ("VRA"). See Jurisdictional Brief at 15-25. Amicus has further argued, through a set of hypotheticals proposed by Professor M.V. Hood III, that the VRA and the EG reveal an underlying bias in "efficiency gap" analysis. See id. Specifically, the EG disguises the typical Democratic political gerrymander while falsely labeling Voting Rights Act remedial plans as political gerrymanders. See id; Vieth, 541 U.S. at 308-09 (Kennedy, J., concurring); Colegrove v. Green, 328 U.S. 549, 556 (1946) (exhorting that courts should not enter the "political thicket" redistricting). Therefore, amicus concluded, the "efficiency gap" is a defective and deficient standard for determining an equal protection violation.

Speaking broadly, the Voting Rights Act intersects with the EG by mandating that states create minority-majority or minority crossover districts. This fact further exacerbates the political geography problem already discussed. Chen et al. observed that "[s]ince minority groups protected under the VRA tend to vote overwhelmingly Democratic. districts produced bv gerrymandering will likely be as distinct... as those produced by partisan gerrymandering." Jowei Chen & David Cottrell, Evaluating Partisan Gains from Congressional Gerrymandering: Using Computer Simulations to Estimate the effect of Gerrymandering in the U.S. House, 44 Electoral Stud. 329, 336 (2016). Since the EG does not take into account VRA districts the EG is just as likely to measure an effect

41

mandated by the VRA as it is a partisan gerrymander.

Since the submission of amicus' jurisdictional statement, the Court decided Cooper v. Harris. The recent decision in Cooper v. Harris does nothing to fundamentally change amicus' analysis of how the EG interacts with VRA districts. The Voting Rights Act still requires legislatures to allow for "racial minorities to elect their preferred candidates" as long does predominate not over considerations and, if it does, the state was compelled in order to comply with the VRA. Cooper v. Harris, 137 S. Ct. 1455, 1464 (2017) (quoting Beer v. United States, 425 U.S. 130, 141 (1976)). Section 2 remedial plans still require majority-minority depending on the outcome of the application of the Gingles preconditions. Cooper, 137 S.Ct. at 1470. Furthermore, if approximately 90% of African-American voters continue to vote for Democrats then the Voting Rights Act will continue to significantly impact the political redistricting landscape. See Cooper, 137 S.Ct. at 1488 n.3 (Alito, J. dissenting).

IV. Voters' **Preferences** Are Monolithic and Unchanging, Contrary to the Assumptions of the "Efficiency Gap"

There is also a basic assumption that most academic commentators and even legislatures make when drawing districts. Namely, when they identify voters by party affiliation, the voters will always vote for the political party with which they have been identified. This is a rather large assumption

that appears to be unfounded. "Party affiliation is not set in stone or in a voter's genes..." Whitford, 218 F. Supp. 3d at 936 (Griesbach, J., dissenting) ("The assumption underlying Plaintiffs' entire case is that readily party affiliation is a discernable characteristic in voters and that it matters above all election."): an Vieth, 541 U.S. at 287 ("Political affiliation is not an immutable characteristic, but may shift from one election to the next; and even within a given election, not all voters follow the party line. We dare say (and hope) that the political party which puts forward an utterly incompetent candidate will lose even in its registration stronghold.").

The 2016 presidential election shows how voting preference can drastically change based, not on party identification, but on the appeal of individual candidates. Since November 2016, multiple studies have undertaken to show how many citizens switched party allegiances based on candidate preference in the presidential election. Specifically, these studies have looked at how many people who voted for President Obama in 2012

⁷ It should be noted that the rush to study this phenomenon was largely based on the failures of statistical polling methods that agreed that Hillary Clinton had a 70-99% chance of wining the election. Andrew Mercer, Claudia Deane, & Kyley McGeeney, Why 2016 Election Polls Missed Their Mark, Pew Research Center (Nov. 9, 2016), http://www.pewresearch.org/fact-tank/2016/11/09/why-2016-election-polls-missed-their-mark/.

05/16/2022

switched their vote to candidate Trump in 2016. See Geoffrey Skelley, Just How Many Obama 2012-Trump 2016 Voters Were There?, Rasmussen Reports (June 01, http://www.rasmussenreports.com/public_content/pol itical_commentary/commentary_by_geoffrey_skelley/ just how many obama 2012 trump 2016 voters w <u>ere_there</u> (hereinafter Skelley, Rasmussen).

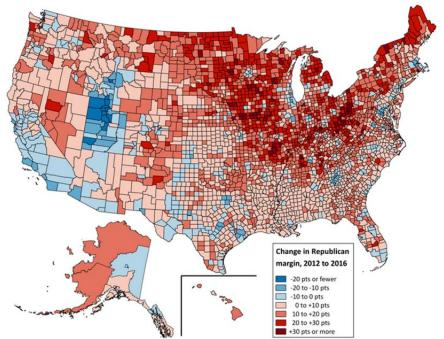


Figure 23: Map Showing Change in Republican Vote Margin by County. Skelley, Rasmussen at Map 1.

Figures 23 and 24 show just how big a swing voter preferences can have at the county level. The Midwestern United States specifically shows a striking change in voter preferences. In fact, a

44

05/16/2022

number of counties significant in Michigan, Pennsylvania, and Wisconsin (states President Obama won in 2012) all increased in Republican margin by at least 10 points in favor of President Trump. Skelley, Rasmussen. For example, Juneau County, Wisconsin voted for President Obama over Mitt Romney 52% to 47%. Mark Fahey & Nicholas Wells, The Places That Flipped and Gave the Country toTrump, CNBC. http://www.cnbc.com/heres-a-map-of-the-us-countiesthat-flipped-to-trump-from-democrats/ (accessed on 7/20/2017) (mouse over specific counties for countyby-county results). However, the same county voted for President Trump 62% to Secretary Clinton's 35%. Id. Twenty-two Wisconsin counties that voted for President Obama in 2012 voted for President Trump in 2016. See generally Jessica Taylor, The Counties that Flipped from Obama to Trump, in 3 Charts, National Public Radio (Nov. 15, 2016, 12:26 PM), http://www.npr.org/2016/11/15/502032052/lots-ofpeople-voted-for-obama-and-trump-heres-where-in-3-charts.

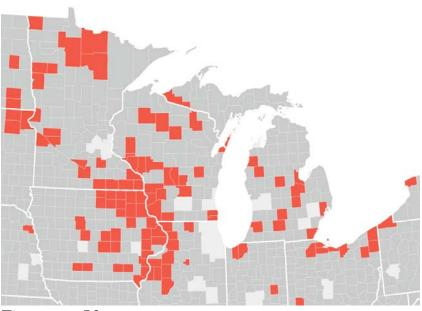


Figure 24: Id.

Additionally, there have been three different studies that looked at the number of President Obama to President Trump vote switchers. Each of the studies mark a significant shift in voter preference based on the candidate.

2012 vs. 2016 ANES		2012 vote			
		Obama	Romney	Other	DK/REF/ No 2012 vote*
2016 vote	Clinton	77%	4%	1%	19%
	Trump	13%	66%	1%	20%
	Other	35%	29%	8%	29%

Table 2: Makeup of Clinton and Trump Voters by 2012 Presidential Vote. Skelley, Rasmussen at Tbl. 1.

05/16/2022

2012 vs. 2016 CCES		2012 vote			
		Obama	Romney	Other	DK/REF/ No 2012 vote*
2016 vote	Clinton	79%	4%	1%	16%
	Trump	11%	70%	2%	17%
	Other	28%	31%	15%	26%

Table 3: Makeup of Clinton and Trump Voters by 2012 Presidential Vote. Skelley, Rasmussen at Tbl. 2.

Vote for Obama?	Yes %
No, neither election	70%
Yes, in 2008	6%
Yes, in 2012	4%
Yes, in both 2008 and 2012	11%
2012 Obama voters	15%

Table 4: Makeup of Clinton and Trump Voters by 2012 Presidential Vote. Skelley, Rasmussen at Tbl. 3.

Tables 1-3 demonstrate the phenomenon represented in Figures 23 and 24 except now at the national level. Based on the three polling studies represented, Trump won between 11% and 13% of President Obama's 2012 voters. See Skelley, Rasmussen. Appellee's expert proposed that an EG of just 7% would be a threshold for proving partisan effect. See Whitford, 218 F. Supp. at 860-61. The authors of the EG argue instead for an EG of 8% as prima facie evidence of unconstitutionality in state

house plans. See Stephanopoulos, Efficiency Gap. However, under either proposal the latest presidential vote seems to lay bare the assertion that any perceived electoral lead or voter block is monolithic and inflexible.

It is not just in nationwide elections where voter preferences show flexibility. Congressional districts are just as susceptible to changing voter preferences based, not on party affiliation, but on the individual candidate. A recent example of voter preferences rather than party affiliation at work is the recent election in the Georgia 6th congressional district.

Secretary Tom Price won the 2016 election for his then-Congressional seat by 23%, the 2014 election by 32%, and the 2012 election by 29%. Ballotpedia, Georgia's 6th Congressional District, https://ballotpedia.org/Georgia%27s 6th Congression al_District (last visited July 21, 2017). In fact, a Republican has been the congressional representative of the Georgia 6th since Newt Gingrich won the seat in 1978. Id. One could assume that Republicans are nearly invincible in the Georgia 6th. However, Karen Handle, a Republican, only defeated the Democratic Party challenger by 3.6%. Id. Appellees and other proponents of the EG would have us believe that the Georgia 6th was an unwinnable partisan gerrymander, when in fact the Republican candidate was able to hold on to victory after a vigorous electoral competition resulting in the most expensive House race in the history of the

EXH: 000058 of 00007

United States.⁸ Even more telling, is that the majority of polling leading up to this election had the Democratic challenger winning by as much as 7%.⁹ Real Clear Politics, *Polls: Georgia 6th District Run-Off Election – Handel vs. Ossoff* (June 20, 2017), https://www.realclearpolitics.com/epolls/2017/house/g a/georgia_6th_district_runoff_election_handel_vs_oss off-6202.html.

Another example of crossover or split ticket voting can be found in New Jersey's 5th congressional district. The New Jersey 5th includes portions of Warren, Sussex, Passaic, and Bergen counties. Ballotpedia, New Jersey's 5th Congressional District, https://ballotpedia.org/New Jersey%27s 5th Congres sional_District (last visited July 26, 2017) (hereinafter Ballotpedia, New Jersey 5^{th} . Republican has held the New Jersey 5th for the entirety of the last two redistricting cycles. Id. President Trump won a majority of votes in this

⁸ See Simone Pathe, It's Election Day in the Most Expensive House Race Ever, Roll Call (June 20, 2017 5:04 AM) http://www.rollcall.com/news/politics/most-expensive-house-race-jon-ossoff-karen-handel. As much as this is an argument that voter preferences matter it is also a reminder that incumbency matters. Any method of calculating partisanship, like the EG, that does not address the issue of incumbency is a poor metric indeed.

⁹ The fact that so many statistical models were wrong about so many elections should give the Court pause before adopting any statistical method to determine the outcome of redistricting cases nationwide.

05/16/2022

congressional district in the 2016 presidential election. David Nir, Daily Kos Elections' Presidential Results by Congressional District for the 2016 and 2012 Elections, Daily Kos, https://www.dailykos.com/stories/2012/11/19/1163009/Daily-Kos-Elections-presidential-results-by-congressional-district-for-the-2012-2008-elections (last visited July, 31 2017) (hereinafter Nir, Daily Kos Elections).

If voters choose candidates by political party and nothing else, then one should be able to safely assume a Republican won this district in 2016. However, a Democrat won the district 51.1% to 46.7% against an incumbent who held the seat since 2003. Ballotpedia, *New Jersey 5th*. Democrats in congress also won a number of districts in which President Trump won the popular vote in those respective districts. Nir, *Daily Kos Elections*. Conversely, Republicans won a number of districts in which Secretary Clinton won the popular vote. 11 *Id*.

¹⁰ The following is a list of all congressional districts held or gained by Democrats but won by President Trump in 2016: Arizona 1st, Illinois 17th, Iowa 2nd, Minnesota 1st, 7th, and 8th, New Hampshire 1st, New Jersey 5th, New York 18th, Nevada 3rd, Pennsylvania 17th, and the Wisconsin 3rd. See Nir, Daily Kos Elections.

¹¹ The following is a list of all congressional districts held or gained by Republicans but won by Secretary Clinton: Arizona 2nd, California 10th, 21st, 25th, 39th, 45th, 48th, and 49th, Colorado 6th, Florida 26th and 27th, Illinois 6th, Kansas 3rd, Minnesota 3rd, New Jersey 7th, New York 24th, Pennsylvania 6th and 7th,

05/16/2022

This illustrates precisely how nearly any district can be won or made competitive by a candidate with the proper mix of effort, policy positions, public appeal, and media attention. Or to put it a different way,

> Imagine a voter who votes for a Democratic assemblyman, a Republican senator and a Republican governor. What are we to make of such a ballot, except to conclude that the isexpressing individual preferences about individual races, rather than some kind of global desire to increase seats for a given party?

Whitford, 218 F.Supp. 3d at 956 (Griesbach, J., dissenting).

A. Wisconsin Voters, Much Like Voters in the Rest of the United States, are not Monolithic.

There have been several high-profile examples of Wisconsin voters opting for candidates based, not on party preference. but on the candidates themselves. Until 2016, the state of Wisconsin has voted for a Democrat in every presidential election since 1984. See Courtney Kueppers, Trump Becomes First Republican Presidential Candidate Since 1984 to Win Wisconsin, Wisconsin Public Radio (Nov. 8, 2016), http://www.wpr.org/trump-becomes-firstrepublican-presidential-candidate-1984-win-

Texas 7th, 23rd and 32nd, Virginia 10th, and the Washington 8th. Id.

51

wisconsin. However, Wisconsin has had a Republican Governor since 2010. Ballotpedia, Governor of Wisconsin,

https://ballotpedia.org/Governor_of_Wisconsin visited July 25, 2017). Typically, Wisconsin voters do not vote for President and Governor in the same year, however, in 2012 Wisconsin voters held a recall election in an attempt to remove Governor Walker. Id.



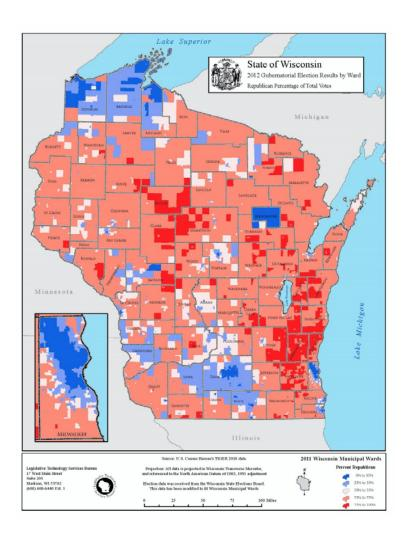


Figure 25: Wis. Legislative Tech. Serv. Bureau, 2012 Republican Gubernatorial Map, availablehttp://legis.wisconsin.gov/ltsb/gis/maps/.

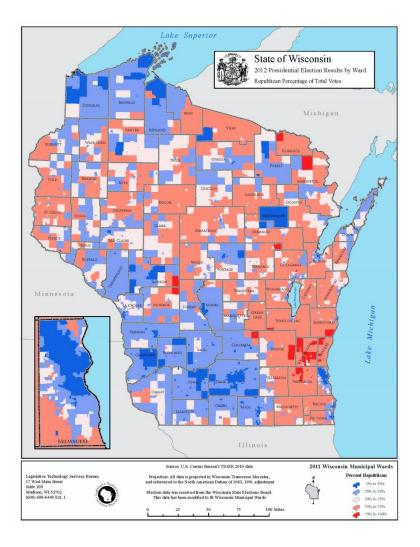


Figure 26: Wis. Legislative Tech. Serv. Bureau, 2012 Republican Presidential Election Map, available at http://legis.wisconsin.gov/ltsb/gis/maps/.

Figures 25 and 26 show just how big the vote difference was between the 2012 presidential election

gubernatorial recall election.¹² Wards and throughout the western half of the state voted for Governor Walker in June and President Obama in November. See supra Figures 25, 26; see also Whitford, 218 F.Supp. 3d at 937 (Griesbach, J., dissenting) (explaining the difference in voter preference between presidential and gubernatorial elections, "[c]andidates for state offices run on different issues than candidates for national offices, which presumably explains the difference in voter turn-out and results...").

This is not a phenomenon limited to elections that are held at different times. In 2014, Wisconsin voters elected a Republican Governor, Attorney General, and Treasurer but also elected a Democrat for Secretary of State. See infra Table 5.

2014 Wisconsin Statewide Candidate Margin of Victory					
	Office	Party	Margin		
Scott Walker	Governor	Republican	5.7%		
Brad Schimel	Attorney General	Republican	6.1%		
Doug La Follette	Secretary of State	Democrat	3.7%		
Matt Adamczyk	Treasurer	Republican	4.1%		

Table 5: Data retrieved from Wis. Elections Comm., 2014 Fall General Election Results, Statewide Summary Election Results for All Offices (2014), availablehttp://elections.wi.gov/electionsatvoting/results/2014/fall-general.

a final example, the Wisconsin 3rd

¹² The recall election and the presidential election were not held at the same time. The recall election took place in June and the presidential election took place five months later in November.

05/16/2022

18A67362-5797-4699-AB11-E136BF2C53FF: 000521 of 000530

EXH: 000065 of 00007

congressional district was won by a Democrat incumbent who ran unopposed. Hope Kirwan, Ron Kind Running Unopposed For Congressional Seat, Wisconsin Public Radio (Nov. 3, 2016, 9:40 AM) https://www.wpr.org/ron-kind-running-unopposedcongressional-seat (Republican District Chair for the 3rd District Brian Westrate stated that conservation of resources was more important than "a placeholder campaign" in the Wisconsin 3rd.). President Trump won the vote in the same district. Nir, Daily Kos Presidential Elections. No one knows what would have happened had the Republican Party put a challenger in that district. However, it does illustrate the point that more goes into congressional elections than placing a person with the "correct" party affiliation on the ballot.

Furthermore, this Court has presciently stated that "[t]he existence or degree of asymmetry may in large part depend on conjecture about where possible vote-switchers will reside." League of United Latin Am. Citizens v. Perry (LULAC), 548 U.S. 399, 420 (plurality opinion). Any method for determining partisan gerrymandering thus far presented assumes no, or very little, vote switching. The fact that the EG looks backwards at previous elections does little to abate the fact that in politics, past success does not automatically result in future success. One need look no further than the 2016 presidential election to see this at work.

56

V. Appellees Reliance on New, Yet Unpublished, Research Is Misguided Because It Mischaracterizes Amicus' Arguments and Ignores the Methodological Problems of the Research Itself.

Appellees note in their Motion to Affirm that a recent paper "disprove[s] any assertion Wisconsin voters' spatial patterns are responsible for Act 43's skew."¹³ Appellees' Mot. to Affirm at 15, Whitford v. Gill, (2017) (No. 16-1161). This paper, which does not appear to have been publicly available at the time of the trial in this matter, simply affirms what Amicus has previously argued which is that the political geography of Wisconsin has a noticeable effect on any attempt at even a districting.¹⁴ "neutral" For example, using simulation of 200 "non-partisan" computer districting plans and then calculating those plans' EG resulted in the vast majority of simulated plans

¹³ It is important to note here that this paper was not published at the time Appellee's relied on it in their brief. Furthermore, at the time of this brief the paper cited has *still* not been published.

Whenever the idea of "neutral" redistricting standards are introduced it is important to note the words of this Court that, "[i]t may be suggested that those who redistrict and reapportion should work with census, not political, data... [b]ut this politically mindless approach may produce... the most grossly gerrymandered results." *Bandemer*, 478 U.S. at 129 (White, J., plurality opinion) (quoting *Gaffney v Cummings*, 412 U.S. 735, 753 (1973)).

05/16/2022

18A67362-5797-4699-AB11-E136BF2C53FF: 000523 of 000530

57

having a noticeable Republican electoral advantage. See Jowei Chen, The Impact of Political Geography onWisconsin Redistricting: An Analysis Wisconsin's Act 43 Assembly Districting Plan. Election L. J.: Rules, Pol., Pol'y (June 2017) (not yet published) (hereinafter Chen. Wisconsin Redistricting). 15 The author attempts to show that Act 43 is an outlier compared to the computer simulations that were run based on the EG metric. See Chen, Wisconsin Redistricting at Figures 1-7.

There are several problems with Appellee's reliance on this paper. First, the paper never addressed incumbency, which is a key traditional neutral redistricting criterion. Vera, 517 U.S. at 964 ("[W]e have recognized incumbency protection, at least in the limited form of, 'avoiding contests between incumbents,' as a legitimate state goal.") (quoting Karcher v. Daggett, 462 U.S. 725, 740 (1983). The papers' lack of addressing incumbency related concerns is even more perplexing since incumbency protection was specifically at issue in the court below. See Whitford, 218 F. Supp. 3d at 849 n.34 (Senate Majority Leader staff member, Tad Ottman testified, "where incumbents lived 'matter[s] because in the end this was a map that we were going to ask the Legislature to vote for and we knew that was one of the considerations that was going to be very important' [to them].").

In fact, there are several notable examples of so-called "bipartisan gerrymanders" where mixed

¹⁵ Not yet published article available at http://wwwpersonal.umich.edu/%7Ejowei/.

05/16/2022

legislatures who could not pass their own plan, instead brokered a deal where each party's incumbents retained their seats. Michael Kang, *The Bright Side of Partisan Gerrymandering*, 14 Cornell J.L. & Pub. Pol'y 443, 464 (2005). *See Gaffney v. Cummings*, 412 U.S. 735 (1973).

Second, the author uses Mitt Romney's share of the November 2012 two party presidential vote, which is both out of date and not reflective of the vote in assembly or congressional voting districts. See Chen, Wisconsin Redistricting at 11. It is likely that data from the latest Presidential election would greatly impact Chen's results. 16 President Trump was the first Republican to win Wisconsin since Ronald Reagan did in 1984. See Courtney Kueppers, Trump Becomes First Republican Presidential Candidate Since 1984 to Win Wisconsin, Wisconsin Public Radio (Nov. 8. 2016). http://www.wpr.org/trump-becomes-first-republicanpresidential-candidate-1984-win-wisconsin.¹⁷ Conversely, Secretary Clinton received the lowest

¹⁶ Keep in mind that this was not a paper published before the election, the date listed on the as yet unpublished piece is June 2017, there was plenty of time to incorporate new data into the model.

¹⁷ The statistical polling models also predicted President Trump would lose by between 3 and 16 Real percentage points. Clear Politics, Polls. Wisconsin: Trump Clinton, vs. https://www.realclearpolitics.com/epolls/2016/preside nt/wi/wisconsin trump vs clinton-5659.html#polls (last visited July 17, 2017). In fact, no published poll showed President Trump winning Wisconsin. Id.

percentage of any Democratic candidate in Wisconsin since President Clinton did, in a three-way race that had Ross Perot getting over 20% of the vote. US Election Atlas, 1992 Presidential Election Results - Wisconsin, http://uselectionatlas.org/RESULTS/state.php?year=1992&fips=55&f=0&off=0&elect=0&minper=0 (last visited July 14, 2017). This seemingly large switch in partisan voters will drastically effect any EG calculation.

Finally, amicus has never contended, and do not contend here, that political geography is the *only reason* for the make up of Wisconsin's current redistricting plan. *See Whitford*, 218 F. Supp. 3d at 963 (Griesbach, J., dissenting) ("Even if geography does not explain the *entire* gap, and even if it plays only a 'modest' role... it would seriously undermine the notion that the Republicans in this case engaged in a partisan gerrymander of historic proportions.") (emphasis in the original).

Amicus has instead argued the following: 1) the political geography of Wisconsin has an effect on redistricting, 2) the EG ignores political geography, 3) because the EG ignores the realities of political geography it overstates the partisanship of Act 43, and 4) the EG fails to account for the reality of incumbent officials who are generally well known in their districts seeking re-election.

Additionally, as this Court has said, "we are wary of adopting a constitutional standard that invalidates a map based on unfair results that would occur in a hypothetical state of affairs." *LULAC*, 548

60

U.S. at 420 (discussing the reliability of choosing a model that does not take into account possible vote switchers). Can there be anything more hypothetical than running 200 computer simulations based on years old non-district specific voting data and then applying a metric based on proportional voting, the EG, to tell a state legislature that they should have, and were constitutionally required, to do better?

CONCLUSION

In conclusion, despite Justice Kennedy's hope in Vieth that technology may be a way forward in determining partisan gerrymanders, the EG, as a metric of determining those gerrymanders, is hopelessly flawed. See Vieth, 541 U.S. at 313 (Kennedy, J., concurring) ("[T]echnologies may produce new methods of analysis that make more evident the precise nature of the burdens gerrymanders impose on the representation rights of voters and parties.").

Amicus urges the Court. for the aforementioned reasons, to reject the efficiency gap as a metric in gerrymandering cases and reverse the district court's ruling.

Respectfully submitted,

Jason Torchinsky Counsel of Record J. Michael Bayes Shawn Toomey Sheehy Phillip M. Gordon Holtzman Vogel Josefiak Torchinsky PLLC

45 North Hill Drive Suite 100 Warrenton, VA 20186 (540) 341-8808 (540) 341-8809 Jtorchinsky@hvjt.law

05/16/2022

P. Christopher Winkelman National Republican Congressional Committee 320 First Street, SE Washington, DC 20003 202-479-7000 202-484-2543

August 4, 2017.

2005 WL 1125070

Only the Westlaw citation is currently available.

Unpublished opinion. See KY ST RCP Rule 76.28(4) before citing.

Court of Appeals of Kentucky.

J. Scott WANTLAND and Other Appellants as Named in the Notice of Appeal, Appellants

KENTUCKY STATE BOARD OF **ELECTIONS** and Trey Grayson as Successor of John Y. Brown III, Kentucky Secretary of State, Appellees.

> No. 2004-CA-000508-MR. May 13, 2005.

Discretionary Review Denied by Supreme Court May 10, 2006.

Appeal from Franklin Circuit Court, Action No. 02-CI-00569; Roger L. Crittenden, Judge.

Attorneys and Law Firms

Joseph J. Wantland, Wantland Law Office, Shepherdsville, KY, for appellants.

Frank F. Chuppe, Michelle D. Wyrick, Christopher W. Brooker, Wyatt Tarrant & Combs, Louisville, KY, for appellee Kentucky State Board of Elections.

Before COMBS, Chief Judge; DYCHE and KNOPF, Judges.

OPINION

KNOPF, Judge.

*1 The General Assembly's 2002 reapportionment of the House of Representatives assigned segments of Bullitt County to four different legislative districts. District 18 comprises all of Hancock and Breckinridge Counties and portions of Daviess, Hardin, and Bullitt Counties. District 27 comprises Meade County and portions of Hardin and

Bullitt Counties. District 49 is contained entirely within Bullitt County. And District 50 comprises Nelson County and portions of Bullitt and Spencer Counties. In March 2002, eligible Bullitt County voters from each of these districts brought suit in the Bullitt Circuit Court seeking a declaration that the multiple divisions of Bullitt County violated the county-integrity provision of § 33 of the Kentucky Constitution and that District 18 violated § 33 's district-contiguity requirement.² The plaintiffs also sought that the Secretary of State and the Board of Elections be enjoined from implementing the allegedly unlawful apportionment. After transfer to Franklin Circuit Court.³ the plaintiffs moved for summary judgment. By order entered February 27, 2004, the trial court denied the plaintiffs' motion and instead entered summary judgment for the defendants. The court ruled that the apportioning of Bullitt County among four house districts did not violate § 33 of the constitution and that the various segments of District 18 are contiguous. It is from that ruling that the Bullitt County plaintiffs have appealed. We affirm.

A fundamental principle of democracy is that each person's vote is to have the same weight. To give substance to this principle, both the federal and the Kentucky Constitutions require that state legislative districts contain substantially equal populations. 4 Section 33 of the Kentucky Constitution also envisions legislative districts comprising, for the most part, undivided counties. Our Supreme Court has held that "when the goals of population equality and county integrity inevitably collide, the requirement of approximate equality of population must control." Accordingly, the Court has adopted

plus-or-minus 5% as the maximum population variation allowable in creating House and Senate districts.... [T]he next priority of a reapportionment plan is the preservation of county integrity, which is accomplished by dividing the fewest possible number of counties.⁶

Applying these standards in Jensen v. Kentucky State Board of Elections, our Supreme Court upheld the 1996 House reapportionment notwithstanding the fact that several counties whose populations exceeded that of the ideal district had been subjected to multiple divisions such that no district lay entirely within the county. Such divisions, the Court said, were unavoidable. "No one now suggests that any redistricting plan could be drafted without some such multiple divisions."8

EXH: 000002 of 000003

48A67362-5797-4699-AB11-E136BF2C53FF: 000529 of 000530

The appellants do not allege that the 2002 reapportionment violates the equality requirement or divides more counties than necessary to achieve that goal. Nor do they complain about district 49, which lies entirely within Bullitt County. They argue rather, as did the appellants in Jensen, that by attaching relatively small segments of their county to districts (18, 27, and 50) dominated by other counties, the 2002 reapportionment dilutes the votes of the Bullitt countians by separating them from their community of interest and by making it unlikely that they will be able to elect representatives of their choice. District 18, they contend, is particularly egregious. Beginning in the west, that district comprises eastern Daviess County, all of Hancock and Breckinridge Counties, and then continues to the east through a narrow strip of Hardin and southern Bullitt Counties. This ungainly conglomeration of counties and pieces of counties, the appellants insist, tends unfairly to favor the voters of Breckinridge County and makes a mockery of the constitution's goal of county integrity.

22-CI-00047

*2 Addressing the same concerns in Jensen, however, our Supreme Court held that

the mere fact that a particular apportionment scheme makes it more difficult for a particular group in a particular district to elect the representatives of its choice does not render that scheme constitutionally infirm. Unconstitutional discrimination in reapportionment occurs only when the electoral system is arranged in a manner that will consistently degrade a voter's or group of voters' influence on the political process as a whole.⁹

As noted above, moreover, Jensen recognizes that achieving the goal of population equality will sometimes necessitate substantial deviations from the goal of county integrity. The constitution requires only that the General Assembly divide as few counties as possible. Within that constraint, which counties to divide and how to arrange the resulting pieces are matters of legislative discretion. The appellants do not allege that the General Assembly overstepped that constraint. Otherwise, as the trial court observed, District 18 arguably "is a snaking, poorly shaped, and regrettable House District that may have been better fashioned." Nevertheless, the Court's "only role in this process is to ascertain whether a particular redistricting plan passes constitutional muster, not whether a better plan could be crafted."¹¹

But district 18 violates the constitutional requirement of county integrity in another way, the appellants contend. Section 33 provides in part that "the counties forming a district shall be contiguous." The appellants argue that under this provision, if a district includes parts of counties then those parts must be contiguous with the rest of the district. District 18, which runs through Fort Knox, violates this requirement, the appellants insist, because the federal enclave divides it into non-contiguous eastern and western portions.

The appellants' argument depends upon the old notion that a federal enclave constitutes a state within a state, separate for all purposes from local government. And it is true that Kentucky has ceded jurisdiction over the "land and premises" of Fort Knox to the federal government. 12 The United States Supreme Court, however, has long since discarded this notion of a federal state within a state. 13 Federal enclaves, even those as completely ceded as Fort Knox, do not cease to be geographical parts of the states and counties that contain them. 14 The appellants do not contend that the constitutional "contiguity" requirement refers to anything other than physical or geographical contiguity. District 18 is geographically contiguous, notwithstanding the fact that Fort Knox is jurisdictionally distinct and may preclude intradistrict travel from one end of the district to the other. 15 Because the segments of district 18 are contiguous, we need not address whether Section 33 of our constitution requires them (or only the counties that contain them) to be so.

*3 In sum, in Jensen our Supreme Court upheld a reapportionment scheme that subjected several counties to multiple divisions such as Bullitt County has been subjected to by the 2002 House reapportionment. The Court recognized that the overriding goal of population equality across districts requires such divisions and that the resulting districts may in some cases deviate substantially from the ideal of county integrity. We agree with the trial court that the appellants have failed to distinguish the results of the 2002 reapportionment of which they complain from the results approved in Jensen. The appellants have not offered to show that the apportionment fails to achieve substantial equality of district population, that it divides more counties than necessary, or that it tends to discriminate against them in a constitutionally meaningful way. Accordingly, we affirm the February 27, 2004, summary judgment of the Franklin Circuit Court.

ALL CONCUR.

2005 WL 1125070

All Citations

Not Reported in S.W.3d, 2005 WL 1125070

Footnotes

- 1 KRS 5.200-KRS 5.300.
- 2 Section 33 provides that "[t]he first General Assembly after the adoption of this Constitution shall divide the State into thirty-eight Senatorial Districts, and one hundred Representative Districts, as nearly equal in population as may be without dividing any county, except where a county may include more than one district, which districts shall constitute the Senatorial and Representative Districts for ten years. Not more than two counties shall be joined together to form a Representative District: Provided, In doing so the principle requiring every district to be as nearly equal in population as may be shall not be violated. At the expiration of that time, the General Assembly shall then, and every ten years thereafter, redistrict the State according to this rule, and for the purposes expressed in this section. If, in making said districts, inequality of populations should be unavoidable, any advantage resulting therefrom shall be given to districts having the largest territory. No part of a county shall be added to another county to make a district, and the counties forming a district shall be contiguous."
- 3 See KRS 5.005.
- 4 Voinovich v. Quilter, 507 U.S. 146, 113 S.Ct. 1149, 122 L.Ed.2d 500 (1993); Fischer v. State Board of Elections, 879 S.W.2d 475 (Ky.1994).
- 5 Jensen v. Kentucky State Board of Elections, 959 S.W.2d 771, 774 (Ky.1997).
- 6 Id. at 774–775 (citing Fischer v. State Board of Elections, supra).
- 7 supra.
- 8 Id. at 776.
- 9 Id. at 776.
- 10 Wantland, et al. v. Kentucky State Board of Elections, et al., No. 02-CI-00569, slip opinion at 9 (Jefferson Circuit Court February 27, 2004).
- 11 Id. at 776.
- 12 KRS 3.030; Lathey v. Lathey, 305 S.W.2d 929 (Ky.1957).
- 13 Howard v. Commissioners of Sinking Fund of City of Louisville, 344 U.S. 624, 73 S.Ct. 465, 97 L.Ed. 617 (1953).
- 14 Evans v. Cornman, 398 U.S. 419, 90 S.Ct. 1752, 26 L.Ed.2d 370 (1970).
- 15 In re Constitutionality of House Joint Resolution 25E, 863 So.2d 1176 (Fla., 2003).

End of Document

© 2022 Thomson Reuters. No claim to original U.S. Government Works.

48A67362-5797-4699-AB11-E136BF2C53FF: 000530 of 000530